

Eyewitness CITY







Ancient Mayan ball player

Eyewitness CITY



Italian mayor's sash

Written by PHILIP STEELE







LONDON, NEW YORK, MELBOURNE, MUNICH, AND DELHI

Consultant Max Steuer

DK DELHI

Project editor Ankush Saikia
Project designer Govind Mittal
Editor Pieu Biswas
Designer Prashant Kumar

DTP designers Tarun Sharma, Jagtar Singh
Editorial manager Suchismita Banerjee
Design manager Romi Chakraborty
Production manager Pankaj Sharma
Head of publishing Aparna Sharma

DK LONDON

Senior editor Rob Houston
Editor Jessamy Wood
Managing editor Julie Ferris
Managing art editor Owen Peyton Jones
Associate publisher Andrew Macintyre
Picture researcher Ria Jones
Production editor Marc Staples
Production controller Charlotte Oliver
Jacket designer Smiljka Surla
US editor Margaret Parrish



11 12 13 14 15 10 9 8 7 6 5 4 3 2 1 175393—03/11

All rights reserved under International and Pan-American Copyright Conventions. No part of this publication may be reproduced, stored in a retrieval system, or transmitted in any form or by any means, electronic, mechanical, photocopying, recording, or otherwise, without the prior written permission of the copyright owner. Published in Great Britain by Dorling Kindersley Limited.

A catalog record for this book is available from the Library of Congress. ISBN: 978-0-7566-7207-2 (Hardcover) 978-0-7566-7208-9 (Library binding)

Color reproduction by MDP, UK Printed and bound by Toppan Printing Co. (Shenzhen) Ltd., China

www.dk.com





Colored diamonds, Johannesburg, South Africa

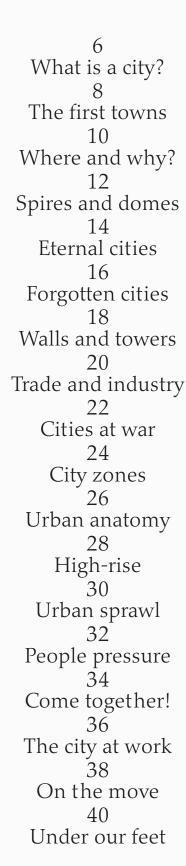






Tiwanaku flask

Contents





Jeepney, Manila, Philippines

Supplying the city Running the city Landmarks and symbols 48 Open spaces 50 Metropolitan arts 52 Sporting life 54 Festival! 56 The city never sleeps Battling the elements In the danger zone Cities of the future 64 Top 10 cities Sights and monuments 68 Cities by numbers 70 Glossary Index





CENTERS OF GOVERNMENT


Switzerland's National Council meets in the parliament buildings of the federal capital, the beautiful old city of Bern. Cities have often served as regional or national centers of power. They may be the headquarters of royal courts, assemblies, and governments, as well as centers of law and order.

Many city workers may be employed as administrators (civil servants).




VIVID SYDNEY

Projected lights and artworks on its roof turn the Sydney Opera House into an electric canvas. This Australian city's Festival of Light, Music, and Ideas is promoted as "Vivid Sydney." For nearly a month, performances, exhibitions, and debates highlight the city's position as a creative hub in the Asia–Pacific region. More than 200,000 people attended the festival in 2009. Cities have always been centers of cultural activity, where branches of the arts such as drama, opera, sculpture, and architecture all had their origins. Arts festivals make cities exciting places to live in and attract many visitors.



CITIES GO TO WORK

The year is 1867 and in France a massive steam hammer is being used to forge iron. The heavy industries that encouraged urbanization in the 19th century literally shaped the new cities. Iron was used to build railroads and stations, bridges, towers, and viaducts. The cities of this age were crowded, noisy, and sooty. Work was hard and poorly paid, but as ever, it was the chief reason for a city's existence.



CITY AND COUNTRY

About 2,600 years ago, a Greek writer of fables called Aesop was already pointing out the differences between urban and rural ways of life. In his tale of a country mouse who visits the town, Aesop portrayed rural life as poor and simple, but honest. This was in contrast to city life, which was wealthy and comfortable, but full of danger, deception, and worries. This story has been retold by many children's writers, including Beatrix Potter in 1917.





FARMERS FEED CITIES

Farming in China began around 6000 BCE. As in other parts of the world, the controlled supply of food that resulted from the invention of agriculture meant villages and towns could be settled. These lush green terraced fields in Guangxi Province in southern China supply agricultural produce to nearby modern-day cities.


The first towns

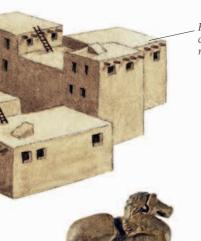
Early Humans roamed from one place to another. They survived by hunting wild animals and gathering plants. It was about 12,000 years ago, in western Asia, that people learned to grow crops and herd animals. This change meant that humans could control their own food supplies, allowing permanent settled communities. Over time, some small farming villages grew into towns that served as local trading centers. Complex social structures, legal systems, religions, and written scripts developed in the towns. From 4000 BCE, some urban areas had grown to such an extent that they dwarfed nearby towns. These were the first cities.

LIVING TOGETHER

Archeological excavations at Çatalhöyük in southern Turkey offer an amazing glimpse of urban life nearly 10,000 years ago. Simple plastered mud-brick houses were clustered together with no streets between them. The 10,000 residents accessed their houses via wooden ladders on the roofs. They lived by hunting, farming, and trading. They also made pottery, jewelry, and textiles. Their religious shrines were decorated with bulls' horns.







Sheep figure carved from bone

OLDEST WALLED CITY

This little animal figure, made of bone, was found by archeologists at Hamoukar in Syria. This site dates back to around 4000 BCE, making it perhaps the oldest walled city ever discovered. It housed about 25,000 people. Cooking pots, bread ovens, wells, and seals for making marks on clay tablets have been discovered at Hamoukar. The city was destroyed by warfare around 3500 BCE.

Flat roof built of oak timbers, reeds, and mud

> Members of the royal family

Mayan king

Nobles, priests, and warriors

Merchants, craftsmen



As towns and cities grew, society became more complex. This pyramid shows the social structure in a typical Mayan city, such as Bonampak (in what is now Guatemala) in about 790 CE.

At the top was a king, followed by nobles and priests. The production of pottery, metalwork, and tools gave work to other social groups, such as craftsmen. At the lowest level were the farmers, laborers, and slaves who helped to feed, build, and

maintain the cities.





Farmers, laborers, and slaves



for making pottery, textiles, jewelry, and weapons. These could be traded far and wide. Trading links helped cities become wealthy and build powerful empires. Between 600 and 800 CE, the cities of Tiwanaku and Wari in the Andes mountains of South America traded in textiles and fine pottery. Merchants from Tiwanaku

used llamas to carry goods

to other towns and regions.

From early times, cities became centers

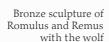




CITY BUSINESS

To run a city, people needed ways of writing and counting. This clay tablet is marked with little wedge-shaped symbols called cuneiform script. The tablet dates back to 2031 BCE and lists the labor and wages required to plow fields in the city of Umma, the ruins of which are located in present-day Iraq. Scripts like this allowed people to send messages, write down laws, and keep records of taxes paid. Thousands of such written tablets could be stored in palace archives.

Clay tablet from the ancient Sumerian city of Umma





The great city of Rome grew from a group of villages in the Tiber Valley in Italy. The people of Rome had several stories about the origin of their city. According to one, Rome was founded in 753 BCE by Romulus, the son of Mars, who was the Roman god of war. Romulus and his twin brother Remus were abandoned as babies, but a wolf raised them on the site of the future city. This tale was still famous in the city some 2,000 years later, when a bronze sculpture of the wolf and the twins was cast.




THE RIVER AS LIFELINE

Cities are built near rivers as these provide water for drinking, and for irrigating crops. Rivers are also used to transport people and goods. The Arno River flows through Florence, Italy, in the fertile Arno Valley. Florence was renowned for its textiles, especially wool, and the river provided a trading route. Over the ages, these advantages helped the city develop as a center of business, science, and art. However, the river sometimes causes problems by flooding the city.

Where and why?

For cities to develop and prosper, they need to be sited where people have access to fresh water, food, and building materials. Ideal locations range from hilltops that are easily defended, to valleys offering protection from the weather. Cities are often built where there are natural resources such as fuel or diamonds that can be mined and traded. Many cities were founded at places where roads and trading routes intersected, or along rivers or the coast from where goods could be transported. These cities developed over time and grew into hubs of industry and trade. A capital city is officially the chief city of a nation, state, or region. It is usually the center of government, though it may not be the biggest or busiest city.





EASY TRANSIT

The German city of Bremen, on the Weser River, was a great center of trade in the Middle Ages. In the 1800s, the river began to silt up, so large ships could no longer reach the city. A new deep-water port called Bremerhaven was built 37 miles (60 km) downstream, where the river enters the North Sea, and a town quickly grew up around it. By the 1850s, there was so much trade passing through and so many people boarding ships from here to emigrate to North America, that Bremerhaven had become a thriving city. Today, Bremerhaven's main industry is still the port, which handles thousands of container ships every year.



DIAMOND RUSH

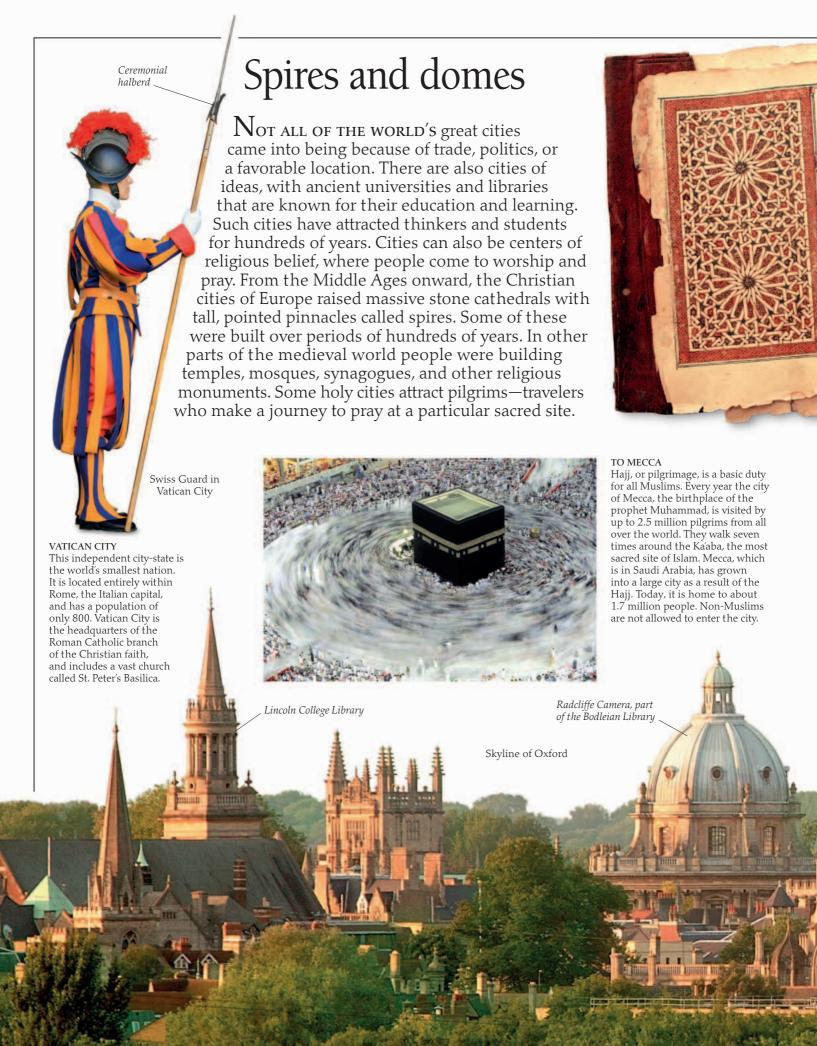
The discovery of valuable mineral resources such as diamonds or gold can lead to the sudden growth of new cities, often in remote regions. Prospectors, miners, and suppliers come to seek their fortune, opening up opportunities for other people. The city of Kimberley in South Africa grew up around diamond mines in the 1860s and 1870s.

BUILT FROM SCRATCH

Sometimes it is easier to build a new city than to develop an existing one. Shenzhen was a fishing village in the delta region of the Pearl River, in southern China. In 1979, the government chose this area just north of Hong Kong for an experiment to attract international investment, creating a special economic zone with a brand-new city at its heart. Tower cranes rapidly created forests of skyscrapers. Today, Shenzhen is a booming center of business, finance, and industry, with a busy port that has easy access to the South China Sea. More than 8 million people have come from all over China to settle in or around the city in search of work.









A Sikh bathes in the sacred pool in front of the magnificent Harmandir Sahib, or Golden

Temple, at Amritsar. Founded in the Punjab region of India in 1574, Amritsar is a holy city for all followers of the Sikh

religion. The city gets its name from the pool, known as the Amrit Sarovar. Sikhs make up about three-quarters of the city's 1.5 million citizens. The community kitchen at the Golden Temple provides free food to up to 10,000 pilgrims every day.

CITY OF THE SIKHS

Manuscript from Timbuktu

Religious beliefs often traveled along trading routes, carried by merchants from one city to another. Where religious faith took root, learning often followed. The city of Timbuktu, in Mali, Africa, was founded in the Middle Ages. Its merchants traded across the Sahara desert, carrying salt, gold, ivory, slaves—and the Islamic faith. The mud-brick-built city soon had mosques, a university, and many libraries. The Ahmed Baba Institute in the city preserves a collection of some 30,000 manuscripts.

DREAMING SPIRES

The city of Oxford, England, has been one of the world's great centers of study and research for more than 900 years. The University of Oxford is today made up of 38 colleges. Over the centuries, museums, theaters, libraries, and churches were built here because of the university. The poet Matthew Arnold called Oxford the "city of dreaming spires," a romantic description of its architecture. Oxford also has separate commercial and industrial districts.


Christchurch College

PRAYING IN JERUSALEM

The ancient city of Jerusalem is considered holy by three faiths-Judaism, Christianity, and Islam. Many Jews visit the

city to pray at the Western Wall (left), part of the temple built by Herod the Great in about 19 BCE and destroyed by the Romans in 70 ce. Muslims pray here, too, at the al-Aqsa mosque.

The gleaming Dome of the Rock (background) is a shrine completed in 692 CE and is the world's oldest surviving Islamic building. For Christians, one of the



MACRIPPALFCOSTERTIVMFECH

FOREVER ROME

Rome was the powerful capital of the Roman Empire, a civilization that stretched across much of Europe for hundreds of years. The empire eventually collapsed, but as Christianity spread, Rome became the center of the Roman Catholic Church. Rome's best-preserved old building, the Pantheon, was originally built as a temple to ancient pagan gods and, like Rome, has changed hands many times. The Roman

emperor Hadrian rebuilt it in 125 ce after a fire, and Pope Boniface VIII turned it into a Christian church in 609 ce.

Eternal cities

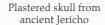
While some cities fall into decline and are abandoned, the world's longest-lasting cities have been inhabited successfully for thousands of years. Rome, the capital of Italy, is often called the "eternal city." Ancient Romans believed that the city would last forever, and Rome is still thriving today, with a population of nearly 3 million. Cities like Rome survive by changing and developing over time. New rulers invade and conquer, bringing new religions and customs. As the centuries pass, cities that grew up along trade routes adapt to the new people and goods that travel through. Many enduring cities are centers of faith and the visiting pilgrims

ensure the cities' continued survival.



FACE OF THE PAST

Jericho, a city in Palestine in the Middle East, has been invaded and conquered throughout its history by many different rulers, including Assyrians, Jews, Persians, Greeks, and Arabs. Jericho is one of the world's earliest settlements that is still inhabited today—people first lived at this site in the valley of the Jordan River more than 11,000 years ago. This skull, plastered and painted to resemble the person when alive, dates back to before 7000 BCE.






Tea seller in Damascus



Xi'an became a political center of China in the 11th century BCE. It served as capital city for much of the next 2,000 years, becoming one of the largest cities in the world before being devastated by bloody rebellions in the 900s ce. This bell tower, a grand traditional watchtower, was built in 1384 CE when Xi'an was an important military town. It towers over the busy streets with its huge iron bell that strikes off the hours. Xi'an is now a modern industrial center, but has preserved much of its glorious past. Nearby is the tomb of the first Chinese emperor, Qin Shi Huangdi, dating back to 210 BCE.




According to Hindu mythology, Lord Shiva founded the city of Varanasi more than 5,000 years ago. Built on the banks of the Ganges River, a river of great religious importance, Varanasi attracts millions of Hindu pilgrims every year. They come to this holy city to bathe in the sacred waters or worship in the local temples. People also come to study at its universities or to buy the colorful silks for which the city is famous.

FROM ANOTHER AGE

More than 4,500 years ago, these massive stone pyramids were raised near Memphis, the capital of ancient Egypt. They were royal tombs, built by thousands of laborers. The pyramids survived, but Memphis itself eventually fell into ruin. It was replaced by a new capital, Cairo, just to the north. Today, Cairo is the largest city in Africa, with about 17 million inhabitants. The pyramids still stand on the outskirts of the city, at Giza.





Forgotten cities

Some cities seem to have existed forever, while others have disappeared off the map. Once powerful and famous, they may fall into ruin and be forgotten by all, except a few local people. The location of some cities may be lost altogether, as buildings are buried under sand or overgrown by jungle. Cities may be completely destroyed by earthquakes or volcanoes, by warfare, or by fire. Others may have to be abandoned due to changes in climate that cause droughts or floods. A river may alter its course, or a port may get silted up and become unusable. The search for lost cities presents an exciting challenge for explorers, archeologists, and historians.

THE ROSE-RED CITY

The ancient city of Petra, now in Jordan, was carved out of cliffs of red sandstone. From 312 BCE, it was the capital of the Nabataean kingdom and was later ruled by the Romans. Petra relied on the spice trade across the Arabian desert, but that declined when more goods were transported by sea. Shaken by a series of earthquakes, much of the city was ruined and buried under sand. The world came to know about Petra when Johann Ludwig Burckhardt, a Swiss explorer, rediscovered it in 1812.



BURIED ALIVE
In 79 CE, a volcano called Vesuvius
(see page 60) erupted in Italy, burying the
city of Pompeii under ash. Thousands of
people choked to death. Only in the 1700s
did treasure hunters and archeologists
start to excavate the site. They discovered
hollow spaces formed in the compressed
ash after the decay of people's bodies. More
than a century later, people found that by
filling these hollows with plaster they could
recreate the shapes of those who had died.

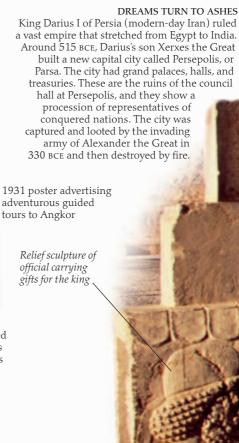


ROOTED IN HISTORY

In 1860, French naturalist Henri Mouhot visited Angkor in Cambodia. He was fascinated by its great stone buildings hidden beneath creepers and roots. Angkor dates back to the Khmer Empire of the 1100s. It had been at the center of an urban area of more than 155 sq miles (400 sq km), which included several smaller towns and countless temples. Angkor Wat (the "city temple") is one of the most impressive religious sites in the world.

WALLS OF STONES

The nation of Zimbabwe takes its name from a ruined African city called Great Zimbabwe. This royal city covered almost 3 sq miles (7.5 sq km), and was surrounded by granite walls up to 36 ft (11 m) high. It was occupied for almost 300 years from 1270. Its people traded in cattle, ivory, and gold. This modern coin shows one of the eight stone-carved birds discovered at the site.






FUTURE NIGHTMARE

Could changes to Earth's climate reduce today's great cities to ruins? This scene from the 2004 science fiction film The Day after Tomorrow imagines New York City in the grip of a new ice age. The film also shows Los Angeles being destroyed by tornadoes, Tokyo devastated by hailstorms, and New Delhi buried under snow. The idea is exaggerated, but it is interesting to think what our own cities would look like to archeologists in the future.



AFTER THE BLAST

This satellite image shows the Greek islands of Santorini in the Aegean Sea. These were once parts of a single island, but a volcanic eruption



Walls and towers

The first cities were surrounded by high walls and towers. They helped protect the inhabitants from enemy attacks. In times of war, farming families from surrounding areas could also seek refuge within the city walls. Strongholds or citadels were often built on high ground, which made them difficult to attack. In medieval Europe, many towns grew up around castles, sharing the same defenses and fortifications. Walls also allowed rulers to control who entered and left the city. At the city gates, rebels or criminals could be detained by soldiers, and

visiting merchants could be taxed by officials. By the 1800s, many cities were outgrowing their surrounding walls. After the 1900s, city walls lost importance as attacks from the air became possible.



Carcassonne, a hilltop settlement in southwest France, was first fortified by the Celts and then the Romans. An impressive walled city during the Middle Ages, it saw heavy fighting during religious wars in the 1200s. A larger "lower town" was later built below the walls. Carcassonne's double ring of ramparts was rebuilt in the 1800s.

Today, tourists admire the beautiful fortified cities and fairy-tale castles of Europe's Middle Ages, but often forget that they were the result

of troubled and violent times

for city-dwellers.

A traction, or human-powered, trebuchet


Sling to hold boulder

> Beam swings forward when ropes are pulled



Walls, towers, and gates were often designed to show off a city's wealth and power. In ancient Mesopotamia (modern-day Iraq), some gateways played a significant part in religious beliefs and ceremonies. This is a reconstruction of


the splendid Ishtar Gate, which was an entrance to the city of Babylon in around 575 BCE. Its blue-glazed bricks were decorated with pictures of bulls and dragons. Religious processions would pass through this gate dedicated to the goddess Ishtar on their way to the temple of the god Marduk.



MEDIEVAL SKYSCRAPERS

Castles have towers because they are easy to defend and serve as lookout posts. Churches have towers to point up to heaven. During the Middle Ages, many wealthy Italian city-dwellers also made their homes in high towers, mainly to impress their neighbors. In the walled town of San Gimignano, there were about 72 tower houses, of which 14 are still standing today, looking rather like modern skyscrapers.





Trade and industry

For centuries, cities have been the center of industry, where people make goods. However, until the 19th century, 97 percent of the world's people lived in the countryside and worked the land. From 1770 to 1850, steam-powered factories began transforming this situation in a process called the Industrial Revolution. City industry, once a matter of skilled craftspeople, handmaking pottery, cloth, and other goods, became mass production carried out by factory laborers. These

workers swelled the size of cities, which often turned into forests of factory chimneys. But the revolution did not end in 1850—wave after wave of new industries triggered fresh surges of city growth in different parts of the world.

THE RISE OF MONEY
During the 1100s,
Europe's wealth was controlled by
powerful nobles, who held all the
land—even the cities. A country's
economy worked for their benefit.
By the 1400s, a new city-based economy
had grown, founded on money and banks.
It made private bankers rich and powerful.
Even kings had to borrow from the

Even kings had to borrow from the banks. It was the first sign that cities could challenge the old royal power. One of the great financial centers was Florence, Italy. The city gave its name to a coin called the florin. From 1252 to 1523, florins were in use in Europe.

MEDIEVAL MANUFACTURERS

Until the Industrial Revolution, factories in cities were usually no bigger than workshops, and there was no source of power other than wind, running water, and draft animals. In medieval Europe, however, manufacturers had already formed trade associations called guilds. These protected the rights of skilled craftspeople such as stone masons, cloth makers, bakers, or carpenters. Guilds fixed prices and standards of work. As they grew rich and powerful, their influence ensured high wages for their members.

Emblem of a Dutch craft guild

Mid-19th-century illustration of a factory in Sheffield, England




SMOKING CHIMNEYS

Front and back of a

gold florin

In the late 1700s, British engineers invented efficient new steam engines that could power factories, pump water out of mines, and pull trains. Formerly, textile mills were powered by water from rivers. Now, mill owners could build them together, where there was a concentration of workers, creating the first industrial towns, such as Manchester, England, and Glasgow, Scotland. This process spread from Britain to Belgium, Germany, the US, and later the rest of the world.





Young chimney sweep

HARD TIMES

As production became mechanized in city factories, machines transformed farming, leading to unemployment in the countryside. People flocked to cities to become industrial workers, creating the world's first major urbanization (see pages 6-7). With so many willing laborers, factory owners could pay very low wages, especially to children, who toiled for long hours doing hazardous jobs, such as cleaning chimneys. Pollution, overcrowding, and poor sanitation spread diseases such as cholera. Public campaigns finally led to healthier living conditions.



COMPUTER BOOM

In the 1970s, the electronics industry sparked off new urban growth and prosperity. Computer firms began to set up in California around the city of San José in the Santa Clara Valley. This region became known as Silicon Valley, since silicon was used to make microprocessors for computers. There were new workplaces and new homes. However, the workers were all car owners, so rather than a dense, industrial town, a series of spacious settlements grew up.

AUTO CITIES

New industries and new working methods developed in the 1900s. In 1913, the US Ford Motor Company introduced the assembly line, in which cars were passed through lines of workers at the rate of one every three minutes. Soon, the car industry was triggering a period of boom for US cities, including Detroit, Michigan, the "Motor City" or "Motown," and whole cities were built just to make cars, such as Dearborn, Michigan, and Wolfsburg, Germany. Today, Wolfsburg celebrates its car-making heritage with a visitors' center featuring "car towers." Customers can pick up their new Volkswagen cars from these robotically stacked towers, which hold 400 cars on 20 levels.

Computer circuit boards


THE REVOLUTION CONTINUES

Many countries, including Malaysia, remained relatively poor and rural, because industrialized countries bought only their raw agricultural goods, such as rubber. From the 1970s, Malaysia became industrial, building factories to manufacture products such as rubber gloves from its raw materials. It began exporting these with added value, creating more wealth. As in Europe in the 1800s, industrialization led to urbanization. The Klang region around Malaysia's capital Kuala Lumpur has grown into a conurbation of 6 million inhabitants. The company that owns this factory near Klang is the world's largest manufacturer of rubber gloves. Malaysia now exports motor vehicles, electronics, and textiles, and is today a leading economy in Southeast Asia.



Cities at war

CITIES ARE KEY military targets in wars and conflicts. Seizing control of a city can bring political power and wealth. Destroying the city of an enemy can lead to their defeat. In 146 BCE, the Romans sacked the city of Carthage in North Africa, razing it to the ground. The Carthaginians never regained their power. When two armies fight on the battlefield, soldiers are killed. However, when a city is attacked, everyone, even children and the elderly, is at risk of injury or death. During a medieval siege, citizens often starved to death. Those who resisted the enemy were often slaughtered if the city was captured. During the 20th century,



THE SIEGE AS A WEAPON

This painting from the 1400s shows the siege of Antioch, Syria. This took place from 1097 to 1098, when Christian armies tried to capture the city held by Muslim Turks. There was starvation and terrible bloodshed within the city. Probably the worst siege in history took place between 1941 and 1943, during World War II (1939-45). The German army sealed off the Russian city of Leningrad, now St. Petersburg, and about 1.5 million citizens died of famine.

THE PEOPLE RISE UP

Warfare often breaks out within cities during uprisings or civil wars. In 1871, the commune (city council) in Paris declared its own independent, democratic government, known as the Paris Commune. It adopted revolutionary policies, attempting to give power to the working class and women. Its supporters fought against the French government's troops on the streets. When the government regained military control of Paris, tens of thousands of supporters of the Commune were executed, imprisoned, or exiled.

THE CITY LOOTED

In 1897, a British military task force invaded the west African kingdom of Benin (in present-day Nigeria). Despite a fierce defense, Benin City was destroyed and looted. About 2,500 pieces of art and sculpture—many of them of great religious or historical importance to Benin-were carried back to Europe and sold off to museums and collectors. Among the items was this brass head from the mid-1800s. It would have

been placed at a shrine in the palace of the oba, or king, of Benin.





Headdress of

coral and agate



HISTORIC HEART

Chandni Chowk is a bustling trading area within the walled city of Old Delhi, at the heart of the Indian capital. Founded in 1648, it has grown over the centuries to accommodate markets dealing in everything from jewelry and spices to utensils and dry fruits. Besides the countless stores along its narrow lanes, there are also houses, mosques and temples in the area.

City zones

The various districts of a city fit together like pieces of a giant jigsaw puzzle. The city center, or downtown area, may be divided between centers of government and business and various shopping or entertainment districts. Many cities have an old town or historical core, such as the Gothic Quarter in Barcelona, Spain, or Vieux-Montréal, the oldest area in the city of Montréal, Canada. Housing areas can be set apart from each other by their wealth or poverty, or by the style of their architecture. They can be fashionable or run-down. Suburbs may have been specially built to house city workers, or might be smaller towns swallowed up by the growth of the city. Factories were once built in the middle of cities, but today are generally grouped in industrial zones on the outskirts.





UPHILL AND DOWNHILL

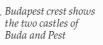
The shape of the land can create separate city districts. San Francisco in California is grouped around more than 50 steep hills. The city's historic cable cars climb some of them, like this car on Russian Hill in the northeast district by the San Francisco Bay. A particular part of a city can be separated from the others by hills, valleys, lakes, islands, or rivers. As a result, one district may have to rely on ferries, bridges, or tunnels to link up with the others. These different city areas may even experience different local weather conditions.

THE BUSINESS HUB

City centers are commercial centers that often have the tallest and most spectacular buildings in town, a consequence of high land prices and the high density of office workers. The AMP Tower in Sydney, Australia, is 1,000 ft (305 m) high and attracts a million visitors each year. It overlooks Sydney's central business district (CBD) and the shoreline where the city was founded by British colonists in 1788. The CBD is a center of international banking, finance, and insurance. Across the harbor from the CBD are mainly residential neighbourhoods, where people who work in the CBD may have their houses.



City districts may take their character from the ethnic background of the people who live there. Since the 1800s, Chinese people have settled in cities around the world. Originally working as laborers, seamen, or traders, their descendants still often live in the same districts, known as Chinatowns. These areas have Chinese restaurants, grocery stores, bookshops, and craft stores. Chinese festivals, celebrated with lion dances, firecrackers, and clashing cymbals, attract many tourists.



JOINED-UP CITIES

The districts that make up a modern city today might have once been separate towns or even cities that merged, or were united politically. The Hungarian capital Budapest was originally two separate settlements—Buda, on the west bank of the Danube River, and Pest on the east bank. The two were formally united in 1873. In Germany, Berlin merged with its neighbor Cölln, while in England, the city of London crept westward along the banks of the Thames River to take in Westminster.





THE POVERTY GAP

The sharpest and most noticeable difference between city districts is often that between wealth and poverty. The Makati City district of greater Manila in the Philippines is the center of that nation's financial and banking system. Yet within a short distance of its gleaming skyscrapers, poor families struggle to survive from one day to the next in crowded and dirty shacks. Poor districts like this often rise up wherever land is vacant or unwanted in a city.

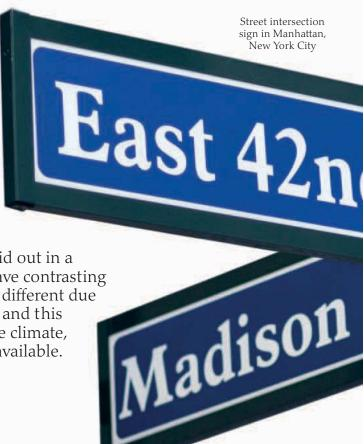


AZTEC PLANNERS
Tenochtitlan was founded by the Aztecs in 1325, on an island in a lake. This is now the site of Mexico City. The city's planners divided the Aztec capital into four zones and joined it to the mainland by causeways (raised roads). They built islands in the lake's shallow waters to grow crops. When the Spanish invaded in 1519, they were astounded by the city's temples and palaces.

Urban anatomy

Many ancient cities developed over the centuries as a complex maze of streets. This layout is sometimes preserved to this day. Old north African towns, for instance, often have a central jumble of alleyways called a medina. However, the layouts of cities can also be planned. More than 4,000 years ago, the streets of Indus Valley cities

(in present-day Pakistan) were laid out in a rectangular grid pattern. Cities have contrasting layouts, but they can also appear different due to architecture (building design), and this varies with cultural traditions, the climate, and the local building materials available.



RADIAL PARIS

Twelve broad avenues radiate from the Arc de Triomphe, a great monument at the center of the French capital. In the 1850s, large areas of medieval Paris were pulled down to make way for a more spacious city, with new water mains and sewers, new bridges, and grand buildings. The changes were devised by the town planner Georges-Eugène Haussmann (1809–91). The wide streets were designed to improve communications and move troops across the city more quickly. The result is the Paris that people know today.







VERTICAL PLANNING

Cities grow upward as well as sideways, and planning the height of buildings is as important as planning the area they occupy. These high-rise homes in Shibam, a desert city in Yemen, were raised between 1553 and the 1800s. They were built high and close together so that they could be easily defended from hostile desert tribes. The houses are 5 to 11 stories high and are built from dried mud bricks on stone foundations.

CANALS OF VENICE

The Italian city of Venice grew up between the 700s and 1300s. It was built on islands in a shallow coastal lagoon. There was no room for large roads, so the city became crisscrossed with a maze of alleys, bridges, and canals. Buildings were supported by wooden piles, driven into the mud. The intricate medieval city layout remains

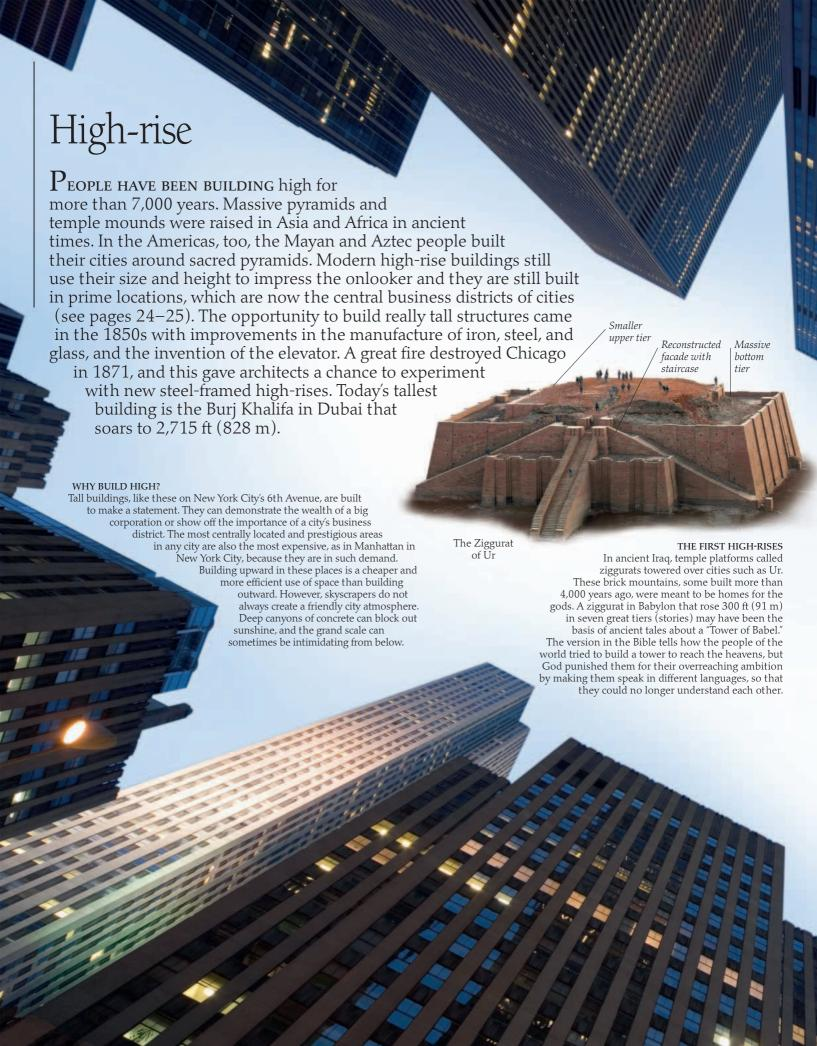
today, and canals still offer the easiest way of delivering goods to businesses and homes.




PLANNING FOR RENEWAL

Many cities are rebuilt according to new plans after they have been destroyed in war. This development plan for Kabul, the ancient city and present capital of Afghanistan, was prepared in 2004. The city had been devastated by decades of warfare. Ongoing conflict still hinders new development. This plan aimed to protect historic buildings while creating new bridges and roads, a new water supply and transportation system, as well as parks and markets.

- Historic structures
- Medical facilities
- Commercial/retail area
- —Housing units
- Apartment blocks
- Green area





Foundation: 395 ft (120 m) ROOTED IN ROCK
The techniques used to anchor skyscrapers to the ground depend on the geology of a city. Hard bedrock makes an ideal foundation. Workers drive pillars of steel or concrete, known as piles or piers, into the rock. On softer surfaces, such as clay or shale, they may use great rafts of steel-reinforced concrete. The twin Petronas Towers rising above the city of Kuala Lumpur, Malaysia, have the world's deepest foundations, comprising thick rafts of

concrete and deep piles that go down into the soft bedrock.

Longest piles are

345 ft (105m) deep



ESCAPE FROM THE CITY

In the 19th and 20th centuries, people started moving from the inner city to the outer districts, which were greener and less crowded, yet within traveling distance of their jobs in the inner city. This was made possible by the development of railroads and motor transportation. Here, a London Underground poster from 1908 advertises a new suburban development. The railroads, to increase their revenues, encouraged people to move to the suburbs.

Beyond the high-rise towers of downtown Los Angeles, California, the city

some 500 sq miles ($\hat{1}$,300 sq km). Los Angeles is the second-most populous

is home to about 15 million. The task facing city planners is how to make large and diverse areas of a city work together as a whole. City planners design

city in the US, with 3.8 million inhabitants—but its surrounding urban area

extends over a vast sprawl of low-rise residential districts and suburbs, covering

SEA OF ROOFS

Urban sprawl


Ancient and medieval cities were confined within their walls (see pages 18–19), but modern cities sprawl outward, swallowing up smaller settlements as they grow. Beyond the skyscrapers and historic districts of the central city, there are large areas of housing for commuters and towns that are "satellites" of the city itself. In Europe, the word suburb refers to any outer residential district of a city. In North America,

suburbs are outlying urban areas that are not governed by the central city authority. In developing countries, outer districts may include shanty towns—unplanned, unofficial housing built by poor migrants to the city. In densely populated countries, cities may end up merging into each other, creating vast urban regions called conurbations.



INTERCONNECTIONS

Urban sprawl is generated by transportation. Most big modern cities are designed for the car, with networks of multilane urban freeways and slip roads. These are designed to provide speedy links between central districts and outlying areas. However, freeways may isolate parts of the city, creating areas of "urban blight," where people do not want to live. Building bigger, faster roads tends to encourage people to make more car trips. It also encourages developers to build housing and shopping malls on cheap land on the remote outskirts of town. The demand for more roads just increases and the city expands.





SPILLOVER

In many overcrowded cities next to rivers or the sea, it is common for urban sprawl to extend over water, creating suburbs of houseboats and floating marketplaces. Beneath the skyscrapers of Hong Kong harbor's Aberdeen district, traditional Chinese boats such as junks and sampans house about 6,000 people. Fifty years ago, this community numbered about 150,000. The boat-dwellers depend on fishing, and overfishing in the Pearl River delta region has led to their declining numbers.



CONURBATION

Seen from space, a conurbation or mega-city looks like an immense, ever-expanding concrete sprawl. This is Greater Tokyo—the region around Japan's capital city. Tokyo has overflowed into the neighboring regions of Chiba, Saitama, and Kanagawa, creating the world's largest urban area, covering some 5,300 sq miles (13,750 sq km)—nearly as large as the state of Connecticut. This mega-city is home to 35 million people—or 28 percent of Japan's population.



In 2005, riots broke out in a poor district in the eastern suburbs of Paris and soon spread to suburbs in other French cities. The social unrest followed rising tensions between young people and the police. Cars and buildings were burned. While some outlying urban areas may be prosperous and peaceful, this is not always the case. Rising rents or property prices can drive poor families out of the inner city. In the suburbs, they are likely to find themselves marginalized and pushed to the edges of society.







GROWING NUMBERS

These newborn babies at a hospital in Manila in the Philippines have just joined the city's growing population of 12 million people. City-dwellers use up a lot of resources such as water, and the industries employing them use even more. This has already led to water rationing in Manila.

People pressure

In 1900, only 16 cities had a population greater than 1 million, but today there are more than 400. Many people move to cities from rural areas to find work. This process is known as urbanization, and it is happening more quickly today than ever before. Urban growth can benefit the economies of developing countries, such as China and India, because the influx of people provides a source of workers for new industries. Most newcomers arrive in search of better wages and housing, but may find neither. Today, some cities' populations are growing so fast that huge strains are placed on their infrastructure—the facilities and services needed to support the community, such as roads, sewers, and water supply.





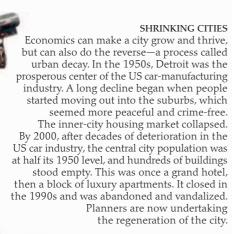
ONE IS ENOUGH

A poster in Guangzhou, China, urges couples to have just one child. This has been Chinese government policy since 1978. The prohibition is aimed at city-dwellers, who can be fined if they have a second baby. The goal is to reduce population growth. It has prevented millions of births, but in turn has created social problems, like a growing number of spoiled single children, commonly known as the "little emperors."



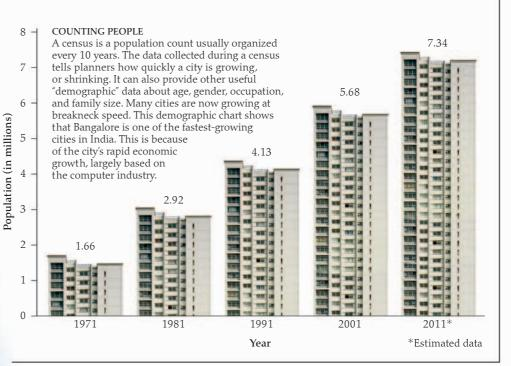
Many cities in the developing world are flooded with desperately poor migrants from the countryside. Most set up home in districts of homemade shacks and shelters, often erected illegally. These areas are known by various names, such as shanty town, slum, or favela, in different countries. Kibera is a shanty town outside the Kenyan capital Nairobi, bordering the railroad line to Uganda. Between 250,000 and 800,000 people live here, in an area of just 1 sq mile (2.5 sq km). Living conditions are wretched and unhealthy, and the site is often flooded. A nine-year program to relocate the people of Kibera and other Nairobi slums began in 2009.











Come together

Cities are sociable places where people can make friends, work, study, shop, or have fun. That is one reason why cities exist, and why they attract newcomers. A successful city is one that brings people together. However, city communities may also be fragmented, separated by wealth, age, ethnic background, or religion. Social divisions can make individuals feel powerless, excluded, or lonely. City society can break down due to

street crime, vandalism, or homelessness. These are often related to wider issues such as a lack of employment or affordable housing. City planners try to help cities function well. They can make sure that major roads do not cut off one community from another. They can create public areas that encourage social interaction but discourage crime.



In small towns or villages, most people are known to their community. Neighbors can keep an eye on the elderly or the vulnerable. They can contact relatives in an emergency. In big cities with millions of citizens, it is much easier to ignore individuals. People do not know the personal background of strangers, who are no more

than faces in the crowd.



MISSING PERSONS

These identification details belong to young people who have gone missing.

They have been printed on milk cartons in the hope that a member of the public will recognize a face or a name. Around 2 million teenagers run away from home in the US every year, and many head to nearby cities. Some end up sleeping on the streets, where they are especially vulnerable to crime, depression, or violence.



NO PLACE TO GO

Most people think of Hollywood, in Los Angeles, as the glamorous center of the movie industry—but even here a quarter of a million people may be affected by homelessness. This man is carrying all his possessions in a grocery cart. Entire families may end up homeless, begging for food and money on the streets in order to survive. Charities provide shelters where homeless people can find a night's rest and something to eat.





Closed circuit television (CCTV) cameras can be mounted high on buildings or masts to record activity in busy streets and send back images to police or security guards. CCTV cameras are installed to deter antisocial behavior in city centers and to make people feel safer. If a crime takes place, CCTV footage can be used to help identify and catch the people responsible.


"OVER HERE!"

Joining a city sports club can keep people fit, healthy, and happy. Playing sports such as basketball can also break down social barriers and provide opportunities for new friendships. Teamwork helps people develop social skills that are useful in everyday life.

In deprived city areas, sports may offer teenagers an alternative to gang culture. Some youngsters may even go on to find fortune and fame as professional athletes.

CHALLENGING POWER

Protestors wearing red shirts and waving red flags took to the streets of Bangkok, the capital of Thailand, in 2010, to protest against the country's government. Many cities are centers of government and state power, and because of this they are often the focus of protest marches, political rallies, and demonstrations calling for social change. In a free society,





GETTING TO KNOW YOU

Paris is famous for its cafés. Their attraction is not just the food or coffee that they serve, but also the social atmosphere that they create. They provide somewhere to sit down in a busy city, a chance to read the newspaper or a guidebook, a place to meet up with friends and gossip. Creating an area of cafés and fashionable small shops can bring life back to parts of a city where markets or factories have closed down.

CITY OFFICES

Every day people commute to the offices of large companies or small businesses to provide services to customers. Since the 1970s, the computer has altered the way people work and connect with each other. Although communications technology has brought people all over the world closer, virtual interaction by computer is taking the place of face-to-face communication.

The city at work

Economic forces created the first cities, when people first came to live and work together, trading their goods and services with one another. Some modern city-dwellers still work in manufacturing,

but in wealthier countries, most people work in service industries, such as banking, insurance, or retail (selling goods in stores). Companies tend to site their factories in the outskirts of cities, but their headquarters occupy skyscrapers in the city centers. Wealth creation in cities can be measured by their Gross Domestic Product (GDP), or the value of all goods and services they produce in a year. In Japan, the total GDP of Tokyo is around \$1.5 trillion—nearly five times that of the entire nation of Zimbabwe.



industry. The shows promote the image of the city as a fashionable and exciting place and present it as an industry leader, attracting trade from across the globe. Paris has been at the cutting edge of fashion for more than 400 years and is today joined by cities such as Milan, London, and New York.

> Model at Milan Fashion Week, Italy

> > CENTERS OF FINANCE

In a global economy, the financial news from one city immediately affects every other city on the planet. New York City's Wall Street is a major center of world finance, being home to the New York Stock Exchange (NYSE). Traders gather on the floor of the exchange to buy and sell stocks and shares. A day's trading can be worth up to \$153 billion. Speculation, or placing bets, on the future price of commodities, such as metals, is another multibillion dollar business. It is based at the New York Mercantile Exchange. Financial cities including New York, London, Hong Kong, Singapore, and

Zurich now work as global marketplaces for the world's trade.



On the move

In the Days when most people walked to work, cities were much smaller in area. In the 1st century CE, it was possible to walk across Roman London in 20 minutes. In the 19th century, the coming of rail and motorized transportation led to a rapid expansion, creating new suburbs for commuters. Today, London's greater urban area would take 11 hours to cross by foot. Modern cities are a maze of highways, flyovers, railroads, and tunnels, all aiming to provide rapid transit. Some cities benefit from traffic-free areas for pedestrians and pedestrian-free areas for traffic. Planners try to ensure that transportation systems interconnect, so that people, vehicles, and goods can move quickly into, out of, or across, town.



WHO GOES WHERE?

The London Underground, popularly known as "the Tube," was the world's first underground railroad and has connected the city since 1863. It now links suburbs with the center, railroad stations with airports, and hotels with tourist districts, providing swift transit beneath the city's traffic-filled, congested streets. The system has about 250 miles (400 km) of track, and its 270 stations handle 1 billion passengers each year.



THE JAM

The traffic jam is not just a product of the motorized age. Wagons and carts blocked the markets of ancient Rome, and the horse carriages of Victorian London often came to a standstill long before the days of the car. This scene shows a busy street intersection in Paris in about 1912, with cars, carriages, and pedestrians jostling for space.



KEEP IT FLOWING!

Passengers use these electronic passes on all types of public transportation in Istanbul, Turkey. The passes prevent the delays of buying and validating lots of separate tickets. Traffic flow through clogged streets can be eased in other ways. City authorities may boost public transportation by dedicating one lane of the street to buses and setting up park-and-ride

limits and ride the bus into the center. In Durham, England, traffic has reduced by 90 percent since private drivers were first charged to enter the city's historic core.

programs, in which drivers park on the city

ABOVE THE STREETS

carry passengers high above city streets, freeing up space at ground level. The Metro Monorail in Sydney, Australia, is powered by electric motors and glides along on rubber wheels.

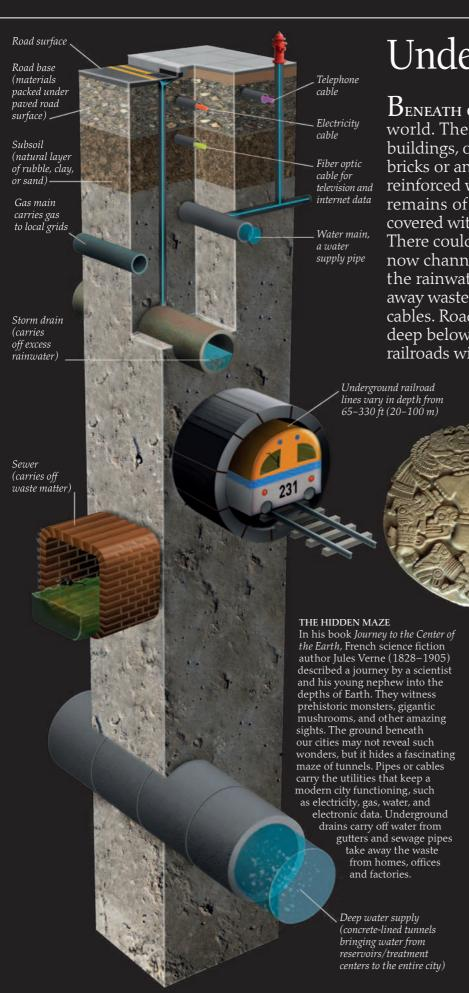
The 2.2-mile (3.6-km) track links
Darling Harbour with Chinatown,
the main shopping area, and the central business district (see pages 24–25). It is popular with tourists visiting the city. Monorails have become landmarks in cities around the world, from Düsseldorf, Germany to Tokyo, Japan.

Monorail trains run on a single rail. They often

Akbil transit passes







Under our feet

Beneath our city streets exists another world. There are the foundations of many buildings, old and new. These might consist of bricks or ancient timbers, or concrete platforms reinforced with steel. Below these may be the remains of earlier cities that have become covered with layers of soil over the centuries. There could be underground rivers and streams, now channeled though drains that take away the rainwater, or through the sewers that carry away waste. There are water pipes, gas pipes, and cables. Road tunnels and subways are found deep below the ground, too, as are underground railroads with their escalators and busy stations.

TIME TRAVEI

In 1978, workers laying electric cables beneath Mexico City came across this massive stone disk just 7 ft (2 m) below the surface. It showed Coyolxauhqui, the Moon goddess of the Aztecs. About 500 years ago, it was placed at the foot of the Templo Mayor, the main pyramid temple in Tenochtitlán (see page 26), where human sacrifices took place. Layers of soil and rubble accumulate over the centuries, burying the settlements of earlier ages. During city redevelopment or building works, archeologists sometimes get a chance to uncover and investigate an ancient site.


CITY OF THE DEAL

Traditionally, dead bodies of Christians were buried in holy ground. In Europe's cities, this meant church graveyards, but these ran out of space by the 1700s and became a health hazard, with rotting remains contaminating well water. The graveyards closed and cemeteries (new burial land) were set aside on the city outskirts. In Paris, the authorities took the further step of moving all human remains to the catacombs—disused quarries beneath the city. There, Paris's Inspector General of Quarries arranged the skulls into the strange patterns seen today.



LET IT FLOW

Beneath the city of Kakusabe in the Saitama region of Greater Tokyo (see page 31) is a drainage system capable of dealing with the severe flooding created by typhoons and storms during Japan's rainy season. The G-Cans project includes 40 miles (64 km) of tunnels, built about 165 ft (50 m) below greater Tokyo. Water can be contained in five huge concrete silos, and fed into a gigantic pillared tank, seen above. This water can then be pumped out into the Edo River at the incredible rate of some 200 tons (180 metric tons) per second.



MAIL RAIL

In around 1900, the Chicago Tunnel Company built several small tunnels beneath the city of Chicago to create a network for carrying telephone cables. It built a unique miniature railroad to remove excavated rock and then to pull the cables through. When work was over, the little railroad engines found new life carrying wagons of letters and packages around the city at high speed. Britain's Royal Mail adopted a similar system with its own Mail Rail, which ran from 1927 to 2003.




THE GREAT STINK

In 1858, people in London had to hold their noses due to the foul stench rising from the Thames River, which was full of waste from factories and untreated sewage. Many people died of cholera, a fatal disease spread by a contaminated water supply. In 1859, engineers started constructing an advanced system of brick-built sewers that took the sewage downstream of the city and emptied it into the Thames estuary. Pumping stations like the one above helped at certain places to raise and then push the sewage on through the sewers.

BUILDING TUNNELS

Giant tunneling machines like this one drill or bore road and rail tunnels beneath cities. These machines are fronted by powerful metal teeth that can cut into rock. Behind the cutting edge is a tunneling shield, which protects workers and holds up the tunnel roof and walls as they are excavated. A great danger, especially in areas with soft soil, is from subsidence, or the ground caving in. Shallower tunnels are built by excavating from the surface, a method called cut-and-cover.



Cutting edge

SPRING WATER DIRECT

The ancient Romans knew how to bring fresh water from the countryside into their cities. It flowed through long troughs or pipes called aqueducts. When crossing valleys, aqueducts were supported by high arches. In southern France, the Pont du Gard (above) carried water from springs near Uzès to the city of Nemausus (modern-day Nîmes). The 31-mile-(50-km-) long aqueduct was built in the 1st century CE. It supplied the city with water for drinking, public baths, fountains, and waste disposal.

Supplying the city

CITIES HAVE ALWAYS DEPENDED on the regions around them for the supply of water, food, and raw materials for manufacturing. In return, cities offered the people of these regions jobs, a chance to trade, and manufactured goods. The area under a city's influence is sometimes called its hinterland, or the "back country." It was by severing the vital links between a city and its hinterland that an invading army could besiege and capture a medieval city. Over the ages, city supply lines have extended over entire nations, continents, and even the whole world. However, it only takes a widespread power failure, a natural disaster, or a war to demonstrate that cities are vulnerable and cannot survive without



Ancient cities stored as many resources as possible within their walls. Granaries kept stocks of grain and cereal, while livestock supplied meat and milk. These provided secure supplies in times of famine or during a siege. Rainwater was stored in cisterns. This magnificent cistern was built under the city of Constantinople (modern Istanbul, Turkey) in the 5th century ce, to supply the Grand Palace. It could hold as much water as 32 modern Olympic-sized swimming pools. This water helped the city survive when besieging armies cut off the

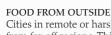
supply of water from its aqueducts.

support from the outside.

THE BERLIN AIRLIFT

After World War II (1939–45),
Germany and its capital city, Berlin,
were occupied by the victorious
Allied powers—the US, Britain,
France, and the Soviet Union
(dominated by Russia). Political tensions
soon developed between the former allies.
In 1948, the Russians cut off the western
road and rail links to Berlin so that they
alone controlled the city. The US,
Britain, and France responded
by flying food, fuel, and other
supplies into the
stricken city.

stricken city. Hundreds of thousands of flights helped the city survive until the Russians lifted the blockade in May 1949.



Cities in remote or harsh landscapes usually get their supplies from far-off regions. This heavily loaded truck is carrying cattle feed into Jaisalmer in the Indian state of Rajasthan. This city is home to more than 60,000 people but lies in a desert region, where there is insufficient water for growing crops, so many people rear cattle for a living. The city depends on more

well-watered regions for its essential supplies of food. Cities in fertile regions, or seaports, have easier access to supplies and fewer transportation costs, which helps boost their economy.



Cattle feed


carried to

market in

huge bags

HUNGRY FOR POWER

People in cities use much more electricity than people in rural areas. Las Vegas in Nevada, is famous for its casino resorts that set the desert city alight after dark with their extravagant lighting. The city uses the Hoover Dam on Lake Mead—30 miles (48 km) south of the city-for both electricity and water supply. How dependent people in cities are upon electricity is shown during power cuts. Electricity from power plants is distributed through grids, and a fault in a grid can lead to blackouts. In 2003, parts of the US and Canada went without power for several hours. The Northeast Blackout, as it was called, affected some 45 million people across eight US states and another 10 million people in Canada.



WASTEFUL CONSUMPTION

The manufacture and consumption of most things creates waste. Many modern cities have landfill sites on their outskirts, where waste is buried. Waste disposal by burning or burying can pollute the environment and endanger public health. The decomposition of waste releases harmful chemicals such as methane and ammonia, which contaminate the air, soil, and water. Burning releases gases such as nitrogen dioxide, which pollutes the atmosphere, making rain acidic. City governments now encourage citizens to separate waste into glass, paper, wood, and metal, so that they can be recycled.

COUNCILS AND ELECTIONS These bronze tokens were used for voting in the ekklesia (citizens' assembly) of Athens, before 500 BCE. This was the world's first attempt at a democratic assembly, although women, slaves, and Greeks born in other cities could not be part of it. The everyday running of the city was carried out by an elected council called the boule, and citizens were chosen to perform the duties of judges in courts of law.

Running the city

 $oxed{I}$ HE FIRST CITIES WERE RULED BY KINGS, who often appointed councils of important people to help them govern. About 2,500 years ago in ancient Greece, the people of Athens chose to be governed instead by an assembly of citizens, who elected (voted in) a city council. Modern cities too have their own councils or assemblies that decide how the city is run. They employ officials to carry out their plans. Councils may be independent from national government and may control their own city police and taxes and have their own budget for housing or education. In democracies, they are made up of representatives elected by local

residents. Many private businesses and agencies also work to keep the city running.



HEADING THE CITY

Tricolor sash worn by an Italian mayor

Sashes are worn at official events by mayors, or sindaci, in Italy. A mayor is the city's leading official, and may be appointed or elected—the system varies from one country to another. He or she may head the city administration and may also act as a kind of ambassador. Mayors may be involved in bidding for the Olympic Games, in encouraging businesses to move to the city, or in twinning-setting up cultural links with other cities around the world.



BRAVE FIREFIGHTERS

These firefighters are tackling a blaze in Oregon. The use of fuels for heating, cooking, or industry in built-up areas means that fire has always been a great danger in cities. From the 1600s, water pumps mounted on horse-drawn wagons were used to put out blazes, and soon after, the first fire departments were formed. Today's firefighters can use the latest breathing apparatuses and fire-resistant clothing, but also have to deal with disasters such as traffic accidents or the spillage of dangerous chemicals.

Theodolite measures angles with precision

URBAN PLANNING City planning departments have to decide whether new buildings should be permitted. They must decide which old buildings need to be preserved and which need demolishing. Experts in town planning look at the wider development of a city. Architects and engineers work out how the various zones or districts relate to each other. They study transportation and housing needs, and make plans for future increases or decreases in population. A surveyor takes accurate street measurements to help city planners



Cities produce huge amounts of waste. New York City produces about 15,500 tons (14,000 metric tons) of garbage every day. Garbage collectors keep the city neat and clean and cart away garbage that can attract vermin or disease. Refuse can be taken to big dumps, buried at landfill sites, or burned in incinerators. All these methods can be harmful to the environment, so more and more of the garbage collected from homes is separated out and recycled, often to make new goods.



Landmarks and symbols

m When people think of a city, they often recall a particular image. It may be a well-known building, such as the Sydney Opera House in Australia, or a unique form of transportation, like Venice's gondolas. The popular image could also be a landmark such as Table Mountain, which overlooks Cape Town in South Africa, or a ceremonial uniform like that of the Queen's Guard in London. City symbols form a valuable part of a city's marketing efforts, just like a company's logo. They are often made into souvenirs and appear in travel advertisements. The symbol may even be an idea, such as "Paris in Spring." The Big Apple was just a 1920s nickname for New York until the city's tourism office promoted it 50 years later. Landmarks and symbols are serious business for a city's tourist industry.



LANDMARK NAME

In 1923, an American property developer set up a temporary advertising sign in the Hollywood Hills, near Los Angeles, that read Hollywoodland. With the expansion of the US film industry, and the growing popularity of American films worldwide, this simple sign soon became an international symbol for movies and stardom. In 1949, the sign was changed to read just Hollywood, referring to the city district as a whole.



they are taken home they act as free

AMONG MY SOUVENIRS

City icons or symbols are the focus

of a thriving trade in cheap souvenirs, both for foreign and domestic tourists. The images may be made into the form of coffee mugs, keyrings, snow globes, or paperweights, and printed



St. Basil's


Cathedral, Moscow,

Russia



Visitors to a city often remember it because of its transportation. New York City is famous for its yellow cabs, Hong Kong for harbor ferries, and Amsterdam for bicycles. Fantastically

decorated minibuses like this one are common in downtown Manila. They are known as jeepneys, as they were originally customized from US army jeeps left behind in the Philippines at the end of World War II in 1945.







GIANT WHEELS, LONG VIEWS

A city skyline can be iconic, especially when viewed from a giant revolving wheel. This is the Singapore Flyer, a big wheel that opened in 2008. At 540 ft (165 m) high, it is the world's tallest big wheel, with a view stretching to 28 miles (45 km). Giant wheels themselves can be part of the city skyline. In Austria, Vienna's famous Riesenrad dates back to 1897. The London Eye, erected as recently as 1999, is the UK's most popular paid tourist attraction.



Sagrada Familia Church, Barcelona, Spain

> Barcelona skyline, Spain

CHANGING OF THE GUARD

Tourists who come to London love seeing the soldiers in traditional uniform who guard the city's palaces. The guards are a historic symbol of the city. The changing of the guard each morning at Buckingham Palace provides a colorful spectacle. Just as famous are the kilt-wearing Evzones of the Presidential Guard in Athens. Military parades and bands form an important part of many state ceremonies, but generally have little impact on the lives of city-dwellers—except for the owners of souvenir stores, who can sell toy soldiers or uniformed dolls.



DIG IT!

City people often live in crowded conditions with little access to fresh air and green spaces. Some are resourceful, however, and a patch of roof can sometimes be turned into a garden. Inner-city gardeners can grow plants in courtyards, alleys, or window-boxes. Living plants can even be used as a roofing material. In Europe, community plots of land are shared among city-dwellers who have no gardens of their own, as places where they can grow their own vegetables.

Open spaces

Today's city-dwellers can find relief from the crowded city by visiting public spaces such as parks, gardens, lakes, and beaches. Cities have always had open spaces, but they have not always been public. Many famous public parks in Europe, such as London's Hyde Park, exist today because they were created in medieval times for the king to hunt deer. From the 17th century onward, gardens such as Tivoli in Copenhagen, Denmark, were created for amusements, such as theater and, later, fairground rides. In the 1930s, city planners began to set aside green belts, or areas where building was restricted. The idea was to prevent cities from swallowing up the countryside and to preserve

open spaces on their outer limits. IT'S COOL ON THE ICE Houhai Lake has been a fashionable place for the people of Beijing, China, to enjoy themselves for more than 600 years. Its leafy gardens and pretty bridges are bordered by cafés, bars, pavements, and small shops. In winter, the lake freezes solid, offering a chance to go ice-skating or bicycle-sledding. In other countries and climates, city parks Ice bike-a offer horseback riding, boating, tennis, outdoor chess, and pedal-powered kite-flying—or simply a chance to walk or jog in a traffic-free zone. Some parks have open-air swimming pools in the heart of the city.

48



ON THE BEACH

Some big cities are right by the seaside, with golden sands for swimming or surfing. Bondi Beach in Sydney, Waikiki in Honolulu, and Copacabana in Rio de Janeiro are all within easy reach of the city center. What chance do city-dwellers in northern, inland cities have of summer sunbathing? Since 2002, Parisians who cannot reach the sunny south of France in the summer can enjoy Paris Plage—a fake tropical beach beside the Seine River. Beaches with imported sand and palm trees are now present in European cities from Berlin to Budapest.



The word paradise originally meant a walled garden or park. To urban New Yorkers, Manhattan's Central Park is a heaven of its own. Amid the clamor of the downtown streets, the park is a peaceful strip of grass, trees, rockeries, pathways, and ponds, with children's playgrounds and entertainments. The park attracts 25 million visitors a year. Parks occupy some of the most valuable land in any city, but to city planners they are worth far more as green spaces than as building sites.

Surprisingly, cities, with their parks and wasteland, are often havens for wildlife. Cities are generally warmer than the surrounding countryside and have fewer predators. Huge flocks of pigeons fill many squares. In Australia, urban species include cockatoos and possums; in Africa and India, vultures and kites; in North America, raccoons; and in Europe, foxes and squirrels. The availability of food among trash generated in the cities attracts these animals.

STAGING DRAMA

Art, music, and dance were important aspects of city life in ancient times. The arts thrived in palaces, temples, and market places. In the city-states of ancient Greece, drama developed from religious festivals during the 6th century BCE. Greek actors wore masks (above) and performed comedies and tragedies at open-air theaters. The Romans followed the Greek tradition of drama and built theaters in cities across their empire.

Metropolitan arts

CITIES ARE POWERHOUSES OF THE ARTS. Many artists and musicians are inspired by city life, and it is here too that they find their largest audiences. The larger the city, the greater the diversity of theaters, opera houses, and concert halls, as well as art galleries, museums, and

arts festivals. A lively arts scene can play a part in bringing new life to run-down quarters of

often host splendid exhibitions or grand concerts, but some of the most exciting artistic expression is informal and unofficial. It may take the form of graffiti art, carnival costume, or any kind of popular music, dance, or theater seen on the streets.



The Guggenheim Museum in the Basque city of Bilbao, Spain, has been exhibiting modern art since it opened in 1997. It also stands as a great work of art in its own right. The museum was designed by the North American architect

Frank Gehry and is built of stone and glass sheathed in titanium. This fascinating building has attracted more than 10 million visitors to Bilbao and marks out the city as a center of culture and innovation.

or nostalgic mood to a city center. This double-bass player is performing on the pavement in Santiago de Cuba, Cuba's second-largest city. Buskers, who play or sing in return for a few coins given by passers-by,

> they will attract the greatest number of people. Underground tunnels or subways can provide natural amplification



POTAVERVNT

ME AC LEO


Angel with the

Sponge by antonio Giorgetti

(died 1670)

This statue of an angel stands guard on a bridge in Rome called the Ponte Sant'Angelo. Early cities were often decorated with public statues of gods or mythical figures. From the 1600s, public squares, fountains, and palaces in Europe were adorned with statues of kings and queens, soldiers on horseback, saints, and heroes. During the 20th century, public art has come to include statues of

ordinary people too, and fantastic abstract designs or installations.









Beijing opera

Sporting life

 ${
m W}$ hen the ancient romans visited their public baths, they often used the exercise area for a workout with weights or for a ball game. Every Aztec city had a stone ball-court, laid out according to religious rules. Their high-speed game, called tlachtli, was like a cross between baseball and volleyball, and some noblemen would bet all their wealth on the outcome. In modern times, watching and playing sports remains an urban obsession. Many cities' names are forever linked with their sports teams—the

Boston Red Sox for baseball, Manchester United or Real Madrid for soccer, or the Toronto Maple Leafs for ice hockey. A sports stadium or arena may be an iconic part of a city's history, such as the Melbourne Cricket

Ground (MCG) in Australia.

In medieval Europe, people played chaotic ball games, loosely called "football," and this developed into different

or soccer. This produced a new game popular in industrial cities, such as Birmingham and Liverpool, and soon all over the world. Many of today's biggest clubs are still based in industrial cities, where crowds of fiercely loyal supporters pack into giant stadiums.

sports in different countries. In 1863, England's Football

Association drew up the rules of association football,

Santos FC, pictured in white, is a club based in

Santos, a Brazilian port city. The legendary player Pelé played for the club in 1956 to 1974.

ANCIENT GAMES

Mayan ball

player

Spectator sports and races were an essential part of life in ancient cities. Two thousand years ago, the Circus Maximus, a chariot-racing stadium in Rome, could hold 250,000 spectators. In Central American cities, ritual ball games were played for hundreds of years. The Mayan version of the game, called pitz, was literally a matter of life and death-a team might be killed for losing. Players wore heavy body padding, shown above, to deflect the hard rubber ball, which weighed as much as 9 lb (4 kg).

Arc de Triomphe, Paris

THE BIG RUN

Tens of thousands of people take part each year in running events called marathons. These take their name from a run supposed to have been made in Greece in 490 BCE, all the way from the battlefield of Marathon to Athens. The distance is 26 miles, 385 yards (42.195 km). Big events, passing city-center landmarks, include those in New York, Paris, and

London. In the Paris marathon, runners follow a route that takes them past city landmarks such as the Eiffel Tower, the Arc de Triomphe, and Notre Dame Cathedral. Marathons are run by serious athletes as well as by amateurs who just want to prove they can cover the distance.



The city-states of ancient Greece held great athletics contests dedicated to the gods. The ancient Olympic Games were held from at least 776 BCE until 393 CE. The games were revived in 1894, and since then have been held in a different world city every four years. For the athletes, the Olympics offer a chance to compete against the best in the world's biggest sporting event. For the cities, they are an opportunity to develop tourism and create new sporting arenas. And for fans, like these Australian supporters at the 2000 Sydney Olympics, they offer a chance to witness the finest in sport and support representatives of their own country.



MASKED IN VENICE

Carnival means "farewell to meat." It was originally an occasion of feasting before the annual Christian fast of Lent, when no meat could be eaten for 40 days. Carnival became a time for dancing. People wore masks at ball (parties), concealing their true identity and social class. The Italian city of Venice traditionally had the most elegant masks (above). Thousands of masked revelers still visit Venice during the carnival.

PARADING IN RIO

Perhaps the most famous of all carnival cities is Rio de Janeiro, Brazil. The revelry here dates back to the 1720s and today it takes the form of a vast carnival parade, which throbs to the rhythm of samba music. Many of the people taking part belong to rival samba schools, who parade in outrageous costumes and headdresses. This float (moving platform) is decked out as a ship and is accompanied by "swimmers."

Festival!

People in villages and towns celebrate festivals, but it is in cities where the concentration of life leads to unique festivities. Some city festivals are now famous worldwide, such as the Mardi Gras—the carnival in New Orleans in Louisiana. It is celebrated by both residents and tourists. Many festivals have religious origins—the word holiday comes from "holy day." In ancient Babylon the spring festival of Akitu was a 12-day public celebration with music and singing. In ancient Rome, the winter festival of Saturnalia honored the god Saturn. In the Christian cities of medieval Europe saints' days and Holy Week were marked by holidays and processions. Many festivals developed nonreligious aspects. They became a chance for people of all classes to relax and escape from social convention and the pressures of city life.



This 10-day Hindu religious festival that usually starts in August honors the god Ganesh, the elephant-headed son of Shiva and Parvati. People pray and make offerings before statues of Ganesh, and cook sweet dumplings called modak to mark the occasion. The festival ends with the statues being immersed in a river or the seashore. While the festival is celebrated in different parts of India, it is particularly popular in Mumbai (above).





PHILLIES AND PHILL

NICHTHAWKS

The American artist Edward Hopper named his famous 1942 painting Nighthawks—a word for city-dwellers who stay out late at night. Nighthawks shows a corner cafe in Greenwich Village, a district of New York City. It is late at night and there are just three customers left inside. The lighting is harsh, and the streets outside are empty. The painting shows how city life can be bleak and lonely, especially once the daytime crowds have gone home.

The city never sleeps

Big cities never really shut down. Unlike smaller towns, they stay active 24 hours a day and seven days a week. Most cities have districts where clubs, theaters, and restaurants open late into the night, and where people go for entertainment or a bite to eat. These areas, such as London's West End, the French Quarter of New Orleans, and Ginza in Tokyo, also attract tourists and people from out of town. In contrast, the business districts of cities may seem deserted at night. But even here people still go about their work, cleaning underground stations, guarding building sites, and staffing hotel desks. Many factories keep production running continuously, with the working day divided into sections called shifts.

THE BUZZ

Loud music and a spectacular light show generate excitement among clubbers in the city of Birmingham, England. Nightclubs, concert venues, theaters, movie theaters, and restaurants all create a buzz in a city. Cities thrive on a reputation for fun, since a booming entertainment industry attracts people to come and spend money, creating jobs and income. Most cities have laws regulating the entertainment sector. Strict religious rules in Dubai, United Arab Emirates, ban dancing and loud music in outdoor places, and many other cities determine venue closing times. Sometimes curfews are imposed in cities to maintain public order, forcing people to return to their homes before a certain time every day, silencing the city's nightlife.



THE NIGHTSHIFT

Official sign

distinguishes taxi cabs

Taxis line up at a taxi stand in Istanbul, Turkey. After public transportation services such as buses and trams close down late at night, large cities are filled with taxis, which ferry home shift workers, partygoers, and other night owls. Office cleaners, security guards, factory workers, call center staff, hospital nurses, doctors, and many others may have to work a nightshift. Workers get used to working odd hours, but this can interrupt natural sleep patterns and interfere with the routines of family life.





The first city streets to be lit by electricity were in Paris and London in the 1870s. Lighting made streets and sidewalks safer for people, helping them find their way in the dark. Today's cities are brighter than ever, with electric light coming from homes, offices, car headlights, and advertising signs. In this picture, an orange glare fills the night sky above Shanghai in China. It is created mainly by inefficient, nondirectional streetlights, which shine up into the sky just as much as downward to the street. Too much light is a type of pollution, since it disrupts and disorientates songbirds, night-flying insects, and other wildlife and makes it difficult for people to see the stars. This is why most astronomical observatories are far from cities. Light pollution is also thought to affect people's health by interfering with their sleep cycles.



EMERGENCY CALL

Nighttime emergencies happen everywhere, but in a city, where streets remain busy around the clock, accidents are frequent at night. This ambulance crew is dealing with a late-night emergency on the streets of Paris. Accidents are more frequent still during festive periods when people party until morning. In the Scottish cities of Edinburgh and Glasgow, the most ambulance calls happen between two and four in the morning on New Year's Eve, during Hogmanay celebrations. Other emergency services must also be on standby, ready to fight a fire or investigate a crime.



SHOP AROUND THE CLOCK

More and more city corner stores and supermarkets are open around the clock. They are convenient for people who are unable to shop by day, or might want to buy a sandwich at three in the morning. However, national or city trading laws may regulate opening hours to limit nighttime disturbance to nearby residents, or so that religious customs are observed.





CLEARING THE SNOW

Ottawa, the capital of Canada, has hot summers, where the temperature can reach 86°F (30°C). In contrast, during the long, cold winter it can drop as low as –22°F (–30°C). The snow cover may last for up to four months of the year. Snow plows with blowers attached clear heavy snow drifts from roads and sidewalks by loading the snow into trucks. Insulated buildings and pipes prevent heat loss and freezing. During the winter, people also enjoy skating on the city's Rideau Canal.



THE HIGH LIFE

El Alto (Spanish for "the heights") is a district of La Paz, the capital of Bolivia. At its highest point, El Alto reaches 13,615 feet (4,150 m). The shortage of oxygen in the air in high-altitude cities can affect the human body. The 2.3 million citizens

human body. The 2.3 million citizens of La Paz have, however, become used to such conditions, like these women sitting by a road in El Alto. Their bodies have adapted to take in more oxygen from the thin air of the Andes mountains. But visitors who are not acclimatized may at first experience dizziness, headaches, and nausea—a condition known as altitude sickness.

CHOKING ON SMOKE

The natural environment can combine with artificial pollution to affect city life. Smog is created when chemicals from traffic exhaust and factories react with sunlight. It is at its worst in low-lying regions where there are few winds to disperse the particles. Smog reduces visibility and can cause severe breathing difficulties, cancers, and other diseases. When smog conditions get really bad, city-dwellers, like this woman in Beijing, wear masks to protect themselves.



FIRE HAZARDS

Sometimes city disasters are not caused by the forces of nature, but by the way cities are built. In old cities, thatched roofs, timber housing, and narrow streets meant that a blaze could quickly get out of control. In 1666, a five-day fire in London (above) destroyed 13,200 houses, 89 churches, and a cathedral. Today, fireproof building materials and fire services can prevent or limit damage.



DISEASE AND PLAGUE

Plagues spread by rat fleas killed thousands across Asia and Europe from the 1300s to the 1700s. Venice, an important port in the 16th century, was particularly affected as ships laden with silks and spices also brought in the disease. In 1577, nearly 50,000 died of the plague, which spread due to insanitary living conditions and dense housing. Doctors tried to protect themselves by dressing in robes and wearing masks while treating victims.

In the danger zone

The first cities were built to provide secure homes. Even so, people have often set up cities in places of extreme danger. Many urban areas occupy earthquake zones. A major fault line in the Earth's crust runs through the state of California. In 1906, over 3,000 people died when an earthquake destroyed the city of San Francisco, triggering fires from broken gas mains. Some cities are built within range of volcanoes, which may erupt at any time. Ports may be regularly battered by hurricanes or overwhelmed by floods. In every case, the population believes the advantages of city life outweigh potential dangers. The best land or the best harbor may seem to people to be worth a high-risk location.



THE GREAT QUAKE

It is very hard to predict when earthquakes will occur. The Great Hanshin Earthquake of 1995 killed 6,434 people and caused nearly \$103 billion worth of damage. Centered near the port city of Kobe, Japan, the earthquake even destroyed an elevated highway. With the help of technology, civil engineers can design buildings strong enough to withstand shocks, but in poorer regions, where housing is less robust, the loss of life may be horrific.

GOING VOLCANIC!

When the Italian volcano Mount Vesuvius, near the city of Naples, erupted in 79 CE, it destroyed the cities of Pompeii and Herculaneum. The volcano has erupted on about 40 other occasions, the last time in 1944. Volcanic soils are often very fertile, and that is why people have continued to settle in this dangerous region. The population of the Bay of Naples has grown rapidly since 1944, and the regional government is trying to persuade people to move away from the areas most at risk. If Vesuvius erupts again, 600,000 people may have to be evacuated at short notice.



Cities of the future

CITIES WILL CONTINUE TO GROW in the 21st century. Urbanization is expected to peak in around 2100, by which time three-quarters of the world's people could be living in cities. This will occur as long as cities are promising places to live, with jobs and a good quality of life. There are, however, many unknown factors. Growing cities might not thrive in a period of climate change, floods,

Cabin can rotate through 360 degrees

and droughts. Shortages of food, water, and resources such as oil are predicted as the world's population grows. This could lead to social unrest and conflict, even war. The future of the world's cities will depend not just on new technologies, but also on

our ability to adapt and plan for change.




Today's global cities, such as London, New York, and Hong Kong, often have as much in common with each other as they do with the nations of which they are a part. Similarities between cities are encouraged by a global economy, instant communication, and multicultural populations. Singapore is an island city-state that is truly global. It has a population of 5 million people, including Chinese, Malays, Indians, and Europeans, and a fast-growing international-based economy. There could well be more city-states like Singapore in the future.



Singapore dollars

MEGA-REGIONS

Urbanization is not just a process of people from rural areas moving into cities. More and more cities will spread out into the countryside, engulfing small towns and villages. Already, mega-cities are merging into huge, urbanized mega-regions. This view of the south China coast takes in the cities of Shenzhen, Guangzhou, and Hong Kong, and the entire interconnected urban area has a population of more than 100 million.



DEATH OF THE CITY?

For some people, it is no longer necessary to commute into cities to work. Email, broadband internet, and video conferencing make it possible for people to work from home, from rural areas, or from hotels while on vacation. This electronic revolution will allow people to live wherever they want in the future,

even in quiet, remote areas, and cities may one day become redundant.

WE NEED WATER

The rapid pace of urbanization has put tremendous pressure on scarce resources. Many cities such as Chennai (formerly Madras), in Tamil Nadu, India, already face severe water shortage. Chennai depends on collecting and storing water from the annual monsoon. It is also building desalination plants, which remove the salt from sea water. If urbanization continues at this pace or accelerates, coping with limited resources will be a challenge for cities.



Top 10 cities

Best-connected cities

The business world needs to know which are the best cities so that companies can decide where to locate their offices and operations. Every year, the firm Mercer makes a Quality of Living Survey of cities, scoring them on their quality of life, environmental impact, and infrastructure. This list shows Mercer's 2009 rankings for infrastructure, or how well-connected cities are in terms of transportation, electricity and water supply, and communication links. Maintaining infrastructure is expensive, so listed cities tend to be in wealthier countries.



Yokohama and Minato Minai Harbor, Japan

- 1. SINGAPORE
- 2. MUNICH, GERMANY
- 3. COPENHAGEN, DENMARK
- 4. TSUKUBA, JAPAN
- 5. YOKOHAMA, JAPAN
- = 6. DÜSSELDORF, GERMANY
- = 6. VANCOUVER, CANADA
- = 8. FRANKFURT, GERMANY
- = 8. HONG KONG, CHINA
- = 8. LONDON, UK



Best cities to live in

Just what is it that makes a city an enjoyable or pleasant place to live? Excitement, fashion, or atmosphere cannot be measured. Mercer's annual survey is based on 39 criteria, such as political stability and cost of living, as well as the quality of facilities for recreation, housing, medical care, and education. The top US city is Honolulu, Hawaii, at rank 31. The top UK

city is London, at rank 39. Cities tied on the same score are given equal rank.

- 1. VIENNA, AUSTRIA
- 2. ZURICH, SWITZERLAND
- 3. GENEVA, SWITZERLAND
- = 4. VANCOUVER, CANADA
- = 4. AUCKLAND, NEW ZEALAND



- = 7. FRANKFURT, GERMANY
- = 7. MUNICH, GERMANY 9. BERN, SWITZERLAND
- 10. SYDNEY, AUSTRALIA

Seaside Auckland, the "city of sails"



Shoppers in central Vienna



The greenest cities

City planners need to monitor the impact on the environment while planning their projects. Mercer's 2010 survey takes into account factors such as availability of clean drinking water, quality of sewage disposal systems, and traffic congestion, to list the top "eco-cities." The survey rates cities according to how much they use energy from sources such as the Sun, wind, and ocean tides, since these can be naturally renewed. It also measures the level of air and noise pollution. Cities tied on the same score are given equal rank.



An urban neighborhood in Helsinki

- 1. CALGARY, CANADA
- 2. HONOLULU
- = 3. OTTAWA, CANADA
- = 3. HELSINKI, FINLAND
- 5. WELLINGTON, NEW ZEALAND
- 6. MINNEAPOLIS
- 7. ADELAIDE, AUSTRALIA
- 8. COPENHAGEN, DENMARK
- = 9. KOBE, JAPAN
- = 9. OSLO, NORWAY

Most expensive cities

Which are the world's most expensive cities? The firm ECA International makes an annual survey of cities to find out the cost of living for visitors. The survey focuses on the price of daily needs, such as food, clothing, and entertainment. This 2010 list is made up mainly of cities in the world's wealthiest countries. It might be surprising that Luanda is ranked third, but that is because Angola's oil reserves have brought foreign investors to the city, and it is very expensive to maintain their luxury lifestyle in this war-torn country.

- 1. TOKYO, JAPAN
- 6. S
- 2. OSLO, NORWAY
- 3. LUANDA, ANGOLA
- 4. NAGOYA, JAPAN
- 5. YOKOHAMA, JAPAN
- 6. STAVANGER, NORWAY
- 7. KOBE, JAPAN
- 8. COPENHAGEN, DENMARK
- 9. GENEVA, SWITZERLAND
- 10. ZURICH, SWITZERLAND



People shopping at a supermarket in Tokyo


Most populous cities

These are the 10 most populated urban areas in the world. The statistics are based on areas of continuously built-up land, as shown by mapping and satellite images. The rankings reflect rapid urbanization as people move from countryside to city, and also the process of conurbation (see pages 30–31), with cities growing and merging with others in the region. Seven of the top 10 cities are in Asia, and the other three in the Americas.

- 1. TOKYO-YOKOHAMA, JAPAN (35.2 MILLION)
- 2. JAKARTA, INDONESIA (22)
- 3. MUMBAI, INDIA (21.25)
- 4. DELHI, INDIA (20.99)
- 5. MANILA, PHILIPPINES (20.79)
- 6. NEW YORK CITY (20.61)
- 7. SÃO PAULO, BRAZIL (20.18)
- 8. SEOUL-INCHEON, SOUTH KOREA (19.91)
- 9. MEXICO CITY, MEXICO (18.69)
- 10. SHANGHAI, CHINA (18.4)

(All figures are in millions)


A crowded pavement in São Paulo

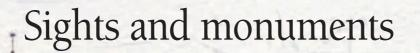


Highest capital cities

Some cities are built high above sea level, in mountain ranges or highlands, or on plateaus (high plains). These areas may be settled because of their strategic location. La Paz, for instance, lay on the gold and silver trading route to the west coast of South America. This list includes national capitals, but not cities classed as regional capitals, such as Lhasa, capital of Tibet (altitude 11,450 ft/3,490 m).

- 1. LA PAZ, BOLIVIA 11,910 FT (3,630 M)
- 2. QUITO, ECUADOR 9,249 FT (2,819 M)
- 3. THIMPHU, BHUTAN 8,976 FT (2,736 M)
- 4. BOGOTÁ, COLOMBIA 8,675 FT (2,644 M)
- 5. ADDIS ABABA, ETHIOPIA 7,900 FT (2,408 M)
- 6. ASMARA, ERITREA 7,789 FT (2,374 M)
- 7. SANA'A, YEMEN 7,392 FT (2,253 M)
- 8. MEXICO CITY, MEXICO 7,270 FT (2,216 M)
- 9. KABUL, AFGHANISTAN 5,928 FT (1,807 M)
- 10. NAIROBI, KENYA 5,670 FT (1,728 M)





CITIES ARE IDENTIFIED BY their famous buildings and monuments. These are useful landmarks for the visitor, and may be used as icons by city councils or by advertisers who wish to promote the city. They offer fascinating glimpses of the city at various points in its history. Many of them, such as the pyramids of Giza, are important archeological sites or have religious or symbolic significance. Some, such as the Opera House in Sydney, are

such as the Opera House in Sydney, are more important for their architecture or function in the city.



STATUE OF LIBERTY, NEW YORK, 1886 A symbol of freedom, the 305-ft (93-m) statue was given to the US, on its 100th birthday, by France.



EIFFEL TOWER, PARIS, 1889
The tallest artificial structure until
1930, this tower pioneered
high-rise construction.



BERLIN, 1791
This former city gate, built in a style influenced by ancient Greek architecture, is today the symbol of a unified Berlin and Germany.




BLUE MOSQUE, ISTANBUL, 1616

The Sultan Ahmet Mosque, with its graceful



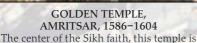
PARTHENON, ATHENS, 438 BCE
This temple and treasury dedicated to the ancient Greek
goddess Athena, stands on the Acropolis, a great natural
rock platform above the Greek capital.



TIANTAN, BEIJING, 1406–20 The beautiful Temple of Heaven is at the center of a Taoist religious site in the Chinese capital.



MERLION, SINGAPORE, 1964 A modern tourism logo, this halffish, half-lion statue has become a popular icon of the city-state.

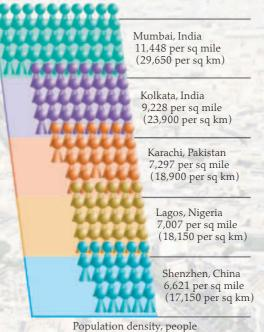


situated in the middle of an artificial lake.



Cities by numbers

Today's cities are larger, busier, and richer than ever before. Their high-rise buildings tower up to a third of a mile (half a kilometer) or more above their streets. We know this because many experts and companies are interested in data on cities. They need figures on population numbers and density, building and development, economics, transportation, crime, and many other aspects of city life. Historians study these data to see how cities have changed over time. Town planners study them to make predictions and plan for the future. Companies use the data to decide what to make and sell—and where.



per square mile (kilometer), in 2007

THE POPULATION CRUNCH Population density is the number of people occupying a certain area of land, such as a square mile. Various factors make for crowded cities. Island cities such as Lagos may have no room to spread out. However, the most important factor is rapid, uncontrolled urbanization—the movement of rural people into cities in search of a better income. New arrivals who are too poor to afford proper housing are forced to crowd into dense slums, as in Mumbai or Karachi.


THE HIGHEST OF THE HIGH

The skyscraper revolution began in the US, but today the tallest towers are mainly in Asian cities. Most have been built in the past 10 years. The pictures below show buildings in order of roof or spire height, but not antenna height. This is why the Petronas Towers are taller than the Willis Tower. Missing from this list is New York City's World Trade Center, whose twin towers rose to 1,368 ft (417 m) and 1,362 ft (415 m). When built in 1972, they were the world's tallest buildings, but they were destroyed in a terrorist attack in 2001.



HISTORICAL EXPANSION

This chart shows at which point in history a city became the biggest in the world, and what its population was at that time. Such statistics help us to understand the economic and political forces that affect the rise and fall of certain cities. Factors such as trade, industry, migration, invasion, disease, and changing climate affect the growth of cities. London's rise to biggest-city status coincided with urbanization caused by the Industrial Revolution.




Burj Khalifa, Dubai, UAE Built 2010, 2,717 ft (828 m)

Taipei 101, Taipei, Taiwan Built 2004, 1,671 ft (509 m)

Shanghai World Financial Center, Shanghai, China Built 2008, 1,614 ft (492 m)

International Commerce Center, Hong Kong, China Built 2010, 1,588 ft (484 m)

Petronas Towers, Kuala Lumpur, Malaysia Built 1998, 1,483 ft (452 m)



Glossary

AQUEDUCT

A channel or pipe carrying water, sometimes supported by a high bridge.

ARCHEOLOGIST

Someone who excavates and studies ancient sites and remains, methodically and scientifically.

ARCHITECTURE

- 1) The art and science of building.
- 2) The style in which buildings are designed.
- 3) A group of buildings and other large structures.

ASSEMBLY

A gathering of citizens or representatives.

AVENUE

A broad street lined with trees.

CAPITALISM

An economic system in which the means of production (such as factories and offices) are owned by individuals and not by the government.

CATACOMB

An underground cemetery with chambers for coffins or ossuaries (stores of bones).

CAUSEWAY

A raised path or road that crosses a marsh, shore, or seabed.

CCTV

Closed-circuit television—the recording of images by cameras set up in public places to monitor traffic, security, or crime.

CARNIVAL

A festival of merrymaking and parades, originally held annually before the Christian period of Lent.

CENSUS

The official counting of people living within a particular area, and the collection of data about them.



Causeway connecting Singapore with Johor Bahru, Malaysia

CITADEI

A fortified section within an ancient city, used for defense or control.

CITY

- 1) Any large or populous urban area.
- 2) The inner districts of a larger urban area.
- 3) An urban area with particular political, religious, or administrative status.

CITY-STATE

A city, such as Singapore, that rules itself and neighboring territory as a nation.

CIVILIZATION

A society that has developed arts, sciences, government, and the rule of law.

CIVIL SERVICE

The public servants and officials who organize and carry out acts of government.

CONURBATION

The merging of separate cities or urban areas as they grow larger. Also, the large, multicentered settlement that results from this merging.

A meeting of the City Municipal Council in Marseille, France

COUNCIL

A group of elected officials who supervise the day-to-day running of a city or region.

CUNEIFORM

Wedge-shaped, describing a form of writing used in the first cities, in ancient Iraq.

CURFEW

A limit on the public movement of people at certain times of the day or night, in the interests of public order.

DEMOCRACY

A political system in which the citizens of the country

choose, by voting, people to represent them in the government.



Grid pattern in the city of Talca, Chile

DESALINATION

The removal of salt from sea water, so that it can be used for drinking or farming.

DOWNTOWN

The central business district of a city.

ECONOMY

The system of money, exchange, business, trade, labor, and manufacture.

ETHNIC GROUP

Any group of people sharing the same ancestral background or cultural heritage.

EDERAL

Belonging to a political organization of separate states, in which the members are partly independent, such as the US.

FINANCE

- 1) Money as a resource, funding, or revenue.
- 2) The business of banking or investment.

FOREIGN EXCHANGE

The buying and selling of international currencies.

FOUNDATIONS

The underground structures supporting a building.

Index AB

Aesop 7 agriculture 8, 9 air-conditioning 58 air raids 22, 23 altitude 59, 65 Amritsar, India 13, 66 Angkor, Cambodia 16 Antioch, siege of 22 aqueducts 42 archeology 8-9, 40 arts 7, 22, 50-51 Athens, Greece 8, 44, 47, 52,66 Aztecs 26, 28, 40, 52 Babylon 18, 28, 54 ball games, ancient 52 Bangalore, India 33 Bangkok, Thailand 35 banking 20, 25, 36 Barcelona, Spain 24, 47 beaches 49 Beijing, China 48-49, 51, 59,66 Benin, West Africa 22 Berlin, Germany 19, 25, 42,66 Birmingham, England 56 boat-dwellers 31 Bremerhaven, Germany 11 Budapest, Hungary 25 buildings 27, 50, 58, 60, 63,66-67Burj Khalifa 28, 67, 68

CD

cafés 35
Cairo, Egypt 15
capsule hotels 32
car industry 21, 33
Carcassonne, France
18—19,71
carnival 54
Carthage, North Africa 22
castles and towers 18
catacombs 40
Catalhöyük, Turkey 8
cathedrals 6, 12, 67, 71

CCTV (closed-circuit television) 35 census 33 central business districts 24–25, 28, 36 Chernobyl disaster 61 Chicago, 28, 29, 41, 55, 69 Chinatowns 25 Christianity 6, 12, 13, 14, 40, 54

cities growth of 6-11 of the future 62-63 climate 58-59computers 21, 33, 36, 62 conurbations 31 councils 44, 70 cuneiform script 9 Damascus, Syria 14 dance 51, 55 Delhi, India 24 Detroit 21, 33 diamonds 11 disasters 16-17, 23, 45, 60 - 61districts 24-25, 30-31 drainage systems 40, 41

EFG

economy 36-37, 62, 65, 69

earthquakes 16, 60

Dubai, UAE 28, 56, 67, 68

education and learning 12 - 13Egypt, ancient 15, 67 electricity supply 40, 43, 57 emergency services 45, 57 eternal cities 14-15 factories 20-21, 24, 56 fashion industry 36 festivals 7, 18, 25, 54-55, film industry 37, 46 finance 20, 25, 36 fire and firefighting 16, 28, 45, 60 floods 58-59, 61 Florence, Italy 10, 20 food supplies 42-43 football 52 gardens 48 government 7, 10, 35, 44

graffiti 51 Greece, ancient 7, 8, 10, 17, 44, 50, 52, 66 green cities 63, 64 grid plan 27, 70 guilds 20

HIJK

Hamoukar, Syria 9 health, public 21 Hinduism 15, 54 hinterland 42 Hiroshima, Japan 23 Hollywood 35, 37, 46 homelessness 35 Hong Kong, China 31, 36, 37, 55, 62, 68 housing 25, 29, 30, 33, 63 hurricanes 60, 61 Indus Valley 26 Industrial Řevolution 20 industry 7, 10, 20-21, 24, 32, 37, 61 Iquitos, Peru 59 Iraq, ancient 9, 18, 28 Ishtar Gate 18 Islam 12, 13, 14 Istanbul, Turkey 38, 42, 56.66 Jaisalmer, India 43 Jericho, Palestine 14 Jerusalem, Israel 13, 19, 67 Kabul, Afghanistan 27 Kuala Lumpur, Malaysia

LMN

La Paz, Bolivia 59, 65 landmarks 46—47, 66—67 Las Vegas 37, 43 Lincoln Memorial 10 London, England 25, 36, 44, 47, 48, 49, 52, 56, 57, 68 Big Ben 67 Great Fire 60 sewers 41 transportation 30, 38 Los Angeles 30—31,

lost cities 16-17

Manila, Philippines 25, 32, 47 marathons 52 Mayan people 9, 28, 52 mayors 44 Mecca, Saudi Arabia 12 medinas 26 Mexico City 26, 40, 67 migrants 32–33 Milan, Italy 6, 36, 51 missing persons 34 Mogadishu, Somalia 23 Monaco Grand Prix 53 monorails 38-39 motor racing 53 music 50 natural resources 10, 11 Neuf-Brisach, France 19 New Orleans 54, 56, New York City 28, 29, 45, 47, 51, 52, 55, 56, 69 grid plan 27 Central Park 49 9/11 attacks 23 Statue of Liberty 66 Stock exchange 36-37 nightlife 56-57

OPR

nuclear disasters 23, 61

old cities 8-9, 14-15 Olympic Games 52 open spaces 48-49 Ottawa, Canada 59 Oxford, England 12-13 Paris, France 35, 36, 38, 40, 44, 57 Eiffel Tower 66 fake beach 49 lavout 26 marathon 52 social unrest 22, 31 parkour 53 parks 48-49 Parthenon 8, 66 Persepolis, Persia 16—17 Petra, Jordan 16 Petronas Towers 29, 68 Pisa, leaning tower of 46 plague 60 planning 26-27, 30, 33, 34, 38, 45, 49, 68

police 44 pollution 21, 39, 43, 57, 59,64 Pompeii, Italy 16, 51, 60 population 6, 32-33, 65, ports 11, 60 poverty 25, 31, 32 pyramids 15, 28, 67 railroads 30, 38, 41 religion 6, 12-13, 14, 15, 16, 18, 54 rickshaws 38 Rio de Janeiro, Brazil 46, 49, 51, 54-55, 67 riots and protests 22, 31, rivers 10, 31, 39, 59, 61 roads 30, 38, 39 Roman Empire 42, 50, 52 Rome, Italy ancient 9, 10, 14, 38, 40, 52, 54, 66 modern 14, 50 rubber industry 21, 59

STU

St. Patrick's Day 55

St. Petersburg, Řussia 22, 51 San Francisco 25, 60 San Gimignano, Italy 18 science fiction 17, 63 Seville, Spain 55 sewage systems 41 Shanghai, China 6, 37, 57, 68, 69 shanty towns 25, 33 Sheffield, England 20 Shenzhen, China 11, 62 sieges 18-19, 22, 42 Silicon Valley, California Silk Road 10-11, 14 Singapore 47, 62, 64, 66, 70 skyscrapers 18, 24-25, 28-29, 37, 67, 68-69 slums 33 smog 39, 59 snow 59 society 9, 31, 34-35 souvenirs 46-47 sports 35, 52-53 statues 50

stores and malls 37, 57 steam power 20 suburbs 24, 30-31, 69 supplies 42-43 Sydney, Australia 24-25, 38-39, 49, 52 Opera House 7,67 symbols 46-47 taxis 56 teenagers 34, 35, 51 temples 8, 13, 16, 28, 40, 66 - 67Tenochtitlan, Mexico 26, 40 terrorism 23 Timbuktu, Mali 13 Tiwanaku, Bolivia 9 Tokyo, Japan 31, 32, 36, 41, 56, 65, 69 top ten cities 64-65 tourism 46, 69 trade 9, 10-11, 14, 16, 20 - 21transportation 30, 38-39, 47, 56, 59, 62-63 trebuchet 18-19 tunnels 40-41 Umma, Sumeria 9 underground railroads 30, 38, 40, 41, 50 urban decay 33 urbanization 6, 7, 8, 21, 32,62

VWXZ

Varanasi, India 15 Vatican City 12 Venice, Italy 27, 54, 58–59, 60 Vienna, Austria 47, 64 volcanoes 16, 17, 60-61 walls and gates 9, 18-19 warfare 16, 18, 22-23, 27, Washington, D.C. 10 waste disposal 43, 45 water supply 40, 42, 43, 62 World War II 22, 23, 42 writing 9 Xi'an, China 15 ziggurats 28 Zimbabwe, Great 16

Acknowledgments

Dorling Kindersley would like to thank: Caitlin Doyle for proofreading and Jackie Brind for the index.

The publishers would like to thank the following for their kind permission to reproduce their photographs:

(Key: a-above; b/g-background; b-below/bottom; bl-below left; br-below right; c-center; cl-center left; cr-center right; l-left; r-ight; t-top, tl-top left; tr-top right; crb-center right below; cra-center right above.)

akg-images: John Hios 44tl. Alamy Images: An Qi 51b; Krys Bailey 2cl. 54tl; E.J. Baumeister Jr. 25c; Eric Brown 6 Itr; Rob Crandall 45br; Eastland Photo 71tr; EmmePi Images 58cra; Tony Eveling 56clb; Colin Galloway 59tr; Peter Horree 20cr; imagebroker 29c; Stuart Jenner 62cl; JTB Photo Communications, Inc. 55tl; Linda Kennedy 71b; Mary Evans Picture Library 21tl, 60tl; Steven May 45cr; Eric Nathan 41cl; Niday Picture Library 21b; North Wind Picture Archives 26tl; Photos 12 37tl, 38cl; Picture Contact 31tl; Leonid Plotkin 59br; qaphotos.com 41br; Robert Harding Picture Library Ltd 2tr, 38bl; Friedrich Stark 25crb; Zhu Tianchun/TAO Images Limited 48-49; Stacy Walsh Rosenstock 51tl, ARCADD, Inc.: Dr. Hisham N. Ashkouri, AlA 27crb; Photography © The Art Institute of Chicago: Edward Hopper, American, 1882-1967, Nighthawks, 1942, Oil on canvas, 84.1 x 152.4 cm, 33.1 /8 x 60 in.) Friends of American Art Collection, 1942.51. The Art Institute of Chicago: The Art Institute of Chicago: The Art Institute of Chicago: 25tl. The Art Archive: Bibliothèque Nationale Paris 22cl; Gianni Dagli Orti/Museo del Templo Mayor Mexico 40c; Museo Mazionale Taranto/Alfredo Dagli Orti 50tl. Bruce Moffat Collection: 41tr. Corbis: David Arky 2br,

37br; Yann Arthus-Bertrand 64-65 (Background), 66-67 (Background), 70-71 (Background); Yann Arthus-Bertrand / Jean-François Chalgrin 26b; Atlantide Phototravel 42cl; B.S.P.I. 4crb, 62tr; Gaetan Bally/ Keystone 7tl; Bettmann 22-23c (air raid), 29cra, 42bc, 60-61 (Background); Walter Bibikow / JAI 39tr; Bilderbuch/ Design Pics 67cb; Sebastien Cailleux 12-13tc; Stéphane Cardinale / Sygma 57cra; John Carmemolla 38-39br; Alan Copson/ JAI 43tr; P. Deliss / Godong 4tl, 12tl; Patrick Escudero/ Hemis 67tl; Michele Falzone/ JAI 13cr, 27tr; Bertrand Gardel/ Hemis 67clb; Lowell Georgia 67r; Justin Guariglia 47cra; Halaska, Jacob/ Index Stock 50bl; Paul Hardy 36tl; Angelo Hornak 48tl; K. J. Historical 16c; Wolfgang Kaehler 66br; Mike Kemp/ In Pictures 57tl; Bob Krist 69clb; James Leynse 43crb; Josef Lindau 53b; John Lund/Paula Zacharias/Blend Imagers 62cr; Mark Mawson Robert Harding World Imagery 7tr; David Mercado/ Reuters 59cla; moodboard 35cra; Sergio Moraes/Reuters 59tl; arm Yulvehill 30-31b; Ocean 51tr; Gianni Dagli Orti 9tr; Alberto Pizzoli/ Sygma 58-59 (Background); Michael Prince 6-7b; José Fuste Raga 18bl; Bertrand Rieger/ Hemis 40crb; Tony Savino 50cb; Phil Schermeister 25tl; Schlegelmilch 53tl; Paul Seheull/Eye Ubiquitous 66cla; Bill Stormont 45tl; E. Streichan 66ca; Ted Spiegel 20cla, 20tl; Nico Tondini (Robert Harding World Imagery 18c; David Turnley 23c; Jean-Michel Turpin 31cl; John Van Hasselt 52crb; Isabelle Vayron, Sygma 16tl; David Vintiner 67tr; WWD/Condé Nast 36bl; Michael Yamashita 49bl, 64bl. Dorling Kindersley: ARF/TAP (Archaeological Receipts Fund) 66clb; Arte Primitivo 4cl, 9cl; Courtesy of Patrice Reboul 22bc; Courtesy of the University Museum of Archaeology and Anthropology, Cambridge 9cr; Exeter City Museums and Art Gallery, Royal Albert Memorial Museum 22br; Rough Guides 70tc; Michel Zabe/Conaculta-Inah-Mex 34tl, 52tl. Flick.c.com; Joerg Zwingli 46bl. fotolia: Natalia Bratslavsky 67ca;

Comugnero Silvana 3tr, 44clb. Frederick Warne & Co.;: Cover of The Tale of Johnny Town-Mouse by Beatrix Potter/ Reproduced by permission of Frederick Warne & Co./ 1918 7cr. Getty Images: 29br, 55tr, 60c. 67bl; AFP 11tl, 28cr, 32b, 33tr, 35bl, 52bl, 54tr, 55br, 61crb, 66bc, 70bl; Altrendo Travel 2cr, 9br; Colin Anderson 64br; Antoine Antoniol / Bloomberg 49tl; John W Banagan 15tl; Nathan Blaney Flickr 3b, 26-27 (road intersection); Ira Block 8b; Bloomberg 11br, 21tr, 65cl; Tom Bonaventure 64tl; Brand X Pictures 21cl; Buena Vista Images 69cla; Paul Chesley 32cl; Max Dannenbaum / The Image Bank 12-13b; Bruno De Hogues 35crb; DEA Picture Library 60cl; Sam Diephuis 6cla; Sally Dillon 65br; Jerry Driendl 69cl (Atlanta); Andre Gallant 59tl; Hisham Ibrahim 64cra; Image Source 69cr (Money bags); John Lamb 67crb; LatinContent 52c; Siegfried Layda 4b, 28-29 (Skyxcapers); Peter Macdiarmid 35tr; Diane Macdonald 69cr; David McNew 34-35tc; Ryan McVay 69tr (Red luggage); Medioimages / Photodisc 27ca; Toshitaka Morita 6tl; Sarah Murray 66bl; Narinder Nanu / AFP 13tr; Kazuhiro Nogi / AFP 23tr; Nomadic Luxury 69cl (Tokyo); Planet Observer / Universal Images Group 62cll; PNC 50cra; Imgolf Pompe / LOOK-foto 64clb; R H Productions 69cl (Chicago); RedChopsticks 8tl; Stuart Redler 42-43c; Adalberto Rios Szalay / Sexto 5016 5cr; Alessandro Rizzi 37tr; Sabine Scheckel 4tr, 25tr; Tom Stoddart 19bc; Luca Tettoni 5tr, 47tr; The Bridgeman Art Library 14c; Alan Traeger 30cra; Travel Ink 42tl; Guy Vanderelst 67bc; Susan Watts / NY Daily News Archive 39tl; Win Initiative 70cr; Alison Wright/ Robert Harding 14bl. 15tockphoto. com: Efesan 1c, 46-47c; Inna Felker 11, 46crb; Jonathan Maddock 1 6bc; Rasmushald 1r, 47bl; Anthony Rosenberg 64crb; shishic 15b. Joel Gordon Photography; 34crb, Yes Marchand & Romain Meffre: 33cr. Govind Mittal: 24tl. MWRDY: 63b. NASA: GSFC/METI/ERSDAC/ JAROS, and U.S./Japan ASTER Science Team 17tl. naturepl.com: Laurent Geslin 49crb. Joe Nishizawa:

Metropolitan Area Outer Underground Discharge Channel 41tl. Photolibrary: 10-11b; Bartomeu Amengual / age fotostock 57br; W Buss 17b; Robert Clark / Aurora Photos 23br; Günter Flegar 14tl; Godong 33tl; Hiroshi Higuchi 6cl; imagebroker.net 37cr; Japan Travel Bureau / Haga Library 12cb; Kordcom 15tr; V Muthuraman 62br; Pixtal Images 24b; Alexis Platoff 34l; Erwan Quemere 19t; Guido Alberto Rossi 10tl; The Print Collector 7cl; Paul Underhill / PYMCA 56-57c; Ivan Vdovin 67cla; Steve Vidler 11cr. Photoshot: UPPA 44-45bc. Press Association Images; Jin Lee / AP 36-37c. Reuters: Romeo Ranoco 32tl. The Ronald Grant Archive: 20th Century Fox 17tr. Tfl. from the London Transport Museum collection: 30tl. Topfoto. couk: The Granger Collection 63tc. U.S. Geological Survey: Ron Beck, USGS Eros Data Center Satellite Systems Branch 31tr. University of Chicago: Oriental Institute, Hamoukar Expedition 9cla.

Jacket: Front: Getty Images: Fuse b. Back: Corbis: B.S.P.I. cra; Ocean tl; fotolia: Comugnero Silvana tr; Getty Images: Luca Tettoni cb; Alison Wright / Robert Harding bl; iStockphoto.com: Efesan c; Inna Felker c; Rasmushald c; Tfl. from the London Transport Museum collection: crb.

Wall chart: Alamy Images: Krys Bailey fcr; imagebroker cla; Corbis: Atlantide Phototravel clb (cistern); B.S.P.l. crb (car); Michael Prince b; Tony Savino cr; David Turnley clb (soldiers); Dorling Kindersley; Courtesy of the Museo Archeologico Nazionale di Napoli cla (plaster cast); Getty Images: John W Banagan tl (pagoda); Nathan Blaney / Flickr cla (signs); Paul Chesley fcra; LatinContent crb; Stuart Redler bb; Govind Mittal: ca; Photoshot: UPPA cb; Press Association Images: Jin Lee / AP tr.

All other images © Dorling Kindersley For further information see: www.dkimages.com