



# EYEWITNESS TRAVEL

# TOP 10

# **PUERTO RICO**








- Unspoiled nature trails
- Colourful festivals & national holidays
- Best outdoor activities
- Fascinating museums & art galleries
- Most fun places for childrenBest hotels for every budget
- Liveliest bars
- Top restaurants in each area
- Insider tips for every visitor

YOUR GUIDE TO THE 10 BEST OF EVERYTHING



# TOP **10**PUERTO RICO



CHRISTOPHER P BAKER













Left Old San Juan Centre Bacardi Rum's logo Right Parque Ceremonial Indígena Caguana



LONDON, NEW YORK, MELBOURNE, MUNICH AND DELHI www.dk.com

Design, Editorial and Picture Research by Quadrum Solutions, Krishnamai, 33B, Sir Pochkanwala Road, Worli, Mumbai, India

Reproduced by Colourscan, Singapore Printed and bound in China by Leo Paper Products Ltd

First published in Great Britain in 2009 by Dorling Kindersley Limited, 80 Strand, London WC2R ORL, A Penguin Company

11 12 13 14 10 9 8 7 6 5 4 3 2 1

Reprinted with revisions 2011 Copyright 2009, 2011 © Dorling Kindersley Limited, London

All rights reserved. No part of this publication may be reproduced, stored in a retrieval system, or transmitted in any form or by any means, electronic, mechanical, photocopying, recording or otherwise, without the prior written permission of the copyright owner. A CIP catalogue record is available from the British Library.

ISBN 978 1 4053 6101 9

Within each Top 10 list in this book, no hierarchy of quality or popularity is implied. All 10 are, in the editor's opinion, of roughly equal merit.

Floors are referred to throughout in accordance with American usage, ie the "first floor" is at ground level.



MIX

Paper from responsible sources FSC™ C018179

#### **Contents**

#### Puerto Rico's Top 10

Old San Juan	8
Castillo de San Cristóbal	10
Condado	12
El Yunque	14
Vieques	16
Culebra	18
Parque de las Cavernas del Río Camuy	20
Centro Ceremonial	
Indígena de Tibes	22
San Germán	24
Museo de Arte de Ponce	26
Moments in History	30
Museums	32
Musicians	34
Outdoor Activities	36
Beaches	38
Festivals and Holidays	42

#### The information in this DK Eyewitness Top 10 Travel Guide is checked regularly.

Every effort has been made to ensure that this book is as up-to-date as possible at the time of going to press. Some details, however, such as telephone numbers, opening hours, prices, gallery hanging arrangements and travel information are liable to change. The publishers cannot accept responsibility for any consequences arising from the use of this book, nor for any material on third party websites, and cannot guarantee that any website address in this book will be a suitable source of travel information. We value the views and suggestions of our readers very highly. Please write to: Publisher, DK Eyewitness Travel Guides, Dorling Kindersley, 80 Strand, London WCZR ORL, or email: travelguides@dk.com.

Cover: Front - Alamy Images: Mark Bacon bl; Photolibrary: age fotostock/S Murphy-Larronde main. Spine - DK Images: Linda Whitwam b. Back - DK Images: Linda Whitwam tc, tl, tr.










Left Arecibo Observatory Centre Museo Indígena Cemí Right Castillo de San Cristóbal's entrance

•	•	ŭ	
Children's Attractions	44	Arriving in Puerto Rico	104
Places to Shop	46	Getting Around	105
Restaurants	48	Sources of Information	106
Puerto Rican Dishes	50	Banking and	
Trees and Flowers	52	Communications	107
Animal Life	54	Communications	107
A ID ( D:		Security and Health	108
Around Puerto Rico		Things to Avoid	109
San Juan	58	Tours and Special	
North Coast	66	·	110
West Coast	72	Interests	110
South Coast	82	Budget Tips	111
The Cordillera	88	Eating and	
East Coast & Islands	94	Accommodation Tips	112
Streetsmart		Places to Stay	113
Planning Your Trip	102	General Index	118
General Information	103	Phrase Book	126





Left Scenic Playa Flamenco Right Vejigantes, Carnaval Ponceño





# PUERTO RICO'S TOP 10

Puerto Rico's Highlights 6–7

> Old San Juan 8–9

Castillo de San Cristóbal 10–11

> Condado 12-13

El Yunque 14-15

> Vieques 16–17

Culebra 18–19

Parque de las Cavernas del Río Camuy 20–21

> Centro Ceremonial Indígena de Tibes 22-23

> > San Germán 24–25

Museo de Arte de Ponce 26–27

Top Ten of Everything 30–55

# PUERTO RICO'S TOP 10



Puerto Rico packs tremendous diversity into a relatively small space. From exquisite coral reefs and white-sand beaches to lush rain forests, desert-dry coastal plains, and a rugged mountain spine, this isle enraptures with physical beauty. Past and present intertwine too, as pre-Columbian sites, massive castles, and charming colonial buildings contrast with hip restaurants, hotels, and nightclubs. Spanish-speaking yet inarguably American in style, the people are equally diverse, reflecting a potpourri of bloodlines – indigenous, African, and European – and a creativity expressed in colorful culture and arts.



#### Old San Juan

This blue-cobbled historic district of restored colonial buildings is the jewel in the capital city's crown. Its delightful plazas, centuries-old cathedrals, and dramatic castles are well-preserved reminders of a bygone era (see pp8-9).



# Castillo do San

#### Castillo de San Cristóbal

This fortress, which has been restored to its former grandeur, has bulwarks looming over the shoreline, cannons, and other interesting exhibits (see pp10–11).

#### Condado

San Juan's lively beachfront is lined with trendy cafés and restaurants, fashionable boutiques, and high-rise hotels interspersed with parks (see pp12–13).



#### El Yunque

The only tropical rain forest within US territory offers great hiking along mountain trails. Waterfalls and coqui frogs are among the many lures of this natural paradise (see pp14–15).



#### Vieaues

This island, off the east coast of Puerto Rico's main island, is surrounded by idyllic beaches. It has become a magnet for independent travelers seeking a laid-back lifestyle and trendy boutique hotels (see pp16-17).





#### Culebra

Boasting the most spectacular beach in Puerto Rico, this small island is popular with day-trippers and is easily reached by ferry. It also delights snorkelers and surfers (see pp18-19).

#### Parque de las Cavernas del Río Camuy

Only an hour's drive from the capital, the world's third-largest known cavern system is accessible through guided tours. Floodlights illuminate the dripstone formations (see pp20-21).

Fajardo



Culebra

#### Bayamón Luquillo El Yunque Comerio Las Piedras San Lorenzo Humacao

Maunabo

Castillo de San Cristóbal

Carolina

Loíza

Old San 12 3 Condado

Sonde de Vieques Isabel Segunda Palmas del Mar miles ¬ 0 ⊢ km − 15 -

Cayo Lobos

#### Museo de Arte de Ponce

Guayama

This world-class museum displays artworks from the 14th to the 20th centuries, including works by Rossetti, Constable, and Reynolds (see pp26-7).



#### San Germán

The best-preserved colonial town outside Old San Juan retains its yesteryear mood. Historic buildings here include Puerto Rico's oldest church, which is full of interesting religious antiquities (see pp24-5).

#### Centro Ceremonial Indígena de Tibes

This pre-Columbian ceremonial site displays well-preserved bateyes (ball courts) and sacred petroglyphs. It is the perfect place to learn about ancient Taíno culture (see pp22-3).



# Old San Juan

Old San Juan (Viejo San Juan) is the historic heart of Puerto Rico's capital city. This intimate quarter boasts an astonishing wealth of well-preserved forts, cathedrals, and convents, as well as colorful mansions and other important buildings spanning five centuries. The footsteps of friars and conquistadores seem to echo down cobbled streets and plazas that exude plenty of colonial charm. Easily walkable, the narrow, shaded streets of Old San Juan are lined with museums, hotels, restaurants, boutiques, and trendy bars. No museum piece, this lively quarter is a thriving community where families gather to enjoy the irresistible ambience.



Statue of an immigrant at Plaza del Inmigrante

- Shorts are fine for exploring the old city, but should not be wom in churches or upscale restaurants. Women should cover their shoulders and dress modestly when entering churches.
- (see p64) is ideal for a cool drink, snack, or simple meal.
  - Casa Blanca: Map T5;
     Calle San Sebastián 1;
     787 725 1454; currently closed for renovation
     Fortaleza San Felipe
- del Morro: Map S4; Calle del Morro; 787 729 6777; open 9am–5pm; adm \$3
- Catedral de San Juan Baútista: Map U6; Plazuela de la Monjas
- Instituto de Cultura Puertorriqueña: Map T5; Calle del Morro; 787 724 0700; open 8am-noon & 1-4:30pm Mon-Fri; www.icp.gobierno.pr

#### Top 10 Features

- 1 Casa Blanca
- Fortaleza San Felipe del Morro
- 3 Castillo de San Cristóbal
- Plaza de San José
- 5 Plaza del Inmigrante
- 6 Paseo de la Princesa
- Catedral de San Juan Baútista
- Plaza de Armas
- Parque de las Palomas
- Instituto de Cultura
  Puertorriqueña

#### Casa Blanca

Considered the oldest continually occupied structure in the western hemisphere, Casa Blanca (1521) (below) was built for Ponce de León (see p30). It now houses a museum.



#### Castillo de San Cristóbal

This massive fortress, built between 1634 and 1783, features seven convoluted lines of defence connected by moats and tunnels (right). It contains cannons as well as an interesting museum (see pp10-11).



# Fortaleza San Felipe del Morro

This fortress (main image) guards the entrance to San Juan's harbor and took over 200 years to complete. Its stone ramparts rise six levels, and feature cannons that point out to sea. A museum displays military uniforms and weaponry.







Plaza de San José
This delightful square
is dominated by a bronze
statue of Ponce de León
(left). The square's restaurants,
bars, and cafés come to life
at night and are great for
people-watching.



#### Plaza del Inmigrante

A wide square by the port, Plaza del Inmigrante features stunning Art Deco and Neo-Classical buildings, and a bust that commemorates all those who came to start life anew in Puerto Rico.



#### Plaza de Armas

A former parade ground, this leafy plaza is the city's most lively social gathering place by day. It has four statues (right) representing the four seasons, and is surrounded by elegant buildings.



Named for the pigeons that flock here, this park atop the city walls is home to Capilla del Cristo – a chapel with an altar that is adorned with silver *milagros* (offerings left in gratitude for favors granted by saints).



# Instituto de Cultura Puertorriqueña

Housed in a grandiose Neo-Classical building, the institute has a magnificent museum and art gallery featuring exhibits from pre-Columbian times through the colonial and post-colonial periods.

# Paseo de la Princesa

This promenade (below) runs west from Plaza del Inmigrante. The Raices Fountain at its far western end celebrates the island's indigenous, African, and Spanish heritage.



#### Catedral de San Juan Baútista

The cathedral, completed in 1852 with a part-Neo-Classical, part-Baroque facade and restored in 1917, houses the tomb of Ponce de León. It has a beautiful parquet floor and a trompe l'oeil ceiling.

#### **Blue Cobblestones**

Old San Juan is paved with oblong cobblestones that were brought over as ballast in Spanish galleons. Cast from furnace slag, they are tinted blue, unlike the grayand red-tinted cobbles of English-speaking Caribbean islands. Although many streets have been paved over since, restoration has revealed the original cobbles anew.





# Castillo de San Cristóbal

This enormous clifftop fortress, built in stages between 1634 and 1783, covers 27 acres (11 ha) and is one of the largest Spanish castles built in the Americas. Towering 150 ft (45 m) above the Atlantic, this wonderfully preserved marvel of military engineering was connected to Fortaleza San Felipe del Morro (see p8) by bastions stretching along more than half-a-mile (1 km) of shore. Following the Spanish-American War (see p31), this fortress was occupied by the US Army until 1961. Now a UNESCO World Heritage Site, it is managed by the US National Parks Service, whose rangers lead free tours.



The interior of the fort's officers' quarters

- Watch for interesting re-enactments in period uniforms, such as the British invasion of 1797, by The Fixed Regiment of Puerto Rico living history group.
- Yeyo's, a 10- to 15-minute walk from the fortress, at Calle San Francisco 353 (787 725 9362), is a tiny working-class restaurant serving tasty criolla dishes, such as mofongo (see p50), at bargain prices.
  - Map W5-X5
  - Calle Norzagaray
  - 787 729 6960
  - Open 9am-6pm
  - · Adm \$5; free for under-15s
  - www.nps.gov/saju

#### Top 10 Features

- 1 Entrance Gate
- 2 Plaza de Armas
- 3 Devil's Sentry Box
- 4 North Battery
- 5 Chapel
- 6 Main Battery
- 7 Barracks
- 8 Ordoñez Cannon
- 9 Great Moat
- 10 Tunnels

#### **Entrance Gate**

Approached via a long, sloping ramp that curves through almost 90 degrees, the arched entrance gate (below) dates from 1783 and is topped by a decorative cornice with twin globes.



#### Devil's Sentry Box

The Ionesome Garita del Diablo (right), built in 1634, overhangs the ocean at the tip of the triangular Fuerte del Espigón (Fort of the Point). Guards were stationed here to keep watch for approaching enemy intruders.



#### Plaza de Armas

The fortress's parade ground was completed in 1783. It is lined with loadbearing casements which were used as barracks. powder magazines, and officers' quarters fronted by a loggia (columned balcony).



North Battery This battery took its present form in the 1890s, when gun emplacements were added in preparation for the Spanish-American War. The officers' quarters were

Chapel The simple Capilla de Santa Bárbara, on the west side of Plaza de Armas, is dedicated to Santa Barbara (left), the patron saint of artillerymen, to whom troops prayed for their



This battery is the highest of seven lines of defence intended to protect the city from a land invasion. In 1797, its cannons (below) were instrumental in repelling a British invasion led by Sir Ralph Abercrombie.



Barracks

The barracks, on the east side of Plaza de Armas, were built atop five massive cisterns. Even today, the soldiers' uniforms hang in the rooms, just as they did in the 18th century.

#### Haunted **Sentry Box**

Puerto Rican legend has it that the Devil's Sentry Box is named for a sentry who was snatched by the devil, and left behind only his musket and uniform. The truth seems to be that the soldier craftily abandoned his post for his loved one, but many locals still believe that the garita is haunted.



#### Ordoñez Cannon

This artillery piece, developed by Spanish Captain Salvador Díaz Ordoñez, fired the opening shots of the Spanish-American War on May 12, 1898, against the USS Yale.

#### Tunnels

An extensive tunnel system (right) connected the center of the fort to the defensive elements and allowed protected movement of troops and artillery. The tunnels were mined and could be detonated to denv the enemy access.

#### **Great Moat**

The 16-ft (5-m) thick walls rise over a wide moat intended to slow the advance of invaders and expose them to deadly fire from the sentry boxes above.







# **ﷺ** Condado

The fast-moving metropolis of San Juan is at its most glamorous in Condado, a beachfront zone that extends east from the old town along miles of shorefront lined with condominiums, hotels, and casinos. Condado melds into two other beach neighborhoods. Ocean Park and Isla Verde, forming an upscale residential district. This bustling area, which occupies a slender isthmus wedaed between the Atlantic Ocean and Laguna del Condado, teems with Art Deco and modernist structures. This is the place to be on weekends when the young and young-at-heart flock to sun themselves by day and to party by night.



Avenida Ashford

- Be cautious where you swim. Many parts of the beaches are rocky, and some areas have dangerous undertows. Ask your hotel concierge for local conditions.
- When you want to splurge, dine at Tangerine (see p65) try the signature Coco-Nuts martini.
  - Map W1-X1

#### Top 10 Features

- Beaches
- 2 Avenida Ashford
- 3 Watersports
- 4 Laguna del Condado
- 5 Juan Bobo Statue
- 6 La Ventana al Mar
- 7 Art Deco Architecture
- 8 Fine Restaurants Ocean Park
- 10 Casinos



#### Beaches

Unfurling along more than 5 miles (8 km) of shorefront, the talcumwhite beaches of Condado draw locals on weekends to sunbathe, kite-surf, and mingle beneath the palms (above). Most of the beaches have food stalls.





#### Avenida Ashford

This major thoroughfare runs parallel to the shore and is San Juan's tourist strip. The road is lined with towering condominiums, hotels, restaurants, and upscale boutiques.

#### Watersports

The breezy beaches of Condado are ideal for watersports. Windsurfers (left) skim the waves here, kitesurfers perform aerial acrobatics, and parasailing (see pp36-7) is a fun way to get a bird's-eye view of the coast. Laguna del Condado is good for kayaking.

## Laguna del

Mangrove forests line the shores of this tidal saltwater lake inland of Condado. Each year, on June 23, the locals celebrate St. John, patron saint of the city, by plunging backward into the lake's waters 12 times for luck.



La Ventana al Mar Lawns, contemporary sculptures, and a fountain make this waterfront plaza an attractive setting for the free folkloric performances held here.



#### Art Deco Architecture

Art Deco flourished in San Juan from 1930 to 1950, and Condado boasts many fine architectural examples (above), especially along Avenidas Ashford and Magdalena.



Art Deco in Puerto Rico coincided with the great age of transport. and inspired local architects infused their buildings with slick, streamlined forms. Exteriors of most structures built between 1930 and 1950 feature distinctive Art Deco elements, such as rounded curves and horizontally banded parapets representing ships and trains moving through air.



#### Ocean Park

Some of the area's best beaches are found in this classy residential neighborhood. Favored by beach-going youngsters, Ocean Park is also the setting for some of the trendiest hotels.

#### Fine Restaurants

San Juan is lined with fine restaurants offering a variety of cuisines (left). Many of the city's best restaurants are in Condado and Isla Verde, where upscale hotels lead the way (see p65).

#### Casinos

Many deluxe hotels here have casinos, some of which are quite plush. Patrons, who must be at least 18 years old to enter, get dolled up in their *Miami Vice* best for a fun night out.



# **ो**○ El Yunque

The 44-sq mile (114-sq km) El Yunque National Forest, formerly the Caribbean National Forest, is the only tropical rain forest within the US national park system. The rain-sodden wilderness rises to an elevation of 3,533 ft (1,075 m) at its highest point, Cerro El Toro, and features various ecosystems, including mountain cloudforest and dwarf forest on the highest slopes. The park has miles of hiking trails and spectacular waterfalls plunging down steep ravines. The region offers hikers some of the best bird-watching and wildlife-viewing on the island.



La Mina Trail signage

- When picnicking, carry along your rain gear and use only designated sites. Avoid picnicking near forest streams due to the potential danger of flash floods.
- The picnic sites have barbecue pits but you'll need to bring your own charcoal and meat to grill.
  - Map M3
  - El Yungue National Forest: 787 888 1880: open 7:30am-6pm; www.fs.fed.us/r8/ el vunaue
  - · El Gran Portal Rain Forest Center: open 9am-4:30pm; adm \$4; \$2 for seniors; free for under-15s

#### Top 10 Features

- 1 El Gran Portal Rain Forest Center
- 2 Tropical Rain Forest
- 3 La Coca Waterfall
- 4 El Yungue Trail
- 5 Dwarf Forest
- 6 Sierra Palm Visitor Center
- 7 La Mina Trail
- 8 Birds
- 9 Picnics
- 10 Coquis

#### El Gran Portal Rain Forest Center The main visitor center

offers splendid interactive exhibits (below) on local geology, geography, and ecosystems. Pick up maps and literature on tropical forests here.



#### La Coca Waterfall

This is the first major attraction you come across in El Yungue. La Coca Waterfall (right) features a beautiful cascade tumbling 85 ft (26 m) onto boulder rocks. These can be slippery, so avoid the temptation to clamber.



#### Tropical Rain Forest Various types of

subtropical rain forest (main image) carpet the lower- and mid-level slopes of El Yungue, with trees such as mahogany towering up to 164 ft (50 m). Their spreading crowns form a dense, broad canopy.





#### El Yungue Trail

For the best views over the park (weather permitting), take this 2½-mile (4-km) trail (left) from the Palo Colorado Visitor Center, It climbs steeply through various ecosystems to El Yunque's summit, Cerro El Toro.



#### **Dwarf Forest** Found at elevations

above 3,280 ft (1,000 m), this elfin woodland is sodden by mists. The stunted trees rarely exceed 12 ft (3.5 m) in height.



#### Sierra Palm Visitor Center

This center displays a video introduction to the local ecosystems. Endemic Puerto Rican parrots are often seen outside the El Yunque Restaurant (above).

# A fabulous venue for bird-watchers (see p36), El Yunque is home to

Birds

many endemic bird species, including the endangered Puerto Rican parrot (right), the Puerto Rican lizard cuckoo, and the elusive elfin wood warbler.



These little frogs (below) are the national emblem and are named for their two-note chirp -

ko-KEE" heard here at niaht. Puerto Rico has 16 species (see p54).



Follow the river along this downhill trail from the Palo Colorado Visitor Center to reach La Mina waterfall. It is one-way, but links with other trails.

#### What's in a Name?

The region was originally called yuque, after the Taíno god, Yuquiyu. Spanish conquistadores confused this with vunaue, their word for anvil, and understandably so - the park's tallest peak, Cerro El Toro, is flat-topped and resembles an anvil when seen from a distance.

#### **Picnics**

Local families flock here on weekends and holidays to hike and picnic. Shaded benches. potable water, and rest rooms are located at the Palo Colorado and Sierra Palm Visitor Centers.



# Ð

# **10** Vieques

Vieques is the largest of the 24 isles and islets comprising the Spanish Virgin Islands, just off the east coast of Puerto Rico. Culturally and politically part of Puerto Rico, this tropical paradise moves to its own lackadaisical pace, drawing tourists seeking off-the-beaten-track charm. Hotels here are small-scale and trendy, and all-inclusive resorts are entirely absent. Vieques Wildlife Refuge offers nature-lovers plenty of thrills, not least as a nesting site for marine turtles. Much of the island is off-limits, following five decades in which it was a bombing range for the US Navy. However, its beaches are among the most gorgeous in Puerto Rico.



Laguna Kiani mangroves

- A great way to explore the island is by bicycle. Rent a bike from Vieques Adventure Company (see p105), or join a guided cycling tour.
- While exploring Isabel Segunda, break for lunch at Bravo Beach Hotel (bbh) for the best of fine dining with a view (see p99).
  - Map N4–R4
  - Vieques Art & History Museum: Calle Magnolia 471, Isabel Segunda: 787 741 1717; open 9:30am–5:30pm Wed–Sun
  - Vieques Wildlife
    Refuge: 787 741 2138;
    open 6am-dark; www.
    fws.gov/caribbean/
    refuges/vieques
    Siddhia Hutchinson
    Art Gallery: Calle 3
  - e Siddhia Hutchinson Art Gallery: Calle 3, Isabel Segunda: 787 741 8780; open 9am-3pm

#### Top 10 Features

- 1 Esperanza
- 2 Isabel Segunda
- 3 Fort Conde Mirasol and Vieques Art & History Museum
- Bahía de Fosforescente
- 5 Vieques Wildlife Refuge
- 6 Green Beach
- **7** Blue Beach
- Siddhia Hutchinson Art Gallery
  Scuba Diving
- 9 Scut
- 10 Laguna Kiani

#### Esperanza

This former sugar port, now a sleepy hamlet, over-looks a scenic bay that is popular with yachters (main image). Its scrub-covered, shorefront hills are home to several boutique hotels.



#### Fort Conde Mirasol and Vieques Art & History Museum

This hilltop fort, built in the 1840s, was the last Spanish fort constructed in the Americas. It now houses the Vieques Art & History Museum, which has displays from pre-Columbian times through the island's colonial years (right).



#### Isabel Segunda Most of the isle's

9,000 or so people live in this small town, which remains charmingly old world and has little traffic. The town's lighthouse (left), built in 1896, adds to its charm.







# 4 Bahía de Fosforescente

This bay (above) seems to come alive at night – bioluminescent microorganisms glow when the water is disturbed. Go on a kayak trip to see for yourself (see p110).



#### Vieques Wildlife Refuge

Covering 28 sq miles (72 sq km), this preserve protects beaches, coastal lagoons, mangrove wetlands, and upland semi-deciduous forests.



This strip of white sand fringes turquoise, coral-filled waters that are great for snorkeling and kayaking (below). Beware currents that can pull swimmers into the Pasaie de Viegues channel.



#### Blue Beach

Once a setting for the US Navy's amphibious assault manoeuvers, this stunning beach (below) is now entirely peaceful. Rent a kayak and row out to a serene cay.





#### Scuba Diving

Dive sites off the south shore include Blue Tank Reef, a 2-mile (3-km) coral reef in clear waters, and Las Tres Rocas, where the reef is packed with corals and sponges and inhabited by moray eels.

#### Siddhia Hutchinson Art Gallery

The studio-gallery (left) of local artist Siddhia Hutchinson is a good place to purchase prints, textiles, and ceramics inspired by the natural world of Puerto Rico.

#### Laguna Kiani

This wetland ecosystem comprises a large mangrove forest. Manatees (see p54) can sometimes be seen in the water here, and bulldog bats skim the surface for fish at night.

#### Red Flag Day

Viegues was used for decades by the US Navy for gunnery practice. On days when shooting was in progress, red flags were hoisted to warn locals that the beaches were off limits. The residents protested for years, and the disagreement came to a head in 1999 after a local guard was killed by an errant bomb. The bombardment ceased in 2003 when the navy pulled out of Vieques.





## □ Culebra

The second largest of the Spanish Virgin Islands, this somnolent crab-clawshaped island is renowned for its scintillating beaches, including indisputably Puerto Rico's finest: Playa Flamenco, a popular weekend getaway for locals from the main island, who arrive by ferry from Fajardo. The island is indented with pristine, sandy coves where marine turtles come ashore to lay eggs - an annual ritual that also occurs on the unpopulated outlying isles that make up much of Culebra National Wildlife Refuge. Culebra's many offshore coral reefs are a delight for snorkelers and divers to explore.



- The Dinghy Dock (787 742 0233) is a good place to mingle with locals and boaters over a cool beer and fresh. delicious seafood.
- Map Q3-R3
- Culebra National Wildlife Refuge: 787 742 0115; open 7am-4pm; www.fws.gov/caribbean/ refuges/culebra

#### Top 10 Features

- 1 Dewey
- 2 Plava Flamenco
- 3 Marine Turtles
- 4 Plava Soldado
- 5 Plava Carlos Rosario
- 6 Plava Brava
- 7 Culebra National Wildlife Refuae
- 8 Cavo Luis Peña
- 9 Culebrita
- 10 Bonefishina

#### Dewey

The island's only town is named for the US admiral who seized Culebra in 1898. Visitors - both male and female - are expected to wear a shirt while exploring the town. on pain of a fine.

#### Playa Flamenco

This broad sweep of pure-white sand draws day-trippers from the main island on weekends. The sensational beach is washed by powerful ocean waters good for surfing. World War II Sherman tanks (below) add interest.



#### Marine Turtles

Four species of marine turtles - green, hawksbill, leatherback, and loggerhead - crawl ashore to nest from April through August on the beaches, notably along the north shore and on Culebrita.







#### Playa Soldado

The coral reef at this rocky beach, a snorkeler's delight, is only 66 ft (20 m) from shore and 10 ft (3 m) beneath the calm surface (above).



Playa Flamenco
by a hiking Luis Peni.
trail, has a coral
reef within a few
feet of shore and
is popular with
yachters. Water-taxis
run here from Dewey.



#### Playa Brava

A remote beach accessible by dirt road from the southeast side of the island's airport, Angry Beach is named for the rough waves that pound ashore. The sands are protected as a marine turtle nesting site.



# Culebra National Wildlife Refuge

Covering a quarter of the island, this 245-sq mile (627-sq km) wildlife refuge protects breeding habitats of marine turtles, manatees (above), and avian species, such as red-billed tropic birds.



#### Cayo Luis Peña

A craggy coral cay, Cayo Luis Peña is an important habitat for seabirds, including red-billed tropic birds. It is enclosed by a fringing reef, with sheltered waters that are excellent for snorkeling.

#### Bonefishing

The reef-protected, crystal-clear, sand-bottomed shallows off Culebra are an angler's delight. Silvery, well-camouflaged bonefish hook easily, but once caught on the line, put up a fight to remember.

#### Culebrita

This tiny uninhabited isle, half-a-mile (1 km) east of Culebra, has beautiful beaches shelving into electric-blue waters. It is perfect for picnicking and snorkeling. Watertaxis (below) will ferry you from Dewey.



#### Leatherback Turtles

The critically endangered leatherback turtle is found in all the world's oceans, and travels great distances using its thick laver of fat for insulation in cold waters. Unlike other turtle species, it has no external skeleton or shell. Its streamlined body is covered by a leathery skin, hence the name. Females lay their eggs on tropical beaches, like those of Puerto Rico.





# Parque de las Cavernas del Río Camuy

This park comprises part of the world's third-largest cave system, Cavernas del Río Camuv, which has more than 220 underground caverns. One of the chambers is so large, it could swallow a 30-story building. Spotlights illuminate fantastic stalactites, stalagmites, and other dripstone formations, some of which are etched with pre-Columbian Taino motifs. Bats flit about overhead, tarantulas crawl underfoot, and a blind endemic fish species swims in the underground river, Río Camuy. These caves were only discovered in the 1950s and are today under the care of Puerto Rico's Compañia de Paraues Nacionales.



- The walkways can get slippery, so wear comfortable shoes with good grip. A sweater or light jacket can come in handy against the chill of the caverns.
- The visitor center has a snack bar and the gift shop sells snacks. A campsite in the park has toilets and showers.
  - Map D3
  - Carretera 129 Km 20. Camuv
  - 787 898 3100
  - Open 8am-3pm Wed-Sun
  - Adm \$12 for adults: \$7 for children (4-12 years)

#### Top 10 Features

- 1 Cueva Clara de Enpalma
- 2 Taíno Pictographs
- 3 Dripstone Formations
- 4 Trollev Ride
- 5 Tres Pueblo Sinkhole
- 6 Bats
- 7 Río Camuv
- 8 Tarantulas
- 9 Cueva Catedral
- 10 Visitor Center

#### Cueva Clara de Enpalma

This massive cavern soars 170 ft (52 m) high and extends lengthways for more than 1.970 ft (600 m) to a vast sinkhole - the Sumidero Enpalma (below). Concrete paths snake along the cavern's floor, providing a fascinating loop trail.



#### Taíno Pictographs

Ancient indigenous people daubed symbolic spiritual figures onto the cave walls using mixtures of charcoal, bat droppings. and animal fat. These have survived millennia thanks to the natural humidity and coolness of the caverns.



#### Dripstone **Formations**

Many of the stalactites (right), stalagmites, and other calcite formations in the caves resemble familiar shapes, such as animals and church organs. Visitors will have fun identifying the forms, some of which are floodlit.





Trolley Ride

Your visit begins with a ride in a trolley (above) that snakes downhill past bamboo and banana trees to the cave entrance. The return journey passes by the Tres Pueblo Sinkhole.



This massive depression (main image) plunges 400 ft (120 m) and was formed when the ceiling of an underground cavern collapsed. The Río Camuy at its base can be seen emerging from one cavern and entering another.

#### Bats

More than 100,000 bats roost in the caves, where they cling to rooftop crevices by day, before swarming out in hordes at dusk to forage for insects.

#### Río Camuy

This river weaves its way through the cave system. It has been carving out the subterranean landscape for millions of years, assisted by rainwater that seeps into the limestone, weakening the structural joints (below).





#### Tarantulas

These huge, hairy, long-legged spiders are numerous in the cool, damp interior of the caves. They play an important part in the local ecology and are harmless unless provoked.

#### Visitor Center

Information panels are on display in the timberand-fieldstone visitor center. A short film on the cavern system and its formation is shown prior to the guided tour.



This cavern (below) contains more than 40 pre-Columbian pictographs. Reaching the entrance requires a rappel down a rock wall and should be arranged with local tour operators.



#### **Sacred Caverns**

The Taino never lived in caves, which they considered sacred portals to the spirit world. They drew pictures of fearsome gods to guard the entrances, and only highranking community figures, like shamans. were allowed to enter. These people believed that their ancestral spirits lived in caves and only emerged at night to eat fruits. Legend has it that the spirits were so occupied in gorging themselves that they were still outside the caves when the sun came up, turning them into human beings.



# Centro Ceremonial Indígena de Tibes

This archaeological site in the hills on the northern outskirts of Ponce is the most important pre-Columbian site in Puerto Rico. Remarkably, it was only unearthed in 1975, when devastating floods exposed extensive Taino ruins that notably include bateyes (ball courts), burial grounds, and granite boulders etched with petroglyphs. The ruins date back about 2,000 years and form the only known site also occupied by the Janeris – a pre-Taino tribe about which little is known, except that they were overrun by the Taino (see p30) in around AD 1000. The site is still being excavated.



Main entrance of the park

- Be sure to make a reservation before you visit the park, as tours often sell out and you cannot explore the site unaccompanied.
- A small café here serves snacks. There are also picnic benches by the river, so consider bringing vour own lunch to enjoy under the shade trees.
  - Map F5
  - Carretera 503 Km 2.8
  - 787 840 2255 • Open 9am-4pm
  - Tue-Sun
  - Adm \$3
  - · Visits are by guided tour only; reservations are recommended.

#### Top 10 Features

- 1 Cemí
- Petroglyphs
- Bateves
- 4 Museum
- 5 Guided Tour
- 6 Ceramics
- 7 Replica Village B Botanical Garden
- 9 Star-Shaped Plaza
- 10 Cemetery

#### Cemí

These sacred efficies of Taíno gods (below), in the form of wooden and stone statuettes, were believed to be empowered. Cemí were created and worshipped by the Taino to bless the land with good harvests, and its people with fertility and health.



#### Petroglyphs

The Taino etched large rocks here with depictions of spiritual figures, including one of a bat - the Taíno messenger of death. Many of the rocks are believed to have been transported from far away.



#### **Bateves**

These plazas of paved stone (right) were used for ball games and ceremonial dances. Tibes has 12 bateves - each is about the size of a basketball court and is ringed by large boulders.









Museum The small onsite museum's exhibits (right) include axeheads, pottery, cemí, and even a skeleton, all of which were excavated here. A 30-minute video helps put the displays in perspective.

**Guided Tour** A 90-minute auided tour takes you through subtropical forest. a replica village. and the bateves, as the guide explains aspects of indigenous life. Re-enactments



Ceramics

Hundreds of interesting Igneri and Taíno ceramics have been unearthed here. including pots (below), cemi, and headless figures with their hands tied behind their backs. suggesting execution.



Replica Village

A reconstruction of a vucaveque (Taíno village) (main image) features a rectangular caney (the village chief's house) and circular, thatched bohios (huts that were used by the villagers). These help visitors understand the Taíno way of life.

#### **Ball Games**

The Taino played violent ritual ball games in which competing teams could use any part of their body, except their hands. The balls were solid and players wore protective pads. The games were played for sport as well as for diversion, religious purposes, and even to make judicial decisions, including whether prisoners of war should be freed or killed.





#### Star-Shaped Plaza

One of the bateyes is, as its name implies, shaped like a star. It is thought to have been used as an astronomical compass, with stones laid in the form of triangles corresponding to cardinal points in the universe.

#### **Botanical** Garden

Tibes features a garden of plants and trees that were used by the Taíno. These include yucca, tobacco, and corn, as well as the local guanábana, higüero, and calabash, a large gourd (left).

#### Cemetery

The main batey was built atop a cemetery, where 186 skeletons from both the laneri and Taino cultures were found. Most were curled into a fetal position. in the belief that they would be reborn.



## No San Germán

This quaint hillside town, known locally as "Ciudad de las Lomas" (City of the Hills), was founded in 1573 and boasts the island's most intact colonial core outside Old San Juan. Its leafy plazas are surrounded by exquisite colonial buildings in eclectic architectural styles – reminders of the wealth generated by the 19th-century coffee boom. In all, the 36-acre (15-ha) historic core has 249 buildings listed on the National Register of Historic Places, including a 400-year-old church, Iglesia Porta Coeli, containing the nation's most important religious art museum. The town is named after Germaine de Foix, the second wife of King Ferdinand of Spain.



Casa Acosta y Forés

- Wear good walking shoes and carry water - the town is hilly and exploring the streets can be very hard work.
- The town's Mike's Steak House (see p79) is a good place to dine on some excellent chargrilled steak and seafood.
  - Map C5
  - San Germán Tourism and Culture Office: Interamerican University Avenue: 787 892 3790: open 8am-4pm Mon-Fri
  - · Casa Morales: Calle Ramos 38
  - Casa Lola Rodríguez de Tió: Calle Dr Santiago
  - Iglesia de San Germán de Auxerre: Plaza Francisco Mariano Quiñones: 787 892 1027
  - · Casa Acosta y Forés: Calle Dr Santiago Veve 70
  - Casa Juan Ortíz Perichi: Calle Luna 94

#### Top 10 Features

- 1 Plaza Santo Domingo
- 2 Iglesia Porta Coeli
- 3 Porta Coeli Religious Art Museum
- 4 Casa Morales
- 5 Plaza Francisco Mariano Quiñones
- 6 Casa Lola Rodríguez de Tió
- 7 Iglesia de San Germán de Auxerre
- 8 Evening Paseo
- Casa Acosta v Forés
- 10 Casa Juan Ortíz Perichi




#### Iglesia Porta Coeli

The simple Spanishmission style "Heaven's Gate" church (above) dates from 1606 and stands atop a stepped, red-bricked pedestal. Originally a monastery, it was fortified to guard against pirates.

#### Porta Coeli Religious Art Museum

The Museo de Arte Religioso. within the Iglesia Porta Coeli, exhibits religious statuary, precious paintings (right), and the nation's largest collection of santos (statues of saints) (see p33).



#### Plaza Santo Domingo

The elongated Plaza Santo Domingo, once a marketplace, is paved with red brick and lined with historic buildings and attractively restored. Victorian-inspired. 19th-century mansions.



#### G

#### Casa Morales

The Victorian-inspired photogenic Casa Morales (main image), a private residence built in 1898, stands on a corner of Plaza Santo Domingo. Its design reflects the US influence on the island.

## Plaza Francisco Mariano

This oblong square, a popular spot for locals to gather and gossip, features topiary and is graced by wrought-iron benches and an 18th-century church.



#### Casa Lola Rodríguez de Tió

Built in the 17th century, this mansion was occupied by family members of explorer Ponce de León (see p30), and by patriot-poet Lola Rodríguez de Tió (1843–1924), who designed the Puerto Rican flag.

#### Iglesia de San Germán de Auxerre

This Neo-Classical church, which rises over Plaza Francisco Mariano Quiñones, was completed in 1848. It boasts an impressive crystal chandelier (below) and trompe l'oeil.



# The character of the ch

#### Evening Paseo

Locals gather at dusk to promenade along the town's twin plazas, both of which have cobblestone streets and shady trees that lend San Germán a romantic yesteryear air.

#### Casa Acosta y Forés

Considered one of the most beautiful homes in Puerto Rico, this mansion exemplifies the island's Art Nouveau architecture era with its Victorianinspired elements.

#### **Pirate Past**

Supposedly, many of San Germán's wealthy inhabitants derived their income as pirates, or as wreckers who lured ships onto the rocks, although this is more apocryphal than fact. The township was founded in 1511 at the mouth of the Río Guaorabo, but attacks by French corsairs in 1528, 1538, and 1554 forced the residents to re-establish their town at the present site.



Casa Juan Ortíz Perichi

Built in 1920, this home, which is one block south of Plaza Santo Domingo, is a classic example of ornamental architecture and features elegantly curved balconies and a pitched roof (above).



# Museo de Arte de Ponce

The superb exhibits at this world-class museum range from works by Goya, Rubens, Van Dyck, and Rodin to avant-garde Puerto Rican artists and span Western art from the Middle Ages to the 19th century. The permanent collection comprises more than 4,000 paintings, sculptures, and works on paper. Much of it was amassed over four decades, beginning in 1957, by Don Luis A. Ferré, former governor and patron of the arts. The museum. which boasts 30 galleries, also features temporary exhibitions and works on loan. Following a two-year, multi-million-dollar renovation that doubled the capacity of the building, the museum reopened in 2010.



Charles Frederick Ulrich's The Glass Blowers

- (3) Kids in tow? Special family tours and workshops are held most Saturdays these are a great way to foster art appreciation in children.
- No food or drink is allowed on the premises, but there is a restaurant and cyber café (see website for details).
  - Map F5
  - Av Las Américas 2325
  - 787 848 0505
  - Open 10am-6pm Wed-Mon
  - Adm \$5
  - www.museoarte ponce.ora
  - Guided tours 11am and noon daily or by appointment; audio guides are also available.

#### Top 10 Features

- 1 The Building
- 2 Vestibule
- 3 Temporary Exhibits
- 4 The Pre-Raphaelites
- 5 Flaming June
- 6 Puerto Rican Art
- 7 Italian Art
- 8 North American Art
- 9 Sculptures
- 10 Permanent Collection Storage Space

#### The Building

Completed in 1965, the Museo de Arte de Ponce is housed in a two-story modernist structure designed by Edward Durell Stone. It has hexagonal galleries with ceilings of hexagonal skylights.

#### Vestibule

The museum's lobby features a glass entrance and a light-filled circular atrium. The upper level is accessed by two sweeping staircases (below). The centerpiece is an eye-catching sculpture by Rodin.





#### Temporary **Exhibits**

The museum shows an active calendar of exhibitions featuring European Old Masters and international contemporary art. These have included an

exhibition on muralist Diego Rivera (1886-1957), as well as The Age of Rodin and The Santos Tradition in Puerto Rican, which displayed wooden saints (see p47) - the hallmark of Puerto Rican popular art.

#### The Pre-Raphaelites

The paintings in the Pre-Raphaelite gallery are superb examples of this British school. Among them are Edward Burne-Jones's masterpiece, The Last Sleep of Arthur in Avalon, and works by Dante Gabriel Rossetti and



# Puerto Rican

Puerto Rico's finest artists, such as José Campeche and Francisco Oller, are well represented in works spanning the 18th century to the present day.

#### Flaming June

The museum's sensual showpiece (above), Flaming June is Lord Frederic Leighton's Classicist-inspired, Victorian-era masterpiece of a damsel in a flaming orange robe languorously basking in the Mediterranean sun.



#### | Italian Art

The Italian masters are found on the first and second floors of the main building. They focus on the Baroque period, with a fine collection of Florentine School pieces by Bernardo Strozzi (above), Francesco Furini, and Luca Giordano.

# North American Art Frederic Edwin Church's Morning in the Tropics (1872) and The Glass Blowers (1883) by Charles Frederick Ulrich are highlights of this collection, which also includes pieces by George Inness.

#### Sculptures

Only a fraction of the museum's 800-plus sculptures (left) are currently displayed, including a magnificent collection of works by Auguste Rodin (1840–1917). His notable piece, Apollo Crushing the Serpent, was acquired by the museum in 1962.

#### Edward Durell Stone

A renowned American architect, Stone (1902-78) was an early exponent of modernism and later of the postmodernist style. His first major commission was the lobby and grand ballroom of the Waldorf-Astoria hotel in New York City, where he also designed Radio City Music Hall and the Museum of Modern Art. Stone is also acclaimed for Washington, D.C.'s Kennedy Center for the Performing Arts.

#### Permanent Collection Storage Space

Situated in the annex, this storage space is open to the public. It offers visitors the opportunity to view artworks from the permanent collection that are not officially on display.









A depiction of the Haitian rebellion

# Moments in History

#### First Settlers

It is thought that Puerto Rico's earliest settlers may have arrived from Florida about 5,000 years ago. These hunter-gatherers were later displaced by the Igneris, an Arawak tribe from the Orinoco basin of South America.

#### Taíno Arrival

After a long migration up the Caribbean chain, the Taíno people arrived on the island, which they called Borinquen, in around 500 BC. This peaceful society lived on fishing and farming, worshipped gods of nature, and lived in villages led by chieftains.

#### Columbus' Arrival

The Genovese explorer first set foot on the island during his second voyage in 1493, and christened it San Juan Bautista. His discovery led to Spanish rule of the island and the rapid enslavement of the Taíno. By 1521, the island had been renamed Puerto Rico – Rich Port – by conquistador Ponce de León.



A mural depicting Columbus' arrival in Puerto Rico

#### San Juan Founded

In 1521 the first Spanish settlement, Caparra, was abandoned and Ponce de León established a new town on a peninsula that protected a huge bay. San Juan was constantly under pirate raids and was briefly occupied by English forces in 1598. Fortifications were added to safeguard the port.

#### Haitian Rebellion

A slave rebellion in Haiti in 1791 led to the demise of the island's French sugar trade. Fears of a similar uprising in Puerto Rico prompted Spain to loosen the island's restrictive trade laws, resulting in an economic boom as US investors poured money into the sugar industry.

#### El Grito de Lares

The criollo (island born) craved independence from Spain, but nationalist aspirations were brutally suppressed. Independentistas launched "The Cry of Lares" (see p68) in September 1869,

which resulted in liberal reforms.

# The Fight for Autonomy

In 1895 Puerto Rican exiles allied with Cuban nationalists during Cuba's second war of independence from Spain. A liberal government took over in Spain and



Fiftieth anniversary as a US Commonwealth

Luis Muñoz Rivera petitioned for Puerto Rican autonomy. On July 17, 1898 an independent legislature convened.

#### US Take-Over

Covetous of Spain's colonies, the US found a pretext to declare war on the country on April 25, 1898. San Juan was bombarded by US warships and marines landed at Guánica. Spain sued for peace and the US took control of Puerto Rico

#### Citizenship Granted

US investors poured money into Puerto Rico, which was ruled by governors imposed by Washington. Although Puerto Ricans were granted US citizenship in 1917, self-government was denied, spawning a nationalist movement that culminated in an assassination attempt in 1950 against President Truman.

#### Commonwealth Status

On July 25, 1952, the island became the Commonwealth of Puerto Rico, with its own anthem, flag, and judiciary. Islanders, however, could still not vote for the US president. The economy subsequently witnessed a boomand-bust cycle and the island became dependent on federal subsidies and US investments.

#### Top 10 Famous Puerto Ricans

#### Luis Muñoz Rivera (1859–1916)

Poet and political activist who was instrumental in gaining autonomy for Puerto Rico.

#### Luis Muñoz Marín (1898–1980)

The first democratically elected governor of Puerto Rico and considered the "Father of Modern Puerto Rico."

#### Raúl Juliá (1940-94)

Award-winning actor bestknown for his roles in the hits Addams Family and Kiss of the Spider Woman.

#### Eugenio María de Hostos (1839-1903)

Liberal lawyer and independence activist who helped establish Puerto Rico's education system.

#### Jimmy Smits (b. 1955)

New York-born actor who starred in *Star Wars, Miami Vice*, and *L.A. Law*.

# Ramón Power y Giralt (1775–1813)

An admiral in the Spanish navy who represented Puerto Rico in the Spanish Cortes.

#### Geraldo Rivera (b. 1943)

Attorney, television reporter, and host of *The Geraldo Rivera Show*.

#### Wilfred Benítez (b. 1958)

Boxer who won world championships in three separate weight divisions.

#### Jennifer López (b. 1969)

Singer and actress born in New York (see p34).

#### Juan 'Chi Chi' Rodríguez (b. 1935)

Professional golfer who was inducted into the World Golf Hall of Fame.





Left Interior of the Porta Coeli Religious Art Museum Right Museo de las Américas' facade

#### Museums

#### Instituto de Cultura Puertorriqueña

The headquarters of the nation's main cultural organization is in an imposing 19th-century Neo-Classical building. Its galleries display exhibits on geology, pre-Columbian relics and religious icons, colonial miscellany, and contemporary art (see p9).

Museo Pablo Casals Casals (see p34), the Spanish cellist who lived his last 15 years in San Juan, is honored in this 18th-century town house on Plaza San José. Exhibits include his cello and original manuscripts (see p62).

this plant of the property of

Casals' cello at Museo Pablo Casals

artists from the 16th century onward. A sculpture garden features avant-garde works (see pp60–61).

Museo de San Juan
Art and artifacts tracing
the city's history are displayed in
this former colonial-era market-

place. Audio-visual exhibits provide a lively overview of the past. ® Map U5 • Calle Norzagaray 150, San Juan • 787 724 1875 • Open 9am-4pm Tue-Fri, 10am-4pm Sat-Sun • Adm

#### Museo de las Américas

This museum, in the former Spanish military headquarters, celebrates the many cultures of the Americas. Its display of

Latin American folk art and religious icons includes a collection of santos (see p47).

Map T5 • Cuartel de Ballajá, Calle
Norzagaray, San Juan • 787 724 5052

• Open 10am-4pm Tue-Sun

# Museo de Arte de Ponce

Works by Dutch, English, French, and Italian masters, North American artists, and Puerto Rico's foremost painters are housed in this art museum, itself an architectural masterpiece, designed by modernist Edward Durell Stone (see pp26–7).

#### Museo de Arte de Puerto Rico

Housed in a former Neo-Classical hospital and adjoining modernist structure, this museum showcases works by Puerto Rico's foremost



Elegant staircases in the Museo de Arte de Puerto Rico

#### Vieques Art & History Museum

This thoughtfully put-together museum traces Vieques' past and has fine exhibits on the clash of the Spanish and Taíno cultures, as well as antique weaponry. It also offers profiles of local flora and fauna (see p16).

# Angel Ramos Foundation Visitor Center

Making sense of the Arecibo observatory is made easy at this superb facility, which has educational panels, audio-visual displays, and interactive exhibits on atmospheric science, astronomy, and the operation of the radio telescope (see p67).



Museo de la História de Ponce

# Museo de la História de Ponce

The ten galleries in this Moorishinspired mansion with a modern annex explore the city's past and current daily life. Oddities include a marble bathtub once owned by Samuel Morse, inventor of the Morse code (see p86).

# Porta Coeli Religious Art Museum

A wealth of religious icons, from precious 18th- and 19th-century paintings and sculptures to the island's foremost collection of santos (see p47), are displayed in Puerto Rico's oldest chapel.

Map C5 • Plaza Santo Domingo, San Germán • 787 892 5845 • Open 8:30am—4:30am Wed-Sun • Adm

#### Top 10 Taíno Cultural Sights

#### Parque Ceremonial Indígena Caguana

A ceremonial site with ten bateyes and impressive petroglyphs (see p68).

#### Centro Ceremonial Indígena de Tibes

The most extensive site in Puerto Rico, with a recreated Taíno village (see pp22–3).

#### Vieques Art & History Museum

Displays pre-Columbian artifacts and explores the Spanish decimation of local culture (see p16).

#### La Cueva del Indio

This group of rocks forming grottoes features more than 200 petroglyphs.

© Map M4 • Las Piedras • 787 733 2160 ext. 2474 • Guided tours: 8am-4pm Mon-Fri

#### Instituto de Cultura Puertorriqueña

A gallery here displays Taíno relics excavated from sites around the island (see p9).

#### Museo de las Américas

Exhibits of pre-Columbian culture from throughout the Americas, including dug-out canoes (see opposite).

#### Petroalyphs

Symbols of *cemi* and other spiritual figures carved into rocks all over Puerto Rico.

#### Re-Enactments

Indigenous life is reenacted at a replica Taíno village at Tibes (see p23).

#### Jácana

This site near Ponce has many bateyes that await excavation. 

Map F5

#### Museo Indígena Cemí

A collection of *cemí* and petroglyphs, which can also be seen in situ nearby (see p92).





Left José Feliciano performing Right Pablo Casals

# Musicians

Pablo Casals (1876–1973)
Spanish-born Casals began playing musical instruments at the age of four. He made his debut at Carnegie Hall in 1904 and thereafter built a reputation as the world's premier cellist. He settled in Puerto Rico in 1956, where he later established the annual Casals Festival (see p42).

Santos Colón (1922–98)
This salsa singer, also known as "Santito," produced many popular albums. He also performed with Tito Puente's orchestra, with whom he contributed the easily recognizable "Aha! Aha!" in the original version of the song Oye Como Va. Colón is best known for his haunting bolero songs and Spanish interpretations of English-language classics.

Tito Puente (1923–2000)
Born in New York to Puerto
Rican parents, Ernesto Antonio
Puente studied at the Julliard
School of Music after serving in
the US Navy during World War II.
He helped popularize mambo,
and later, salsa, and earned
the nickname "King of Latin
Music" for his sensuous, fastpaced mambo and Latin-jazz
compositions. He won five
Grammy Awards.

José Feliciano (b. 1945)
Feliciano, a blind guitarist
from Lares, began performing
professionally at 17. He had huge
hits with bolero and folk-pop-soul

albums, and in 1969 won Grammy Awards for Best New Artist of the Year and for Best Pop Song of the Year. His most famous album is Feliz Navidad.

Jennifer Lopez (b. 1969)
This multi-talented
entertainer, nicknamed J.Lo,
enjoys great success as a singer,
song-writer, and actress. She has
sold more than 50 million albums
worldwide and has her own perfume brand and fashion line. She
is married to Marc Anthony.

Marc Anthony (b. 1968)
A singer-songwriter and actor, Marc Anthony has crossover success in both English and Spanish markets for his salsa and Latin-pop renditions. He started as a back-up singer and released his first album in 1993. Anthony married Jennifer Lopez in 2004.



Jennifer Lopez and husband Marc Anthony



Ricky Martin

# Ricky Martin (b. 1971)

Morales, this Latin pop singer rose to fame as a member of the boy band Menudo. Since going solo in 1991, he has had more than 20 top-ten singles.

#### Tito Rodríguez (1923-73)

Rodríguez, a singer-songwriter born in Santurce, formed his own band in the 1940s, studied at the Julliard School in New York, and later earned the nickname "El Inolvidable" (The Unforgettable) for his version of a Cuban song with that name. His mambo renditions were huge successes in the 1950s.

# Maxwell (b. 1973)

This R & B artist, christened Gerard Maxwell Menard, rose to fame playing the New York club scene. His single, Fortunate, was the top-selling US R & B song of 1999. He has been nominated for five Grammy Awards.

# Tony Orlando (b. 1944)

Raised in New York by a Puerto Rican mother and Greek father, Orlando formed the band Dawn, known for such 1970s hits as *Knock Three Times*. He later hosted television's first multiethnic variety show.

# Top 10 Beauty Queens

#### Marisol Malaret (b. 1949)

After winning the Miss Puerto Rico and Miss Universe 1970 titles, Malaret became a TV host.

#### Wilnelia Merced (b. 1959)

Winner of the Miss World 1975 title, Merced married TV entertainer Bruce Forsythe.

# Deborah Carthy-Deu (b. 1966)

This ballerina became Miss Puerto Rico 1985 and was then crowned Miss Universe.

#### Laurie Tamara Simpson (b. 1967)

This blonde Miss Puerto Rico 1987 later won the Miss International title.

#### Dayanara Torres (b. 1974)

Torres won the Miss Universe title in 1993 and later married Marc Anthony.

# Denise Quiñones (b. 1980)

In 2001, Quiñones became the fourth Puerto Rican winner of the Miss Universe title.

#### Susie Castillo (b. 1980)

A teen model, Castillo held the Miss USA 2003 title and has been an MTV host.

#### Cynthia Olavarria (b. 1982)

Olavarria won her first beauty title at 11 and was crowned Miss Puerto Rico in 2004.

#### Ingrid Marie Rivera (b. 1983)

Placed third in the 2005 Miss World contest, Rivera was Miss Puerto Rico in 2008.

#### Zuleyka Rivera (b. 1987)

This actress won the Miss Puerto Rico and Miss Universe titles in 2006.









Left Swimming at Playa Flamenco Center Bird-watching Right A golf course on the west coast

# **Outdoor Activities**

Cvclina Although heavy traffic makes cycling unsafe in most urban areas on the island, the countryside is less intimidating and offers the reward of spectacular scenery. Bikes can be hired from specialist tour operators, who also help plan exciting excursions. Not Dog Cycling, San Juan: 787 791 0776: www.hotdoa cvclina.com • Rent the Bicvcle.

Old San Juan: 787 602 9696 Sport Fishing

Anglers rave about the quality of deep-sea fishing off Puerto Rico, where tuna, wahoo, and white and blue marlin are among the prize catches. Fishing charters are offered from most seafront towns. Fly-fishing for bass, bonefish, and tarpon is also popular - a license is required (see p110).



Windsurfing and parasailing

# Scuba Diving

Healthy coral reefs ring the island and the Puerto Rico Trench off the south coast offers fantastic wall dives. Viegues and Culebra are also popular and have plane- and shipwrecks for divers to explore. Diving is possible year-round many resorts and dive operators offer training

courses (see p110).

Golfing

Puerto Rico is a worldclass golf destination with more than 23 courses designed by celebrity golfers. Most are ocean-front courses associated with large resort hotels, although

Exploring on a bike

Surfing

Surf aficionados proclaim Rincón to be one of the world's finest surf spots, with waves topping 33 ft (10 m) in winter (see p110). Aguadilla (see p78) and Playa de Jobos (see p68) also offer superb surfing, while the beaches of Dorado (see p67) and Luquillo (see p96) are good for beginners.

all are also open for public play.

# Swimming

Many of Puerto Rico's beautiful beaches (see pp38-9) are protected from rough waves by coral reefs, but strong undertows are potential dangers. It is wise to check the swimming conditions with the locals before you step into the waters.



Hiking through Bosque Estatal de Guánica

Hiking
Puerto Rico's mountainous interior is ideal hiking terrain, with El Yunque (see pp14–15), which boasts a variety of trails, being the most popular place. Bosque Estatal de Guánica (see p83) offers relatively flat trails that are good for beginners.

Parasailing

Popular at the north-coast resorts, parasailing involves attaching yourself to a harness and giant kite. You are then towed by a speedboat and rise upward, gaining an exhilarating bird's-eye view of the coastline.

**Bird-Watching** 

With 350 bird species, the island brings bird-watchers flocking. Spotting birds in the island's national parks and preserves is easy, especially with an experienced guide close at hand (see p110).

Spelunking

The island is riddled with caverns, and spelunking (caving) is a popular activity. Some caves require rappel access and many are prone to flash flooding, so explore with a reputed adventure company. 

\*\*Aventuras Tierra Adentro: 787 766 0470; www.aventuraspr.com\*\*

• Rocaliza Adventure Tour Company: 787 268 0101; www.rocaliza.com

# Top 10 Nature Trails

#### Bosque Estatal Cambalache

A hiker's delight with eight trails, a bike trail, and camping facilities (see p69).

# Bosque Estatal de Guajataca

Twenty-five miles (40 km) of trails through dramatic karst landscapes (see pp68–9).

#### Kayak Trail

A kayak trail that penetrates the mangrove-lined estuaries of Bahía de Jobos preserve.

#### Bosque Estatal de Guánica

A dry forest with 36 miles (58 km) of trails through four ecosystems (see p83).

#### **El Yunque Trail**

A climb from Palo Colorado Visitor Center to El Yunque's summit (see p15).

#### Paseo Piñones Recreational Trail

A paved coastal trail for walkers, bicyclists, and roller-skaters. 

Map L2

#### Playa Carlos Rosario Trail

A short trail leading over an isthmus separating Playa Flamenco and Playa Carlos Rosario. 

\*\*Map Q3\*\*

#### Culebra National Wildlife Refuge

A trail with boulders studding dry forest and leading to Playa Resaca (see p19).

#### Bosque Estatal Toro Negro

The island's highest peak, with trails surrounded by dense vegetation (see p90).

#### Cerro de Punta

A steep hike leading to the summit of Puerto Rico's highest peak (see p90).









Left A parasailer at Playa Ocean Park Center Picnic area on Blue Beach Right Playa de Jobos

# **剤O Beaches**

# Playa Ocean Park

Fronting the upscale neighborhood of Ocean Park (see pp12–13), this is the preferred beach for the city's youth, who gather here on weekends to mingle and party. Beach volleyball is popular, as is parasailing (see p36). Many of the area's middle-class mansions have now been turned into guesthouses for beachloving vacationers. 

Map X1

# Playa Isla Verde

This beach, to the east of Condado and Ocean Park, was named "Green Island Beach" for an uninhabited isle just offshore. Lined with trendy hotels, casinos, restaurants, and nightclubs, it is the most glamorous beach in San Juan. El San Juan Hotel & Casino (see p114) here is a destination in its own right (see p62).

# Green Beach

At the western extreme of Vieques, this lovely beach offers fabulous views across the Pasaje de Vieques to the main island. Snorkeling is superb in the shallow water, but avoid the northern end, which has strong currents. Avoid the beach entirely around dusk, when thousands of no-see-ums (see p109) are prevalent (see p17).

## Playa de Jobos

This dazzling beach, west of Isabela, is hemmed by limestone headlands that channel the Atlantic waves onto the shore. Several modest hotels and simple seafood restaurants cater to surfers here. The eastern headland has a blowhole – El Pozo de Jacinto – and is a spectacular vantage point for watching surfers, but be cautious when stepping over the jagged rocks. § Map C1

## Blue Beach

For four decades, this sensational beach on the south coast of Vieques was used by the US Navy for amphibious

assault training. Curving around Bahía de la Chiva (Goat Bay), the lovely stretch of sand is backed by sea-grapes and cooled by strong winds that can pump high surf ashore at the west end. The rest of the bay is usually calm and good for kayaking. The waters around Isla Chiva, just offshore, offer fabulous snorkeling (see p17).



Serene Green Beach





This beach, which stretches for more than a mile (2 km), is considered to be the most beautiful in Puerto Rico. Its pure-white sands melt into vivid blue waters that are good for surfing on windy days. It has campsites, bathrooms, and picnic facilities under shade tree

bathrooms, and picnic facilities under shade trees. World War II Sherman tanks, once used for target practice, stud the sands. The beach is a mere 2-minute taxi ride from the airport or 5 minutes from the ferry dock (see p18).



Brightly colored fishing boats are often drawn up on the sands of Playa Barrero, where fishermen repair their nets beneath trees. In winter, whales can often be seen close to the shore. Playa Barrero's westfacing position makes it one of the best places on the island from which to enjoy fiery sunsets. 

Map A3

# Playa Dorado

This beach is named for its golden sands, most of which are taken up by resorts, such as the colorful Embassy Suites Dorado del Mar (see p116). The palm-shaded sands extend west



Playa Flamenco, with its clear turquoise water

to the popular Balneario Cerro Gordo beach (see p70), which has bathrooms and showers. © Map H2

## Plava El Combate


This beach can get crowded with Puerto Rican families on weekends and public holidays, when many arrive on speedboats and jetskis, but the beach is long enough that you can escape the crowds. Salt pans (salinas) inland offer excellent bird-watching if you tire of the beach (see p78).

# Playa Piñones

Only a few miles east of the capital, this sweeping stretch of golden coastline can be reached by a walking and cycling track – a quicker route than the traffic-clogged coastal road on weekends. Food shacks on the beach serve interesting dishes such as fried yucca stuffed with crab, and watersports are available (see p95).











Left Veilgantes at Loiza Carnaval Right A Casals Festival performance

# Festivals and Holidays

## Ventana al Jazz


On the last Sunday of each month. La Ventana al Mar in Condado (see p13) becomes a venue for jazz music thanks to these concerts. Bring your own chairs, blankets, and refreshments. & Last Sun of month

## San Sebastian Street Festival

Puerto Ricans dressed in multihorned devil masks and colorful costumes take to the streets for this exuberant parade in Old San Juan, After dusk, musicians perform and DJs spin merengue and salsa tunes, turning the streets into a riot of sound and motion. S Jan; dates vary

## Puerto Rico Heineken Jazz Festival

This week-long festival is one of the Caribbean's top jazz events and attracts thousands of visitors and locals alike, as Puerto Rican and big-name international jazz



artists perform at various venues in San Juan. @ Mav-Jun

## Casals Festival

Noted cellist Pablo Casals (see p34) founded this festival in 1957 to bring the world's best performers and guest conductors to Puerto Rico. Performances are usually hosted at the Centro de Bellas Artes Luis A. Ferré. @ Feb-Mar • www.festcasalspr.gobierno.pr

# Fiesta de Reves

"Three Kings' Day" commemorates the day the three wise men brought gifts to the baby Jesus. It rounds off the Christmas and New Year festivities and is a present-giving event the governor of San Juan hands out gifts to children at his home on La Fortaleza street. @ Jan 6

# Fiestas Patronales

Every town celebrates its own patron saint festival with religious processions,

> live music, parades, beauty contests, and often topes - displays of horsemanship. A fiesta patronal occurs somewhere on the island every week.

# Loíza Carnaval

Puerto Rico's liveliest annual folk and religious ceremony honors Loíza's patron saint, John (Santiago) the Apostle, as well



as the town's African heritage, with processions featuring masked figures called *vejigantes* and *bomba* dancers performing to an Afro-Caribbean rhythm.

#### Carnaval Ponceño

Many Puerto Rican towns organize some sort of carnival in the last week of February, but Ponce has the island's liveliest one. Vejigantes parade around, hitting people with vejigas (brightly painted balloons or dried pigs' bladders), while merrymakers enjoy live music and revelry in the streets. © End of Feb



Carnaval Ponceño performers

# Eugenio María de Hostos Day

The birthdate of the 19th-century educator, philosopher, and nationalist Eugenio María de Hostos is a national holiday. Families flock to the beach to relax and party. The town of Mayagüez, his birthplace, has a special ceremony. © 2nd Mon of Jan

# Puerto Rico Discovery Day

Puerto Ricans commemorate the "discovery" of Borinquén in 1493 by Christopher Columbus on "El Dia de Descubrimiento." Parties take place on all of Puerto Rico's beaches at this time. § Nov 19

# Top 10 Local Customs

#### **Politeness**

Old-fashioned Hispanic courtesy is important, especially greeting people with formalities when introduced or entering a room.

#### Dress

Scruffiness is not appreciated. Even less wellto-do locals make an effort to dress as smartly as possible.

#### Hurrying

Not a Puerto Rican trait, and locals appreciate foreigners who know how to relax.

#### Machismo

Totally ingrained among local men, who like to flirt but expect their own women to be demure (see p103).

#### Jokes

Puerto Ricans like to joke and also often make fun of unusual physical traits, but rarely with malice.

#### The Church

A large majority of Puerto Ricans are Catholic, although few attend church regularly.

#### Siestas

Elderly people and country folk like an afternoon nap, although offices and businesses stay open all day.

#### **Politics**

Party rivalry is keen and partisan positions are sharply defended. Avoid raising the issue of independence.

#### Punctuality

While buses, ferries, and tours normally leave on time, punctuality is less important at social gatherings.

#### Santería

The majority of Puerto Ricans put their faith in saints to whom they pray, even if they don't always admit it.





Left Luis A. Ferré Science Park Right A rusting Sherman tank at Playa Flamenco

# **Online Section 2** Children's Attractions

Castillo de San Cristóbal With its cannons, eerie tunnels, and museum of antique weaponry and military costumes, this castle makes history come alive. Guided tours put the past in perspective, and occasional re-enactments add thrilling drama (see pp10–11).

# Parque de las Cavernas del Río Camuy

Children will enjoy identifying make-believe figures in the dripstone formations here, and spotting blind fish and blue-eyed crabs in the underground river. The massive cave system is also home to millions of bats. A trolley ride makes for a fun beginning and end to the tour (see pp20–21).

# Museo del Niño Housed in a colonial mansion

in Old San Juan, this museum will keep children enthralled for hours with its interactive

educational displays, which include NASA Space Place and exhibits on subjects ranging from human biology to hurricanes.

Map U6 • Calle Cristo 150, San Juan • 787 722 3791 • Open 9am–3:30pm Tue–Thu, 9am–5pm Fri, 12:30–5pm Sat– Sun • Adm • www.museodelninopr.org

#### Luis Muñoz Marín Park

Youngsters will love this huge forested and landscaped park, which has lakes with pedalboats, as well as swings, slides, and Jungle Gyms. Bicycles and two- and four-seater cycles can be rented to roam the park, and there's also a miniature steam train. Jump on the cable car for great aerial views of the park.

Map T2 • Av Jesú Piñero, Hato Rey, San Juan • 787 763 0787 • Open 8:30am-5om Wed-Sun

# Arecibo Lighthouse and Historical Park

This theme park was built around the Neo-Classical Faro de los

Morrillos lighthouse, which is now a maritime museum. The park has a minizoo, replica Spanish galleons and pirate's ship, a replica Taíno village, a pirate's cave, a salt-water aquarium, and a playground. The lighthouse is a great observatory for whale-watching in winter (see p70).



Arecibo Lighthouse and Historical Park's play area



This popular venue is ideal for a rainy day. On weekends, the indoor facility gets noisy with children and parents playing high-tech video games, transforming isolated computer play into community entertainment.

© Map T2 • Plaza De Las Américas, Hato Rey • 787 753 0606 • Open 9:30am—10pm Mon-Thu, 9am—11pm Fri–Sun

## Luis A. Ferré Science Park

The Luis A. Ferré Science Park is San Juan's most extensive facility for families. It offers wide-ranging amusements that include a small zoo, military aircraft, seven themed museums, and a planetarium. You can also rent a pedal-boat for some family fun at the park's man-made lake (see p62).

## Playa Flamenco

This spectacular beach on Culebra has lots of space for kids to run free. There are calm sections of shallow water which are ideal for wading, although it is always wise to supervise children while in the ocean. Marine turtles can sometimes be seen laying eggs here, and World War II Sherman tanks, rusting in the sand, make for an interesting opportunity to teach children about history (see p.18).



A hippopotamus at Dr. Juan A. Rivera Zoo

Dr. Juan A. Rivera Zoo
This well-run zoo, the largest in Puerto Rico, is home to
African wildlife, including lions, elephants, and gorillas. It also has Bengal tigers and a wealth of butterflies, while parrots and other tropical birds flit around in a large bird enclosure. Kids can hop aboard camels for rides on weekends (see pp74–5).

## Coquí Water Park

The thrilling water park at El Conquistador Resort (see p116) makes a splash with its lazy river, winding tube slides, and vertical drop slides. A rope bridge, rapids, and waterfalls add to the dram, and there's a special section for very young children. ® Map N2

• El Conquistador Resort, Fajardo

Condado

• 787 863 1000 • Adm

Levittown











Left Santos at Puerto Rican Arts & Crafts Center Plaza Las Américas Right Mundillo lace slippers

# Places to Shop

Plaza Las Américas The largest shopping complex in Puerto Rico has more than 200 shops, including well-known names such as Macy's and Banana Republic. Independent shops sell everything from cigars and jewelry to electronics. @ Map T2 • Av FD Roosevelt 525. Las Américas Expresswav, Hato Rev • 787 767 5202

Moca

The traditional center of mundillo lace-making in Puerto Rico. Moca is the best place to buy beautiful blouses and tablecloths. You can see these being handmade on telares (lap boxes) at family-run crafts stores that open out on to the street. November is the best time to visit, when the mundillo festival is held. @ Map B2

Calle Fortaleza

This cobbled street in the heart of Old San Juan is lined with art galleries, boutiques, and craft stores. It gets crowded



A shop at Calle Fortaleza

with shoppers when cruise ships are in port, so don't expect great bargains. Barrachina's (see p63) serves free rum as you peruse its arts and crafts, cigars, and jewelry. S Map U6 • Old San Juan

## **Puerto Rican Arts** & Crafts

This store has a huge selection of crafts, including a tremendous range of santos and papiermâché carnival masks. A separate section sells gourmet Puerto Rican food items, while an art gallery at the rear sells exquisite silk-screened serigraphs. 

Map U6 • Calle Fortaleza 204. Old San Juan • 787 725 5596

## La Calle

This is the best place in San Juan to buy irresistibly grotesque carnival masks (caretas), made of papier-mâché and painted in gaudy colors. Prices range from \$10 to \$2,500, depending on quality and complexity (see p63).

## Plaza del Mercado de Santurce

Providing a taste of traditional Puerto Rico in the heart of the modern city, this atmospheric market (known as "La Placita") is a great place to haggle over fresh fruit and vegetables, handicrafts, and home-made remedies at botánicas (medicinal stalls) The vendors host street parties with live music and dancing on Thursday, Friday, and Saturday nights (see p63).



An artist at work at Calle del Cristo

Calle del Cristo
This charming colonial street has many of Old San Juan's most stylish boutiques, as well as art galleries and lively cafés. Browse through paintings set out by artists on Plazuela Las Monjas, or pick up some creative and eclectic art and jewelry at Bóveda (see p61).

#### Orocovis

Carved wooden santos, priced from \$50 to \$1,500, are the specialty of the artisans in this town. Most notable are the works of Celestino Avilés and his son Antonio Avilés Burgos. A good time to buy is during the Festival de Artesanías in September. © Map G4

#### Avenida Ashford

This tourist strip is famous for its cosmopolitan shops and high-end boutiques selling quality ware. It also has lots of bars, cafés, restaurants, and day spas where you can relax after a day's shopping (see p12).

#### Isla Verde Mall

This giant mall is perfect for visitors staying in the ritzy beachfront hotels, and offers great deals on clothes and jewelry, as well as on goods at its specialty stores, which range from pharmacies to a dive shop. 

Map U2 • Av Isla Verde & Av Gobernadores, Carolina, San Juan • 787 748 0150

# **Top 10 Souvenirs**

#### **Carnival Masks**

These frightening papiermâché demon masks (caretas) make great wall-hangings. The best come from Ponce.

#### Coffee

Puerto Rico's mountaingrown coffee, hard to find off the island, can be bought at local specialty shops.

#### "Maboiti" Birds

These life-size bird figurines, hand-carved by Elpidio Collazo González (1937–2007), are now collectors' items.

#### Santos

These folksy hand-carved figures of Catholic saints are the quintessential Puerto Rican craft item.

#### Mundillo Lace

Delicate lace clothing and cloths handmade in Moca are eagerly sought by collectors.

#### Jewelry

San Juan is a great place to buy designer watches and jewelry at duty-free prices.

#### Music DVDs

There is a vast choice of merengue and salsa albums. Look for traditional *jibaro* country music too.

#### Taíno-Inspired Ceramics

Well-crafted replicas of artifacts unearthed at Centro Ceremonial Indígena de Tibes (see pp22–3) can be bought in museums and craft stores.

#### Cigars

Hand-rolled Puerto Rican cigars are good value, as are Dominican imports, but Cuban cigars are not sold here.

#### Guayaberas

These tropical shirts for men are not only stylish, but also perfectly suited to the hot climate.







Left Tangerine at The Water Club Right A lechonera sign

# Restaurants

# La Fonda del Jibarito This family-run restaurant is an institution among locals, who

flock for simple Puerto Rican fare, including specialties such as conch ceviche and chicken fricassee. 
Map V5

· Calle Sol 280. Old San Juan • 787 725 8375 • \$\$\$

Ajili Mójili Visit this elegant restaurant in a plantation-style house for gourmet local fare. A painting displayed Start with bolitas de yautia y queso (cheese and yam dumplings) followed by plantain-crusted shrimp in a white-wine herb sauce, or arroz con pollo (stewed chicken with saffron rice) (see p65).

# Mark's at the Meliá

Named for Chef Mark French, this acclaimed fine-dining restaurant serves haute cuisine. The ever-changing menu blends

local ingredients with classic European techniques. The desserts are divine (see p87).

#### Tangerine at The Water Club

For the ultimate in trendy dining, this restaurant is a must-visit for its minimalist decor and exciting nouvelle cuisine. Its unusual dishes include crispy Vietnamese

lobster roll appetizers and cassiasmoked breast of chicken with garlic potato purée (see p65).

# Barú

at Barú

The eclectic tapas and

fusion menu in this fashionable restaurant includes such mouthwatering treats as ovsters in a sov-citrus sauce and almondencrusted goat's cheese with Jamaican

ierk mango dip and vucca chips. The bar is a crowded gathering spot

for the city's young and beautiful (see p65).

# Horned Dorset Primavera

This restaurant is considered to be the finest in western Puerto Rico. Its nightly fivecourse fusion menu may include lobster in orange-flavored beurreblanc sauce and pan-seared scallops (see p115).



Horned Dorset Primavera



Dining room at Carambola

#### Carambola

This fine-dining restaurant has the best Caribbean fusion cuisine on Vieques. Relax in its atmospheric, candlelit dining room or enjoy the views from its romantic terrace (see p99).

#### Lechoneras at Guavate

These simple, open-air eateries (see p112) with outdoor seating are a specialty of Guavate. You're charged by the weight of your plates. Live musicians often perform. 

Map K4

Junction of Carreteras 184 and 52, Guavate Open 11am-6pm Fri-Sun

## Beach Shacks, Playa Piñones

Puerto Rican delicacies, such as bacalaitos (codfish fritters), are fried over open fires at wooden kiosks here. These are a great option for laid-back dining. A chilled beer makes the perfect accompaniment. © Map L2

#### Tamboo Beside the Pointe

This beachfront restaurant specializes in fresh fish and seafood, with a menu that changes according to the catch of the day. Diners can enjoy their meal – and delicious piña coladas – while watching surfers in action. § Map A3 • Carretera 413 Km 4.4, Marías Beach, Rincón • 787 823 8550 • \$\$

# Top 10 Bars

#### El Patio de Sam

A live-music bar selling 26 types of beer and excellent hamburgers (see p64).

#### Wet Bar

A chic rooftop drinking hole with a fireplace and live jazz music (see p64).

#### Olio

A trendy rooftop bar with minimalist decor, loud music, and a sushi bar (see p64).

#### María's

Known for its creative cocktails, including a mixed-fruit frappe. © Map U6 • Calle del Cristo 204, San Juan • 787 721 1678 • Open 10:30pm-3am

#### Calypso Café & Bar

A great place for wraps, sandwiches, and Saturday brunch. © Map A3 • Carretera 413, Marías Beach, Rincón • 787 823 1626 • Open 11am-10pm

#### Colmados

Grocery stores that often double as working-class bars (see p112).

#### La Terraza

Popular with Ponce's hip young crowd – serves latenight munchies (see p87).

#### Carli Cafe Concierto

Sophisticated supper club with live jazz, martinis, and gourmet cuisine. ® Map V6 • Calle Tetuán 206, San Juan • 787 725 4927 • Open 11:30am–3pm & 5–11:30pm Mon–Sat

#### Al's Mar Azul

An open-air hot-spot with pool tables, darts, and a juke box. 
Map P4 • Isabel Segunda, Vieques • 787 741 3400 • Open 11pm-1am Sun-Thu, 11pm-2:30am Fri-Sat

# Plaza del Mercado de Santurce

A street party fueled by the market vendors (see p46).



Left Bistec encebollado Right Almeias casinos

# **Puerto Rican Dishes**

Piñon A form of vegetable and ground beef casserole, piñon de amarillos contains no fewer than a dozen vegetables, herbs, and spices, including garlic. A

key ingredient is fried plantain, layered with meat, shredded cheese. and scrambled egg. It is baked and broiled, and served with white rice.

Mofongo

A plantain-based favorite, mofongo is considered the national dish. Plantains are fried. Mofongo mashed, and mixed with with shrimp olive oil, crushed garlic, and sometimes pieces of bacon, and served as breakfast, or as a side dish. This creation can also be served stuffed with shrimp, but tastes just as good on its own.

Salmorejo

Originating in southern Spain, salmorejo is a thick crabmeat stew made with chopped and sautéed onions.



Salmorejo

peppers, and olives. It is usually served with fried plantains or amarillos - stewed green bananas, and is often sold at beachside kiosks.

> Lechón a la Barra Like most Latins, Puerto

Ricans are crazy about pork, especially when it is fresh off the spit and served, still sizzling, with white rice, red beans, and fried plantain. This local delicacy is normally

reserved for holidays and celebrations, but is also a weekend favorite, when whole pigs are slowly

roasted over charcoal fires.

Bistec Encebollado

Puerto Ricans put their own twist on beefsteak with onions. The steak is prepared with a vinegar and garlic "rub," and then smothered in caramelized onions. It can be served with any type of rice. Green salad and tostones (see sidebar) make a good accompaniment too.

Mondongo

Not to be confused with mofongo, this is a formidable dish comprising cow's (and sometimes pig's) stomach (tripe), diced and slowly stewed in a tomato and garlic sauce. It is a popular dish for Sunday brunches - Puerto Ricans believe that it can help cure a hangover.



Arroz con gandules

# Arroz Con Gandules

Rice with pigeon peas is a staple of any special occasion in Puerto Rico, and has many variations. This dish is usually seasoned with *sofrito* – an aromatic mix of herbs and spices – and diced ham. A dash of tomato sauce helps impart a lovely flavor.

#### Serenata de Bacalao

This original Puerto Rican dish – saltcod salad – is eaten as an appetizer or light lunch. Flakes of faintly salted cod are tossed in a light vinaigrette with sliced onions, potatoes, and other vegetables, and then laid on a bed of lettuce and garnished with hard-boiled egg and olives.

# Tembleque

No wedding, child's birthday party, or other special event would be complete without this rich, creamy coconut pudding. It quivers like jelly, hence the name tembleque, which means "jiggling." The delicious dessert resembles a custard and is served topped with cinnamon.

# Almejas Casinos

A Puerto Rican seafood favorite, baked stuffed clams are found on many restaurant menus. The freshly caught clams are prepared in their shells and garnished with parsley, bacon, butter, and dry white wine. They are then baked and served with hot clam juice.

# **Top 10 Puerto Rican Snacks**

#### **Tostones**

A side dish of unripe plantains that are fried, pounded flat, and then refried.

#### Alcapurrias

A mixture of ground plantain and *yautía* filled with crab meat or ground beef and deep fried.

#### Bacalaitos

Fried fritters made with a mix of cod, garlic, cilantro, and other seasonings.

#### Almojábanas

Delicious cheese-flavored rice fritters deep-fried and sometimes served with hot chocolate or avocado sauce.

#### Arañita

Shredded and deep-fried plantains usually eaten with garlic sauce. These look like spider legs, hence the name "little spiders."

#### **Pasteles**

Fold-over pasties made of various types of dough, yuca, or plantain filled with ground meat, diced meat, or vegetables, and then fried.

#### Sorrullitos

Fried cornmeal fritters traditionally stuffed with cheese and sometimes dusted with powdered sugar.

#### Setas

Mushrooms are never more popular than when sautéed with garlic, olive oil, white wine, and parsley.

#### **Batatas**

Boiled or roasted yam (sweet potatoes) served with butter, garlic, and parsley.

#### **Papas Rellenas**

Mashed and fried potato balls stuffed with seasoned beef – these make a very popular side dish.





A pink

poinsettia

Mangrove-lined lagoon

# Trees and Flowers

# **Roval Palms**

The stately palma real towers 82 ft (25 m) and has a silvery trunk that is slightly bulbous at the top. Its fronds are used for thatch, its seeds are used as pig feed, and the soft and succulent palm heart from the center of the trunk is a delicacy used in salads

Sierra Palms

The "mountain palm" is indigenous to the region and lives above an elevation of 1,640 ft (500 m). Its exposed buttress roots, similar to those of mangroves, are an unusual feature that help the sierra palm cling to steep terrain and unstable soil.

Coconut Palms

The undisputed symbol of the Caribbean is the slender coconut palm, which thrives in moist, sandy soils and is found all along Puerto Rico's shores. Native to Asia, it was introduced to the Americas in 1542. Virtually every part of the coconut palm is used by humans,

including the large nut with its delicious meat and refreshing juice.

**Poinsettias** 

Originally indigenous to Mexico, these perennial flowering shrubs, known as pascuas, are popular

during Christmas because of their flame-red and green leaves, although they can also be white or pink.

Mangroves

Five species of mangroves (manglares) thrive along the island's shores, forming tangled forests that trap sediment and prevent coastal erosion. Their stilt roots rise above the water.

> forming labyrinthine creeks that are vital nurseries for marine life

Jacarandas

Remarkable for their springtime flowering, when purple-blue blossoms burst forth, with a peak in April, iacarandas are often used to brighten up Puerto Rico's urban parks and highway medians. The trees' prized timber is coveted by carpenters.



Coconut palms on the coast



A sprig of orchids

# Orchids

Puerto Rico boasts hundreds of species of orchids, including many endemics. These plants are renowned for their exquisite flowers, and many wild orchid species are endangered by illegal collecting. The San Juan Orchid Society holds a Festival de Orquideas each March. © San Juan Orchid Society • 787 758 9981

#### **Gumbo-Limbos**

A hardy species with huge branches, gumbo-limbos are also known as "naked Indian trees"—their reddish-brown, paper-thin bark peels off in sheets like sunburnt skin. These trees readily sprout from branches stuck into the ground.

# Ceibas

Sacred to the Taíno, silk-cotton trees grow to 230 ft (70 m) and have straight, branchless trunks studded with spines. Buttress roots help to stabilize these massive trees, the branches of which form wide canopies.

# **Epiphytes**

These plants take root on the branches of other trees. Many species, such as Spanish moss, put down hanging roots, while some, like bromeliads, gather water in cisterns formed by tightly overlapping leaves.

## **Top 10 Fruits**

## Guanábana

Also called soursop, this fruit makes a slightly sour, creamy drink when juiced.

## Papaya

This tear-shaped fruit has delicious yellow flesh. Its seeds are used as a folk remedy for intestinal parasites.

#### Mamey

A melon-like fruit with a yam-like flavor, mamey is mainly used for ice creams and *batidas* (milkshakes).

#### Custard Apple

The moderately sweet flesh of this fruit is used to make a popular drink with medicinal properties.

#### Guayava

This small fruit has slightly acidic flesh and many small, hard seeds. It is commonly used in jellies or as a dessert with cheese.

#### **Tamarind**

This tree's pendulous fruit is too tart to eat. The pulp is often used to make juice.

#### **Passion Fruit**

This golf-ball sized fruit is known as *parcha* – its yellow flesh is tart and makes a delicious topping for desserts.

#### Banana

Known worldwide, this curved fruit with yellow skin has cream-colored flesh loaded with vitamins, making for a healthy snack.

#### Breadfruit

This fruit can grow as large as a basketball. Its flesh is cooked and mashed, often with coconut milk.

#### Mango

Mangoes have highly fragrant, pulpy, and slightly fibrous flesh that is deliciously sweet and juicy.







Left Mona iguana Right Leatherback turtle

# গ্লৈ Animal Life

#### Leatherback Turtles

These are the largest of the five marine turtle species that nest on Puerto Rican beaches, notably on Vieques and Culebra. Unlike other turtles, which have internal skeletons, leatherbacks have bony plates covered with an external leathery skin. They feed mainly on jellyfish.

# Sapo Conchos

These endemic toads have a long, curved snout and horned protuberances above the eyes. Once widespread, they are now restricted to the Bosque Estatal de Guánica (see p83) and are threatened with extinction, partly due to competition from the toxic marine toad, introduced to the island in the 19th century to control insects

#### Manatees

Manatees are gentle marine mammals resembling a tuskless walrus, and weigh up to half a ton (500 kg). They propel themselves with a spatulate tail and

feed on aquatic vegetation. The West Indian manatee is endangered – many are killed by collisions with speedboats.

## Ponce Anoles

These bright-green, tree-dwelling lizards are nicknamed lagarjito gigantes (giant lizards). Like all anoles, they mark their territory by extending a fan-like dewlap beneath the neck and by bobbing up and down. Keep an eye out for ponce anoles performing this comic behavior on tree trunks.

## Coquís

These thimble-sized frogs are the nation's unofficial mascots. Inhabiting various ecosystems, from coastal dry forest to rain-soaked El Yunque, they are more often heard than seen, thanks to their nocturnal two-note cheep – "ko-KEE"

# Dolphins

Several species of these endearing, sociable, and highly

intelligent marine mammals swim in the ocean waters surrounding Puerto Rico. They often accompany passing boats, such as the Fajardo-Vieques ferry (see p98), and are popular in marine parks, where many are trained to perform amazing acrobatics.



Manatee

# Puerto Rican Boas

These endangered, non-venomous snakes, endemic to the island, can grow to 9 ft (3 m). They are found mostly in the karst region of Puerto Rico, where they feed on bats. In sunlight, their skin gives off an iridescent blue sheen.

#### **Humpback Whales**

The Mona Passage, which separates Puerto Rico and Hispaniola, is a migratory path for these marine mammals, which can grow to a staggering 50 ft (15 m). It is enthralling to see a humpback leap clear out of the ocean (see p110).



Humpback whale

#### Bats

Puerto Rico has 13 species of bats, which represent 80 percent of the island's mammal species. Most live in caves and emerge at night to feed on mosquitoes, fruit, and nectar; the bulldog bat also catches fish.

# Mona Iguanas

This species of iguana is found only on Isla Mona (see p75) and can reach 3 ft (1 m) in length. Despite their dragon-like appearance, mona iguanas are harmless vegetarians. They bask in the sun to become active and live on very sparse vegetation.

# Top 10 Birds

#### **Cattle Egrets**

These heron-like, snowwhite birds can be seen in almost any field, especially around flea-ridden cattle.

#### Yellow Warblers

Nicknamed "mangrove canaries," these mangrovedwellers are excellent singers

#### **Lizard Cuckoos**

Listen for the tell-tale guttural laugh of these tawny endemics, which are identified by their red eye-rings.

#### Emerald Hummingbirds

The zumbadorcito, the world's second-smallest bird, was once worshipped by the Taíno as a "god bird."

#### **Puerto Rican Parrots**

The island's green endemic parrots are critically endangered and fewer than 50 remain in the wild.

#### Puerto Rican Woodpeckers

These woodpeckers, found throughout the island, can be heard using their sharp beaks to drill holes in tree trunks.

#### Puerto Rican Screech Owls

These small birds, nicknamed "coo-coos" for their call, can often be heard at dawn.

#### **Red-Billed Tropicbirds**

These graceful, snowwhite seabirds have a long, forked streamer tail and a pin-sharp red bill.


#### Frigatebirds

Black birds with a massive wing-span, frigatebirds roost atop mangroves and steal from other seabirds.

#### **Pelicans**

These birds, identified by their long beak with a pouch, skim the ocean surface.







# AROUND PUERTO RICO

San Juan 58-65

North Coast 66-71

West Coast 72-79

South Coast 82-87

The Cordillera 88–93

East Coast & Islands 94–99

# PUERTO RICO'S TOP 10







Left Condado beach Center Statue at Plaza de San José Right Cannon balls at Castillo de San Cristóbal

# San Juan

ROM THE ATMOSPHERIC CHARM OF THE OLD CITY to the sophistication of Condado and Isla Verde, San Juan is a lively city that mixes history with contemporary chic. Old San Juan is a lived-in museum of colonial cobbled streets and plazas replete with cathedrals, convents, and colorful mansions, many of which are now boutique hotels, restaurants, and bars. Gorgeous beaches just a few minutes away are lined with luxurious resort hotels and casinos. The city's museums, theaters, art galleries, and lively festivals satisfy the most demanding of culture enthusiasts.



- 1 Old San Juan
- 2 Condado
- Cristóbal
- 4 Paseo de la Princesa
- 5 Plaza del Inmigrante
- 6 Fortaleza San Felipe
- 7 Plazuela de la Rogativa
- Museo de Arte de Puerto Rico
- 9 Calle del Cristo



Fortaleza San Felipe del Morro





A cruise ship anchored at Old San Juan

Old San Juan There's a good reason more cruise ships anchor at Old San Juan than at any other port in the Caribbean - this charming quarter has something for everyone. Steeped in history, Old San Juan is packed with interesting things to see, from its quaint, cobbled streets overhung with wooden balconies to its massive fortresses and ancient city walls. The National Historic Zone has more than 900 buildings of historic importance, as well as tiny plazas with bohemian cafés and stylish bars that burst into life at night (see pp8-9).

#### Condado

East of Old San Juan, the Condado district is reminiscent of Miami's South Beach, not least for its Art Deco buildings. Beautiful beaches that stretch for 3 miles (5 km) are a very popular venue for locals, especially on holidays and weekends. Avenida Ashford runs parallel to the shore and is lined with gleaming, highrise condominiums and upscale hotels needling the sky. The boulevard also teems with chic, modern fashion outlets. cosmopolitan restaurants, lively casinos, and sophisticated nightclubs that exemplify the city's cool, sophisticated Latin vibe (see pp12-13).

#### Castillo de San Cristóbal

This imposing bastion dominates the eastern approach to the city and was intended to guard against invasion by land. Cannons sit proudly atop the ramparts, pointing toward the ghosts of pirates past.

Restoration work has added to its majesty, and the barracks have been turned into a museum showing how they would have looked in colonial times. Free guided tours help bring the past to life (see pp10–11).

## Paseo de la Princesa

Leading west from Plaza del Inmigrante, this pedestrian-only promenade, lit by antique street lamps, is ideal for an evening stroll. It ends at the base of Fortaleza San Felipe del Morro, where waves crash against the seawall. Stop to admire the Raíces Fountain, which celebrates the island's multicultural heritage. Musical performances are held here on Sundays, and stalls are set up on weekends (see p9).



Paísas Equatain at Passa da la Princasa

# •

#### **Segway Tours**

A fun way to explore Old San Juan is atop a self-balancing Segway Personal Transporter (see p110). This exciting mode of transport guarantees you won't get tired feet. Certified guides escort you to the key sites as you wheel around the old city on either the 45-minute or the 2-hour tour.

# Plaza del Inmigrante

Also known as Plaza de la Marina because it opens onto the cruise port, this sloping cobbled plaza was built in the 19th century and boasts several impressive buildings. Soaring over the north side is the Banco Popular, a graceful Art Deco structure built in 1939 and adorned with faces of ancient gods. On the east side, the stately Antiguo Edificio de Correos (post office) and Neo-Classical Edificio Federal (Federal Building) add stature to the tree-

### Fortaleza San Felipe del Morro

shaded square (see p9).

Building work on this fortress began in 1539 and was completed in 1786. It was

A gallery at the Museo de Arte de Puerto Rico

designed to guard the harbor entrance and connected to Castillo de San Cristóbal by massive walls. Today a National Historic Monument restored and maintained by the US National Parks Service, it displays colonial weaponry and uniforms in the former barracks, and cannons can be admired in their embrasures. A lighthouse, built here in 1843, offers fine vistas over the Campo del Morro, a swathe of greenery separating the fortress from the heart of Old San Juan (see p8).

#### Plazuela de la Rogativa

This tiny square offers excellent views over Paseo de la Princesa and the harbor, and is a good place to take photographs at sunset. Its focal point is a statue of a bishop and three women

bearing lit torches, which commemorates a night in 1797 when the local bishop led a torch-lit procession that

fooled an invading English fleet into believing that Spanish reinforcements had arrived. © Map T6

# Museo de Arte de Puerto Rico

This vast museum, housed partly in a former hospital and

partly in a modernist wing, is one of the largest art galleries in the Caribbean, with 1,100 works on display. It exhibits Puerto Rican art, from 16th century religious works to contemporary masterpieces. Be sure to explore the sculpture garden



Plazuela de la

Rogativa's statue



The blue-tiled Calle del Cristo

outside. ® Map T1 • Av José de Diego 299, Santurce • 787 977 6277 • Open 10am–5pm Tue & Thu–Sat, 10am–8pm Wed, 11am–6pm Sun • Adm

#### Calle del Cristo

The pretty Calle del Cristo is paved with blue-tiled cobblestones and lined with charming two-story townhouses graced by wooden balustrades that today double as art galleries, boutiques, and cafés. The Catedral de San Juan Bautista (see p9), the city's ecclesiastical 1852 masterpiece, presents a striking facade. The street ends at the tiny Capilla del Cristo (Christ Chapel). ® Map U5-6

#### Plaza de San José

With its neatly clipped trees and quaint colonial buildings, this ancient plaza is one of Old San Juan's most delightful areas. At its center stands a life-size statue of Ponce de León. Other sights in the vicinity include the Museo Pablo Casals (see p62) and the Iglesia San José (currently closed for renovation), famous for its muraled ceiling. Calle San Sebastián's bars and restaurants have a great atmosphere, especially at night (see p9).

# A Morning Walk Around Old San Juan

## **Early Morning**

After a hearty breakfast, head to Plaza del Inmigrante. Admire the buildings surrounding the square and then walk west along Paseo de la Princesa, pausing to photograph the Raices Fountain. If it's a weekend, then browse the arts and crafts stalls set up here. Passing through the Puerta de San Juan, the old city gate, turn left for Plazuela de la Rogativa, and admire the fine view toward the harbor. Follow Calle Las Monjas east one block to view the Catedral de San Juan Baútista (see p9) before following cobbled Calle del Cristo uphill to Plaza de San José. Just around the corner is the Museo Pablo Casals (see p62), dedicated to the worldfamous cellist. Stop to take a coffee break at one of the plaza's many cafés and indulge in some leisurely people-watching.

# Mid-Morning

Refreshed, trace your steps back to Parque de Beneficencia and turn left. The huge Neo-Classical building ahead houses the Instituto de Cultura Puertorriqueña (see p9). Call in to see its eclectic exhibits. including fascinating pre-Columbian artifacts, before continuing north across the wide open Calle del Morro to the Fortaleza San Felipe del Morro. This massive fortress will take the better part of an hour to explore before the airy stroll back to the Plaza de San José area for lunch.





Left Bacardi Rum Distillery Center Luis A. Ferré Science Park Right Town hall at Plaza de Armas

# Best of the Rest

# Instituto de Cultura Puertorriqueña

This cultural institute has peaceful courtyards and displays of Taíno artifacts, religious icons, and contemporary art (see p9).

## Plaza de Armas

A former military parade ground, Plaza de Armas is surrounded by exquisite buildings in elegant styles. It is a social gathering spot by day (see p9).

# Bacardi Rum Distillery

Guided tours of the world's largest rum factory end with a demonstration on mixing cocktails.

Map K2 • Carretera 888 Km 2.6, Cataño • 787 788 8400 • Open 8:30am-5:30pm Mon-Sat, 10am-5pm Sun

# Catedral de San Juan Baútista

This 19th-century Neo-Classical structure features lovely ceiling frescoes and a marble mausoleum containing the remains of Ponce de León (see p9).

# Playa Isla Verde

The main draws of this beach are its deluxe hotels, casinos, and nightclubs, especially the El San Juan Hotel & Casino (see p114). 

Map U2

# Luis A. Ferré Science Park

This park has a zoo, museums, a planetarium, and a lake with boats. Map K2 • Carretera 167, Bayamón • 787 740 6868 • Open 9am-4pm Wed-Fri, 10am-6pm Sat-Sun • Adm

# Museo Pablo Casals

This small museum is full of memorabilia exploring the life of Spanish cellist Pablo Casals (see p34). 
Map U5 • Calle San Sebastián 101, San Juan • 787 723 9185 • Open 9:30am-4:30pm Tue-Sat • Adm

#### Puerta de Tierra

This former buffer zone between Old San Juan and Condado has some fine buildings, such as the Neo-Classical El Capitolio (Capital Building) and the Art Deco Normandie Hotel (see p114), which resembles an ocean liner. 

Map S1 • Capitolio: Av Muñoz Rivera; 787 721 6040; open 9am-4pm Mon-Fri; guided tours by appointment

## Parque de las Palomas

This small plaza, named for the pigeons that flock here, overlooks Paseo de la Princesa and San Juan harbor. Sit on one of the benches to take in the view.

Map U6 • Calle del Cristo

# Hotel El Convento

A fine hotel that was once a convent and later a brothel, El Convento has a good restaurant and rooftop bar (see p114).









Left Panama hats at Olé Center A necklace at Emerald Isles Right The colorful La Calle

# Places to Shop

# Barrachina's Not only is this a great place

for jewelry, cigars, and perfume, but it also has a patio bar serving piña coladas, which are said to have been invented here. 

Map U6 • Calle Fortaleza 104 • 787 752 7912

#### Bóveda

This long and narrow store houses an eclectic array of iewelry, hats, sunglasses, and clothing. A local favorite. @ Map U6 • Calle del Cristo 209 • 787 725 0263

#### **Emerald Isles**

Artisanal jewelry at reasonable rates make this a favorite with cruise passengers seeking emeralds or reproductions of pre-Colombian jewelry. @ Map U6 Calle Fortaleza 105 • 787 977 3769

#### La Calle

This is a great place to look for colorful Puerto Rican carnival masks, from simple designs to quality collector pieces. It also displays fine works of art. & Map U6 • Calle Fortaleza 105 • 787 725 1306

#### Club Jibarito

The store stocks branded luxury watches and iewelry. as well as high-quality Puerto Rican cigars. 

Map U6 • Calle del Cristo 202 • 787 724 7797

#### Linen House

Pick up baby clothes and tablecloths here, made with exquisite mundillo lace. @ Map U6 Calle Fortaleza 250 • 787 721 4219

## Plaza del Mercado de Santurce

With dozens of stalls and stores. this lively market is a great place to browse for trinkets and traditional medicines. @ Map W2 Calle Dos Hermanos & Calle Capitol. Santurce • 787 723 8022

## Olé

If you are seeking an authentic Panama hat to ward off the sun or look stylish, this store delivers. It also sells santos (see p47) and an eclectic array of Latin American crafts, @ Map U6

Calle Fortaleza 105 • 787 724 2445

## Spicy Caribbee

This is an excellent place to pick up local condiments, such as spicy sauces, fruit preserves, and hard-to-find gourmet Puerto Rican coffee. 

Map U6 • Calle del Cristo 154 • 787 725 4690

#### Mercado de Río Piedras

Locals flock here to buy fresh produce, CDs, and local fashions, such as men's quavaberas (colorful shirts). @ Map X2 • Paseo de José de Diego • 787 763 3438 • Open 9am-5:30pm Mon-Sat, 9am-noon Sun









Left The rooftop lounge at Wet Bar Right Entrance to the trendy Parrot Club

# Nightlife

Olio The music at this fancy lounge-bar is predominantly house mixed with Latin tunes. Map V6 
 Calle Recinto Sur 305 
 787 977 1082 • Open 10pm-5am • Adm

Club Brava Stylish locals line up to enter this chic lounge-disco, where DJs spin a mix of Latin and international sounds. @ Map U2 • El San

Juan Hotel, Av Isla Verde 6063 • 787 791 2781 • Open 10pm-3am Thu-Sat • Adm

## Palm Court

Drawing a mix of young and old, this lobby bar buzzes on Saturday nights. 

Map U2 • El San Juan Hotel & Casino, Av Isla Verde 6063 • 787 791 1000 • Open 6pm-3am

#### Wet Bar

Relax on leather loungers at this rooftop bar, which serves fancy cocktails, plays world music, and has sensational views. Nap U2 • Water & Beach Club Hotel. Calle Tartak 2 • 787 728 3666 • Open 7am-1am Sun-Thu, 7am-3am Fri-Sat

#### Parrot Club

Kick up your heels to live Latin iazz and salsa at this atmospheric bistro-restaurant. Map V6 • Calle Fortaleza 636 • 787 725 7370 • Open 6pm-midnight

#### Luis A. Ferré Performing Arts Center

Also known as Bellas Artes, this complex boasts four theaters and hosts everything from stand-up

comedy to ballet. The Puerto Rico Symphony Orchestra performs in the 1,880-plus capacity Festival Hall. 

Map T1 • Av Ponce de León. Santurce • 787 724 4747 • Adm

# Lupi's

This Tex-Mex restaurant is known for its excellent margaritas and has a lively sports bar. 
Map V6 • Calle Recinto Sur 313 • 787 722 1874 • Open 11pm-3am

#### Rumba

Salsa lovers must visit this exciting venue for its sizzling hot music. Enjoy the live jazz on Wednesdays. @ Map U5 . Calle San Sebastián 152 • 787 725 4407 • Open 9pm-4am Tue-Sun • Adm

## Krash Klub

This gay club has dance floors on two levels and plays disco tunes. 

Map T1 • Av Ponce de León 1257, Santurce • 787 722 1131 • Open 10pm-3am Wed-Sun • Adm

# El Patio de Sam

This popular café-bar often plays live music. 
Map U5 • Calle San Sebastián 102 • 787 723 1149 • Open 11am-11pm Sun-Thu, 11am-2am Fri-Sat





#### **Price Categories**

For a three-course meal for one with half a bottle of wine (or equivalent meal), taxes, and extra charges. \$ under \$10 \$\$ \$10-\$20 \$\$\$ \$20-\$30 \$\$\$\$ \$30-\$40 \$\$\$\$ over \$40

Pikayo's minimalist interior

# **10** Restaurants

# Aguaviva

Check out the stylish lights at this restaurant, which serves creative dishes, such as the torre del mar (tower of seafood). 

Map W6 • Calle La Fortaleza 364 • 787
722 0665 • Open 11am-4pm • \$\$\$\$\$\$

#### Ajili Mójili

Sample traditional and nouvelle Puerto Rican fare at this restaurant, which is set in a plantation-style mansion. 

Map T1

AV Ashford 1006, Condado • 787 725

9195 • Open noon-3pm & 6-11pm Mon-Sat, 12:30-4pm & 6-10pm Sun • \$\$\$\$\$

## Lemongrass

Dine on Pan-Asian Latino food indoors or on a patio overlooking ponds. There is also a sushi bar here. 

Map T1 • Caribe Hilton Hotel, Condado • 787 721 0303

Open 6:30-10:30pm Mon-Sat • \$\$\$\$

# Tangerine at The Water Club

The hip minimalist decor is the highlight of this restaurant, which has a fusion menu. ⊗ Map U2 • Calle Tartak 2, Isla Verde • 787 728 3666 • Open 6:30–11pm Tue–Sat • \$\$\$\$\$\$

## Parrot Club

This trendy bistro's nouvelle Puerto Rican cuisine and live jazz draw elite crowds (see p64). 

Open 11am-4pm & 6pm-midnight • \$\$\$\$\$\$

#### Pamela's Caribbean Cuisine

This restaurant serves healthy Caribbean dishes, such as salads, with style. You can

dine here with your toes in the sand. 

Map T1 • Calle Santa Ana 1,
Ocean Park • 787 726 5010 • Open
noon-3pm & 7-10:30pm • \$\$\$\$

# Barú

Barú serves international cuisine, and is set in a colonial manor. 

Map U5 • Calle San Sebastián 150 • 787 977 7107 • Open 6pm–3am Mon–Sat, 6pm–midnight Sun • \$\$\$\$

#### Trois Cents Onze

This French bistro has lovely Andalusian tilework and a good wine list. 

Map V6 • Calle Fortaleza 311 • 787 725 7959 • Open noon–3pm & 6:30–10:30pm Tue–Thu, noon–3pm & 6:30–1:30pm Fri–Sat, 5–10pm Sun • \$\$\$\$\$

#### Palio

Try the huge Angus beef porterhouse steak here. 
Map V6

Sheraton Old San Juan Hotel & Casino, Calle Brumbaugh 100 • 787 721 5100

• Open noon-4pm & 5-11pm • \$\$\$\$

# Pikayo

Enjoy gourmet Creole cuisine in a chic, minimalist setting. 

Map V1 • Conrad Condado Plaza Hotel, 999 Ashford Ave, Condado • 787 721 6194 • Open 6–11pm • \$\$\$\$\$\$





Left Plava de Jobos Center Sculpture at Plaza de la Revolución, Lares Right A fountain in Arecibo

# **North Coast**

WEST OF SAN JUAN, THE ISLAND'S palm-studded north shore is lined with glorious beaches, the most beautiful of which are found around Dorado. Scenic mountains that have been eroded into a dramatic karst landscape of rugged gorges, spectacular caves, and sculpted rock formations called mogotes rise inland from the narrow coastal plain. This rugged scenery is at its finest around the Arecibo Observatory – the world's largest radio telescope – and nearby Parque de las Cavernas del Río Camuy. Several forest preserves tempt hikers, and one of the nation's most impressive ceremonial sites can be explored at Caguana. The mountain drive to reach it leads through several villages renowned for arts and crafts.



Arecibo Observatory's reflector and apparatus

# Sights

- 1 Parque de las Cavernas del Río Camuv
  - Dorado
- 3 Arecibo Observatory
- 4 Arecibo
- 5 Karst Country
- 6 Parque Ceremonial Indígena Caguana
- 7 Playa de Jobos
- 8 Bosque Estatal de Guajataca
  - 9 Lares
- 10 Bosque Estatal
  Cambalache





Stalactites at Parque de las Cavernas del Río Camuy

# Parque de las Cavernas del Río Camuy

The third-largest cave system in the world, this vast underground complex consists of hundreds of caverns. Fascinating guided tours begin and end with a tram ride and lead through the largest cave of all, which is full of weird and wonderful dripstone formations. Paths run alongside an underground river to the base of an enormous sinkhole. Visitors come away with an appreciation of the natural processes that have shaped this rugged region (see pp20-21).

#### Dorado

This town is best known for its golden beaches lined with palm trees – remnants of a former coconut plantation. The town's Hyatt Hacienda del Mar boasts some of the best stretches of beach, and golfers can tee off at the resort's three championship golf courses. The main square, Plaza de Recreo, has a monument honor-

ing the island's ethnic diversity.

Map J2 • Hyatt Hacienda del Mar:
Carretera 693 Km 12.8; 787 796 3000;
www.hyatthaciendadelmar.hyatt.com

## Arecibo Observatory

Resembling a James Bond movie set (in fact, it appeared in *GoldenEye*), the world's largest radio telescope comprises a 1,000-ft- (305-m-) wide spherical bowl made of 40,000 perforated aluminium panels and suspended across a huge

limestone sinkhole. A triangular platform hanging 1,300 ft (400 m) above the dish houses receivers that monitor emissions, such as radio waves, from the earth's outer atmosphere to sources at the outer limits of the universe. The Angel Ramos Foundation Visitor Center provides audiovisual displays and interactive exhibits on the observatory, and on atmospheric and space sciences in general. ® Map E2

- Carretera 625 Final 787 878 2612
- Open 9am-4pm (closed Mon & Tue Jan 16-May 31 & Aug 1-Dec 14) • Adm
- www.naic.edu

## Arecibo

Founded in 1616, this large coastal town is today a major manufacturing center that retains many wooden colonial structures. notably on Calle Aleiandro Salicrup. The delightful Plaza Luis Muñoz Rivera is worth visiting for its 19th-century Neo-Classical cathedral and city hall, but most Monument celebrating Dorado's ethnic heritage intriguing is the Logia Tanamá, a grandiose

Romanesque building that serves as a Masonic hall and is fronted by an impressive bronze statue of a leaping dolphin. 

Map E2





#### El Grito de Lares

The island's movement for independence from Spain was initiated in September 1868 when about 600 islanders gathered at an estate near Lares to launch an insurrection and announce a provincial government. The rebellion – The Cry of Lares – was quickly suppressed by Spanish authorities. Nonetheless, Spain subsequently granted Puerto Rico liberal reforms that included representation in the Spanish Cortes (parliament).

## Karst Country

Covering a sixth of the island, this distinctive landscape of sheer-sided *mogotes* (rock formations) and plunging canyons is the remnant of a great limestone plateau that rose from the sea in the Jurassic era and has since been worn away by water. The region is stippled with freestanding formations rising 985 ft (300 m) or more, and riddled with caverns and sinkholes. 

Map E3

# Parque Ceremonial Indígena Caguana

A great starting point for learning about the island's indigenous culture, Caguana was one of the most important Taíno ceremonial sites in the Caribbean. The site, which was first excavated in

1915, features 12 bateyes (ancient ball courts) walled by slabs etched with petroglyphs, including the Mujer de Caguana – a female fertility figure with legs outspread. Taíno ceramics and other artifacts are displayed in a tiny museum here. 

Map E3

Carretera 111 Km 12.3, Utuado • 787
894 7325 • Open 8:30am-4:20pm • Adm

# Playa de Jobos


Prime surf washes ashore at this windswept beach favored by surfers. Its laid-back appeal is enhanced by its many simple seafood restaurants and bars. You can watch surfers pass by the rugged limestone headland, Punta Jacinto, where spray blasts from a blowhole. The snorkeling is good in sheltered coves, and horseback rides on the beach add further thrills. ® Map C1

# Bosque Estatal de Guajataca

This 6-sq mile (15-sq km) preserve is laced with close to 28 miles (44 km) of trails that weave through karst terrain.

Before you begin your hike, pick up a map at the ranger station, from where a short trail leads to a mirador (lookout tower).

Follow the more challenging 8-mile (13-km) Sendero Cabralla to Lago de Guajataca, a peaceful



Bateye at Parque Ceremonial Indígena Caguana





Plaza de la Revolución, Lares

reservoir where you can rent a boat and fish for bass. © Map C2 • Carretera 446 Km 10, Guajataca • 787 872 1045 • Open 8am–5pm

#### Lares

The scenic drive to reach Lares is reason enough to visit this small mountain town, which is famous for El Grito de Lares (The Cry of Lares), the nationalist uprising that launched the island's independence movement. A 19th-century cathedral stands over Plaza de la Revolución, but the square's most popular building is the Heladería de Lares, where you can buy tropical fruit-flavored ice creams. ® Map D3 • Heladería de Lares: Calle Lecaroz, Lares; 787 897 3290

#### Bosque Estatal Cambalache

This forest preserve is ideal for hiking and mountain biking with just 4 miles (6 km) of level trails among royal palms, teak, and trees endemic to the island, such as *matabuey*. The karst scenery is spectacular, with trails winding along canyon bottoms at the base of soaring *mogotes*. Birdwatchers can spot endemic species such as the Puerto Rican bullfinch. Bats are numerous and swarm out of their caves at sunset. © Map F2 • Carretera 682 Km 6.6 • 787 881 1004 • Open 9am-4pm

# A Drive Through Karst Country

#### Morning

Begin your drive at the coastal town of Arecibo. After exploring the city's main sites, head south along Carretera 129, and then follow the signs that lead uphill to the Arecibo Observatory. After two hours of exploring the visitor center and admiring the radio telescope and the spectacular setting here, drive down south toward the Parque Ceremonial Indígena Caguana. About one hour is required to explore this fascinating Taíno ceremonial site. Then follow Carretera 111 west to the charming mountain town of Lares where you can have lunch. Try the tropical fruit-flavored ice cream at Heladería de Lares.

### Afternoon

Continue your drive northward on Carretera 129 for Parque de Las Cavernas del Río Camuy, where you can take a guided excursion into the caverns; it can be cool, and the walkways are slippery, so carry along a sweater and wear shoes with good grip. Then press on westward on Carretera 119 for Lago de Guajataca, a man-made lake, and the Bosque Estatal de Guajataca - you can stop here for a short hike or fish for bass. Don't forget to keep an eye on the road as you take in the wonderful karst scenery along Carretera 113. Pass through the town of Quebradillas and continue northwest to Playa de Jobos. This beach is a good place to surf. You can also sample some local cuisine at Happy Belly's (see p71).









Left Día de los Santos Inocentes Center Plava Crash Boat Right Arecibo Lighthouse & Historical Park

# Best of the Rest

#### Día de los Santos Inocentes Held every year since 1823 in Hatillo, the "Day of the Holy Innocents" features locals in

fancy costumes and masks.

• Map D1 • Dec 28

# Hacienda Esperanza

This sugar estate displays old steam machinery and is surrounded by a wildlife refuge.

Map F2 • Carretera 616 Km 4 • 787 722 5844 • Guided tours by appointment

www.fidecomiso.org

# Arecibo Lighthouse and Historical Park

Children will love this beachfront facility, with its playground, mini-zoo, aquarium, and "Pirate Boardwalk." 

Map E2 • Carretera 655, Arecibo • 787 880 5740 • Open 9am-6pm Mon-Fri, 10am-7pm Sat-Sun • Adm • www.arecibolighthouse.com

Punta Boringuen

The beaches here offer excellent scuba diving, and there is a golf course. Map B1 • Punta Borinquen Golf and Country Club: Carretera 107, Ramey Base, Aguadilla; 787 890 2897

# Isla Desecheo

The coral reefs and underwater grottoes surrounding this uninhabited island are very popular dive sites. 

Map B1

Isabela

Famous for lace production, this small town hosts the Festival del Tejido (Lace Festival) each May. 

Map C1

Playa Crash Boat

This popular surfers' beach, which is used by local fishermen, is named for the rescue boats that set out to save Ramey Air Force Base pilots who came down at sea. 

Map B2

# Reserva Natural Laguna Tortuguero

Spot migratory waterfowl, endemic birds, and caimans – small reptiles – at this coastal wetland preserve. A visitors' center has interesting wildlife exhibits. 

Map G2 • Carretra 687 Km 1.2 • Open 6am–5pm Wed–Sun

Balneario Cerro Gordo

Run by the local municipality, this popular beach has showers, bathrooms, and shacks serving good food. It gets lively on weekends and holidays when Puerto Rican families flock here.

Map H1

La Cueva del Indio

The Indian Cave, which has been hewn out of coastal cliffs, displays superb examples of Taíno petroglyphs. Don't miss the natural bridge formation nearby. Wear sturdy shoes for the craggy limestone underfoot.

Map E1 • Carretera 681 Km 7.8





#### **Price Categories**

For a three-course meal for one with half a bottle of wine (or equivalent meal), taxes, and extra charges

\$ under \$10 \$\$ \$10-\$20 \$\$\$ \$20-\$30 \$\$\$ \$30-\$40 \$\$\$\$\$ over \$40

El Ladrillo's interesting interiors

# Restaurants and Bars

El Malecón Enjoy the local fare, parti-

cularly the seafood, at this cozy and unpretentious restaurant. ® Map H2 • Carretera 693 Km 8.2, Dorado • 787 796 1645 • Open 11am-11pm • \$\$\$

Pollos Chano

This local favorite may appear completely outdated, but it serves the best pollo asado (roast chicken) on the west side of the island. @ Map B2 . Camino Agustín Stall & Calle Fuerte, Aguadilla • 787 891 4866 • Open noon-8pm • \$

El Ladrillo

Brick walls decorated with artworks add ambience to this traditional steakhouse, which also serves high-quality seafood. Map H2 • Méndez Vigo 334, Dorado • 787 796 2120 • Open 11:30am-3pm & 6-10:30pm Tue-Sun • \$\$

Cocina Creativa

Tuck into the Jamaican jerk chicken, fish cakes, gourmet coffees, smoothies, and cheesecake that feature on this delightful café's eclectic menu. & Map B2 • Carretera 110 Km 9.2. Aquadilla 787 890 1861 • Open 9am-5pm • \$\$

Salitre

A nautically themed beachfront restaurant, Salitre offers great seafood dishes, such as shrimp cocktail and the fresh catch of the day. @ Map E2

• Carretera 681 Km 3.8. Arecibo • 787 816 2020 • Open 11am-9pm Sun-Thu. 11am-11pm Fri-Sat • \$\$\$

Restaurant Histórico El Puente Blanco

This ocean-facing restaurant serves Italian fare, as well as seafood and local dishes, including mofongo (see p50). 

Map D2 • Carretera 4484 Km 1.9, Quebradillas • 787 895 1934 • Open 11:30am-11pm • \$\$\$\$

Happy Belly's

Plenty of American and local favorites, including burgers and mofongo, are served at this laidback restaurant by the beach. Map C1 • Carretera 466 Km 7.5. Plava de Jobos • 787 872 6566 • Open 10am-11pm Sun-Tue, noon-3am Wed-Sat • \$\$

El Buen Café

Dine at the lively café or the air-conditioned restaurant, both of which sit across from Parador El Buen Café Hotel (see p117). Try the carne mechada (stuffed pot roast) served here. @ Map D1 . Carretera 2 Km 84, Carrizales, Hatillo • 787 897 1000 • Open 5:30am-10pm • \$\$\$

Olas y Arenas

The home-made gourmet dishes at the Villas del Mar Hau's airy restaurant features fresh herbs from its very own garden. Map C1 • Carretera 466 Km 8.9. Playa Montones, Isabela • 787 872 2045

• Open 7am-10pm • \$\$

Ocean Front Bar & Grill Savor creative Caribbean cuisine at this elegant restaurant and bar on the beach. @ Map C1

• Carretera 466. Plava de Jobos • 787 872 3339 • Open 11am-10pm Wed-Sun • \$\$\$\$







Left Elephant at Dr. Juan A. Rivero Zoo Center Cabo Rojo beach Right Museo de Aguada

# West Coast

THIS WILD AND DRAMATIC REGION BOASTS some of the most beautiful coastal scenery in Puerto Rico. To the north lies Rincón, a resort town known for its stunning sunsets, excellent whale-watching during winter, and world-class surfing. Uninhabited and rugged Isla Mona is a wildlife refuge



Iglesia de San Germán de Auxerre

surrounded by coral reefs that draw divers, while bird-watchers flock to Boquerón Bird Refuge and the salt flats around Cabo Rojo. The village of La Parguera offers exciting boat trips to Bahía de Fosforescente, named for its bioluminescent waters. Moca, which lies inland, is a center for traditional lace production, Mayagüez has a fine plaza and zoo, and the town of San Germán draws visitors keen on colonial architectural gems.

# **Sights**

- 1 San Germán
- 2 Rincón
- 3 Aguada
- 4 Plaza Colón, Mayagüez
- 5 Horned Dorset Primavera
- 6 Moca
- 7 Whale-Watching
- 8 Dr. Juan A. Rivero Zoo
- 9 Isla Mona
- 10 Cabo Rojo



San Germán Puerto Rico's second-oldest town, the "City of the Hills" dates from 1573, although most of its lovely colonial buildings were built during the 19thcentury coffee boom (see p90). The quaint plazas and narrow streets that make up the historic center are lined with ornate mansions and centuriesold churches, including the Iglesia Porta Coeli, which houses the island's pre-eminent religious museum. The town comes to life

#### Rincón

This resort town occupies a triangular peninsula facing the Mona Passage. It is a great base in summer for snorkeling and diving, and in winter for whalewatching. Rincón is home to some of the Caribbean's best surf breaks, and boasts great beaches, from wave-washed Playa María to reef-protected Playa Barrero (see p39), where colorful fishing boats line the sands. Accommodations range from simple campsites to chic boutique hotels, including the

every July with its fiesta patronal (see p42) - a festival honoring its

patron saint (see pp24-5).

stately Hotel Horned Dorset Primavera (see p115); lively beach bars and eateries provide great perches from which to enjoy the sunsets. @ Map B3

# Aguada This historic town

is claimed by locals to be the site where Christopher Columbus stepped ashore in



Lighthouse at Rincón

1493, although the residents of Aquadilla (see p78) make a similar claim. In the center is the Iglesia San Francisco de Asís, with its lovely stained-glass windows, and the former train station. which is now home to the Museo de Aguada, an impressive history museum. If possible, time your visit for mid-November, when locals

parade to honor Columbus' arrival. 

Map B2 • Museo de Aguada: Av Nativo Alers 7: 787 868 6300: open 8am-noon & 1-4pm Mon-Fri

Plaza Colón, Mayagüez A large square in the center of Puerto Rico's third-largest city. Plaza Colón is adorned with a magnificent Neo-Classical town hall and a clock tower, a large statue of Christopher Columbus, and various other bronze statues. Locals gather to play dominoes in the shade of jacaranda trees that burst into purple bloom in spring. The Teatro Yagüez, a block north, is worth a visit for its Neo-Classical pillars and Art Nouveau windows and dome. Map B4 • Teatro Yagüez: Calle

McKinley; 787 833 5195; open 8am-



Plaza Colón's town hall





The elegant Horned Dorset Primavera

Horned Dorset Primavera This hacienda-style hotel. which is part of the prestigious Relais & Chateaux chain and is named for a species of English sheep, stands over its own small beach at Rincón. You don't have to stay in the luxurious accommodations here to enjoy the seafront restaurant, which serves gourmet cuisine and has a formal dress code. Visitors can also sign up for a yoga class in the open-air pavilion (see p115).

Monument to the Lace Weaver, Moca

Moca is known as the center of mundillo lace production

Moca

## **Humpback Whales**

These marine mammals can grow to 50 ft (15 m) long and weigh up to 40 tons. Virtually the entire population of 12,000 North Atlantic residents migrate to warm Caribbean waters during the winter to mate and give birth. Humpbacks frequently "breach," or throw their bodies out of the water and splash down on their backs. Males also sing during the mating season; the complex songs change every year. In summer, the creatures return north to feed on krill and small fish.

in Puerto Rico, where it is still made in a traditional manner at family workshops (see pp46-7). The Museo del Mundillo explores this popular. centuries-old art form. The town hosts the Mundillo Festival each June and the main plaza honors the tradition with a Monument

to the Lace Weaver, @ Map B2

 Museo del Mundillo: Calle Barbosa 237: 787 877 3815; open 9am-1:30pm Tue-Fri, 9am-4pm Sat; adm; www.museodel mundillo.ora

# Whale-Watching

Humpback whales pass through the Mona Passage from December to March en

route to and from warmwater mating and calving zones. Whale-watching trips depart Rincón (see p110), but the giant marine mammals can

also be seen from shore. You can use the giant binoculars at El Faro lighthouse, where whales are

often seen within 660 ft (200 m) of shore. There are few wildlife experiences as thrilling as this. Map A3 • El Faro: Area Recreativa del Faro, Rincón: open 8am-4pm

#### Dr. Juan A. Rivero Zoo

This spacious, imaginatively landscaped zoo delights visitors with its collection of more than 300 species of animals and birds from throughout the tropics. Elephants, rhinos, and zebras wander a safari park here, while lions, leopards, and Bengal tigers prowl their own arenas. An enclosure for chimpanzees.

a children's park, and camel rides help keep kids enthralled.

Map B4 • Carretera 108. Mayagüez

• 787 834 6330, 787 834 8110 • Open 8:30am–5pm Wed–Sun • Adm

## Isla Mona

This uninhabited isle a few miles west of the main island is fringed by soaring cliffs. The wildlife refuge protects the nesting sites of boobies, tropicbirds, and other seabirds, as well as marine turtles. Iguanas crawl the sun-baked surface of the island, which is studded with cacti and riddled with caves. One of two trails leads past a former mine, and you can camp overnight with a permit. The crystal-clear waters and coral reefs guarantee good diving. Hire a boat in Rincón for the 2-hour trip here. 
Map A4

## Cabo Rojo

"Red Cape," named for its reddish cliffs, is topped by a hexagonal Neo-Classical lighthouse, Faro Los Morrillos, built here in 1881. The wave-battered cape shelters a rocky, whitesand beach that is backed by marshy salt flats offering great bird-watching opportunities. It is advisable to stay away from the unstable clifftops. ® Map B6



Faro Los Morrillos, Cabo Rojo

## A Walk Around San Germán

#### (Early Morning

(3) Half a day is enough to see the main sights of this historically significant town. Begin on the east side of Plaza Santo Domingo (see p24) with a trip to the Spanish-mission style Iglesia Porta Coeli (see p24). View the fascinating collection of carved wooden saints in the religious art museum housed here. Afterwards, admire some of the restored 19th-century gingerbread-style mansions in the streets around the plaza and on nearby Calle Dr. Santiago Veve and Calle Ramos. A highlight is Casa Morales (see p25), a quintessential Victorian design, on the northeast corner of the plaza.

## Mid-Morning

Back in the plaza, walk west along Calle Ruiz Belvis to Plaza Francisco Mariano Quiñones (see p25), passing the alcaldía (town hall) en route. The tree-shaded plaza is graced with wrought-iron lamp posts and has benches where you can relax, study the park's topiary bushes, and take in the local life. Enter the Iglesia de San Germán de Auxerre (see p25), which dates from 1739 - be sure to note the church's beautiful tromp l'oeil ceiling. Continue along Calle Dr. Santiago Veve to view the Casa Lola Rodríguez de Tió (see p25), home of patriotpoet Lola Rodríguez de Tió. After all the sightseeing, head to the popular Mike's Steak House (see p79) for its excellent chargrilled steaks and seafood, or to Chaparritas (see p79) for some Mexican fare.







Left A wading bird at Boquerón Bird Refuge Right Marine turtle

# **Mildlife-Viewing**

# Whale-Watching

The gargantuan humpback whales feed in the Northern Atlantic but migrate in winter to warm Caribbean waters to mate and give birth. February is the peak month for viewing them in the Mona Passage (see p110).

# Boquerón Bird Refuge

This coastal wetland, part of the Bosque Estatal de Boquerón, is a superb place for spotting migratory waterfowl, wading birds, and hawks. Blinds (covered areas to disguise bird-watchers) enhance your experience. 

Map B6 • Carretera 301 Km 5.1, Boquerón • 787 851 7258 • Open 8am-4pm Tue-Sun

# Bahía de Fosforescente

This lagoon, not to be confused with a bay of the same name off Vieques, glows due to the microscopic organisms that emit light when disturbed. Glass-bottomed boat trips depart La Parquera (see next page).

#### Manatees

These huge vegetarian marine mammals (see p54) can be seen swimming in coastal lagoons around Boquerón and La Parguera. They are difficult to spot, so a sighting is a rare treat.

#### Mona Iguanas

The charcoal-brown Mona Iguana (see p55) is endemic to Isla Mona. This egg-laying reptile is easily spotted as you walk the island's trails.

# Red-Footed Boobies

Isla Mona is a nesting site for red-footed boobies – large seabirds with salmon-colored feet. They nest on the ground and display relatively little fear of humans.

## Marine Turtles

Several beaches on Isla Mona and Isla Magueyes are nesting sites for leatherback and other marine turtles (see p54). These endangered creatures face numerous threats, including marine pollution.

# Tropical Agricultural Research Station

This facility on the University of Puerto Rico's western campus occupies a former plantation. Self-guided trails lead through one of the world's largest tropical botanical gardens.

Map 84 • Av Pedro Albizu Campos 2200, Mayagüez • 787 831 3435

• Open 7am–noon & 1–5pm Mon–Fri

# Dolphins

These charming and playful marine mammals (see p54) are a joy to see. They accompany fast-moving boats, leaping in and out of waves at the bow.

#### Corals

The waters around Isla Desecheo (see p70) abound with colorful coral species, including brain corals, boulder corals, and 6-ft- (2-m-) tall sea fans. Sponges are a highlight here. © Map B1





Left Scuba diver encountering a jelly fish Right Playa El Combate

# Outdoor Activities

Surfing
Rincón is the perfect place
for surfing, and its mix of breaks
makes it ideal for beginners or
experts. Several outfitters rent
boards and offer lessons for all
levels (see p110).

Kayaking

Several hotels in Rincón, such as the Horned Dorset Primavera (see p115), provide one- and two-person sea kayaks for paddling around reef-protected ocean waters. 

Map A3

Jogging at Rincón

Rincón's endlessly long beaches are ideal for casual runs, with the bonus of fantastic scenery and plenty of waterfront bars and restaurants along the way if you need to take a break (see p73).

Scuba Diving

Isla Desecheo (see p70) is a favored spot for diving, although it requires an hour-long boat ride from Rincón. A B-29 bomber off Aguadilla is closer to shore and equally exciting (see p110).

Hiking on Isla Mona

This island has two hiking trails, which are good for viewing mona iguanas, red-footed boobies, and frigatebirds up close, as well as century-old mining equipment. Visit some of the island's remote beaches between May and October to spot marine turtles nesting.

Bird-Watching at

The seasonal lagoons of the Las Salinas salt flats draw American oystercatchers and thousands of other waterfowl. There is a watch-tower that provides good views. 

Map H5

Strolling Playa El Combate
Stretching for several miles,
this slender beach is a pleasure
to walk along, but you'll want to
avoid dusk when no-see-ums
(see p 109) are active. 
Map B5

Jet-Skiing at La Parguera
On weekends and holidays,
locals flock to this coastal resort
village, where jet-skis can be
rented to buzz around the
inshore lagoons. 

Map C5-C6

Swimming at Bahía de Fosforescente

Take a kayak trip and swim at night in Bahía de Fosforescente for a surreal experience. You'll be amazed to see yourself glow with an eerie halo. ® Map C5-C6

- Paradise Scuba & Snorkeling Center
- 787 899 7611 Adm www.paradise scubasnorkelingpr.com

Snorkeling

Marine life is abundant amid the colorful coral reefs off La Parguera. The underwater world is easily seen while snorkeling in shallow water close to shore.

Map C5 • Paradise Scuba & Snorkeling Center • 787 899 7611 • Adm • www. paradisescubasnorkelingpr.com









Left Boats docked at La Parguera Center Aguadilla's plaza Right One of the beaches at Boquerón

# Best of the Rest

#### San Sebastián

This hill town is an important center of coffee production. The surrounding mountains feature mogotes (conical peaks) and a waterfall. 

Map C3

## Hacienda El Jibarito

Learn about coffee production at this restored coffee finca (farm). Guided hikes and bird-watching excursions are also on offer. 

Map C3 • Carretera 445 Km 6.5, San Sebastián • 787 280 4040 • www.haciendaeliibarito.com

#### Corozo Salinas

Glistening mountains of salt and evaporating pools lie beside vast salt flats inland of Bahía Salinas. An educational center has displays. 

• 787 254 0115 • Open 8am-5pm Mon-Fri

# Playa El Combate

This slender beach is named for a battle in 1759 between two communities that fought for rights to adjacent salt flats. It gets crowded on weekends and holidays. 

Map B5

## Boquerón

A former fishing village, Boquerón today derives its income as a laid-back resort. Enjoy its two pleasant beaches and the many street stalls selling oysters – a local specialty.

Map B5



This town's gorgeous bay setting is best viewed from the seafront boulevard. A monument in Parque Colón stands where Christopher Columbus supposedly landed in 1493. 

Map B2

# Bosque Estatal de Boquerón

This state preserve protects mangrove and dry tropical forest, and is replete with endemic wildlife. You can spot birds at the Boquerón Bird Refuge (see p76) or hire boats in La Parguera to explore the lagoons. ® Map B6

# La Parguera

Set in a bay studded with mangrove-fringed cays, this bustling resort is popular for its bars and restaurants, and trips to Bahía de Fosforescente (see p77). 

Map C5

# Sabana Grande

This town, famous for its thatch-palm baskets and other goods, hosts the Petate Festival in December. The Sanctuary for the Virgin Mary here

is a pilgrimage site.

• Map C5

# Isla Magueyes

Boat trips from La Parguera drop you on this island, where iguanas are easily spotted. The dive sites here are frequented by sharks. © Map C6





#### **Price Categories**

For a three-course meal for one with half a bottle of wine (or equivalent meal), taxes, and extra charges. \$ under \$10 \$\$ \$10-\$20 \$\$\$ \$20-\$30 \$\$\$\$ \$30-\$40 \$\$\$\$ over \$40

Left Aqua al Cuello's seaside setting Right The family-run La Casita

# Restaurants

Agua al Cuello
Enjoy the sunset as you
dig into the seafood and steaks
served here. There is live music
on Saturday nights and Sunday
evenings. 
Map B5 • Bahía Salinas
Beach Resort & Spa, Carretera 301
Km 11.5, Boquerón • 787 254 1212
• Open 8am-10pm Wed-Sun • \$\$

#### Las Cascadas

Set in a parador, this is a great breakfast spot; try the omelet cascada. The dinner menu includes criolla dishes and lobster. Map B5 • Carretera 101, Boquerón • 787 851 2158 • Open 7:30–11:30am & 6–10pm Thu–Tue • \$\$

# Chaparritas

This Mexican cantina serves tasty fare, including filling burritos and enchiladas, Tex-Mex snacks, and spicy shrimps in tequila. 

• Calle Luna 171, San Germán • 787 892 1078 • Open 11am-11pm Thu-Sat • \$\$

# Horned Dorset Primavera

Dine on gourmet Frenchinspired cuisine in a romantic and elegant setting inside this hotel. Reservations are required and a strict dress code applies (see p115). Open noon-2:30pm & 7-9:30pm • \$\$\$\$\$

#### El Molino del Quijote

This romantic eatery boasts open-air oceanfront dining and great tapas and paella. © Map A3 • Carretera 429 Km 3.3, Rincón • 787 823 4010 • Open 11am-10pm Fri-Sun • \$\$\$

# Pampas

Meats are grilled at your table at this steakhouse, which also serves local dishes. Enjoy the live music on weekends.

Map B4 • Av Hostos 351, Mayagüez

787 831 0655 • Open 11am-11pm Tue-

# Mike's Steak House

Sat. 11am-8pm Sun • \$\$\$

A casual restaurant, Mike's Steak House is renowned for its quality chargrilled steaks. It also serves seafood. 

• Map C5

• Av Castro Pérez 132, San Germán • 787
892 3581 • Open 11am-11pm Mon-Fri, noon-11pm Sat, noon-9pm Sun • \$\$

#### El Castillo

This restaurant is known for its lunch buffets and international menu that features seafood and meat dishes with unusual sauces. 

Map B4 • Carretera 104 Km 0.3, Mayagüez • 787 832 3030

• Open 6:30am-midnight • \$\$

### Las Brasas at Rincón Beach Resort

This Mediterranean-themed restaurant specializes in nouvelle Caribbean dishes and has a large wine selection. © Map A3 • Carretera 115 Km 5.8, Rincón • 787 589 9001 • Open noon-8pm (to 9pm Thu-Sat) • \$\$\$

#### La Casita

This simple, family-run restaurant with an open-air terrace is known for its Puerto Rican plates. © Map C5 • Carretera 304 Km 3.3, La Parguera • 787 899 1681

Open 11am-10:30pm Tue-Sun • \$









Left An old fire truck at Museo Antiquo Parque de Bombas Right Museo Castillo Serallé

# South Coast

RAMED TO THE NORTH BY THE CORDILLERA CENTRAL, the narrow and relatively dry southern coastal plain has only a few good beaches, but draws nature-lovers with its wildlife-rich Bosque Estatal de Guánica and Bahía de Jobos, a mangrove forest best explored on a kayak. Ponce, the island's second-largest city, delights with its restored historic core and worldclass art museum. Divers marvel at The Wall - a dramatic coastal drop-off

with dozens of excellent dive sites that teem with marine life. History fans are drawn to the indigenous ceremonial site at Tibes, the time-warp sugar-processing town of Aquirre, and antique coffee plantations such as Hacienda Buena Vista.

# OSights

- 1 Centro Ceremonial Indígena de Tibes
- 2 Museo de Arte de Ponce
- Catedral de Nuestra Señora de la Guadalupe
- 4 Bosque Estatal de Guánica
- 5 Museo Antiguo Parque de Rombas
- 6 Hacienda Buena Vista
- 7 Museo Castillo Serallé
- The Wall
- Gilligan's Island
- **Central Aguirre**

Museo Castillo Serallé

JUADALUPE

ESTRELLA

Ponce







Centro Ceremonial Indígena de Tibes

## Centro Ceremonial Indígena de Tibes

This pre-Columbian site in the hills north of Ponce was only unearthed in 1975, when floodwaters revealed the Taíno ruins. Guides take visitors on tours that lead past 12 bateyes – ceremonial ball courts – as well as petroglyphs and an ancient cemetery. The site was inhabited by the Igneri, a pre-Taíno tribe, and artifacts of both cultures are exhibited in a museum here, which shows a 30-minute video and displays an adult skeleton in the fetal position (see pp22–3).

Museo de Arte de Ponce
More than 3,000 works of
art by European masters and
well-known painters from North
and South America, along with
Puerto Rican art spanning three
centuries, are displayed at this
spectacular museum. Works by
Rodin, Delacroix, Gainsborough,
and Puerto Rico's foremost
artists are among the permanent
displays, but the museum is
most famous for Lord Frederic
Leighton's eye-catching Flaming
June (see pp26–7).

# Catedral de Nuestra Señora de la Guadalupe

This grand cathedral, with its striking, twin-spired, Neo-Classical facade, was designed by architects Francisco Porrata Doría and Francisco Gardon in the 1930s and built on the site of a building that was destroyed in the 1918 earthquake. Rising over Plaza Las Delicias, the white and duck-egg-blue church honors the city's patron saint, the Virgin of Guadalupe. The interior boasts stained glass windows, a grandiose alabaster altar, and a huge pipe organ installed in 1934. 

Map F5 • Plaza Las Delicias, Ponce • Open 6am-1:30pm Mon-Fri, 6am-noon & 3-8:30pm Sat-Sun

## Bosque Estatal de Guánica

Guánica State Forest protects acres of dry deciduous forest spanning the east and west shores of Bahía Guánica. Its mosaic of habitats comprises moist and shady ravines and exposed ridges, and the flora and fauna is replete with mangrove swamps. Spanish moss and mistletoe festoon tree branches, and agaves and cacti pierce the sun-baked soils. More than 100 bird species flit among the branches, thimble-size frogs hop around underfoot, iguanas scurry about the leaf litter, and marine turtles lay their eggs in pristine sands. The forest has 36 miles (58 km) of trails, @ Map D6



Hiking at Bosque Estatal de Guánica

# Ponce Massacre

Nationalist sentiment against US occupation boiled over on March 21, 1937 during a proindependence rally in Ponce's Plaza Las Delicias. When the nationalists began singing the Puerto Rican national anthem, armed police opened fire, killing 17 civilians. Two policemen were also killed in the melee, now known as the Ponce Massacre.

# Museo Antiguo Parque de Bombas

This photogenic Arabesque structure, on the east side of Plaza Las Delicias, served as the city's fire station for over a century. Now a museum, it hosts an antique fire truck and 19th-century hand-pulled water tanks. Other exhibits poignantly recall a fire in the US Army's artillery store in 1899 that threatened to destroy Ponce; the fire-fighters disobeyed orders to retreat and saved the city. ® Map F6 • Av Marina and Av Cristina, Plaza Las Delicias, Ponce • 787 284 3338 • Open 9:30am-6pm

#### Hacienda Buena Vista

This coffee plantation in the hills north of Ponce dates from 1833 and features an original hydraulically operated processing mill, complete with giant water

wheel and water-powered turbine. The former slave quarters, storage sheds, and the owner's house are all furnished with original 19th-century pieces. The gift shop sells coffee and preserves from fruit still grown here. 

Map F5 • Carretera 123 Km 16.8 • 787 722 5882 (Mon-Fri); 787 284 7020 (Sat-Sun) • Open Wed-Sun; guided tours by appointment • Adm • www.fideicomiso.org

#### Museo Castillo Serallé

This majestic Spanish Renaissance-style mansion stands atop El Vigía Hill, high above Ponce. It was built in the 1930s by the Serralles family, owners of the Don Q rum distillery. Guided tours lead through rooms filled with hand-carved period furnishings and paintings, and a permanent exhibit explores Puerto Rico's sugarcane and rum industries. The lush, landscaped gardens and courtyards offer panoramic vistas over Ponce.

Map F5 
 Calle Vigía 17 
 787 259 1774

• Open 9:30am–6:30pm Tue–Sun • Adm

# The Wall

The continental shelf along Puerto Rico's south coast plunges into an abyss that is like an underwater Grand Canyon. This dropoff – "The Wall" – extends along



The striking Museo Antiguo Parque de Bombas, Ponce





Boats anchored at Gilligan's Island

22 miles (35 km) of coast between Ponce and La Parguera (see p78), and offers great diving. Beginning at a depth of just 50 ft (15 m), the steep drops and canyons, which are studded with coral formations, teem with marine life. © Map C6-F6

#### Gilligan's Island

This uninhabited mangrove-fringed cay, named for its similarities to the island in the popular US sitcom *Gilligan's Island*, lies less than half-a-mile (1 km) offshore of Bosque Estatal de Guánica. It is rimmed with beaches that dissolve into turquoise shallows where conditions are perfect for snorkeling. Restrooms and picnic tables serve day-trippers, who flock here on weekends. © Map D6

#### Central Aguirre

Built around the Central Aguirre Sindicate sugar refinery near Salinas in the late 19th century, this once-thriving company town had plantation-style houses, a theater, bowling alley, hotel, hospital, and even a golf course. The company closed in 1990 and the town has since been left to decay, but its ruins serve as a legacy of a once-glorious era. 

Map H6

#### **Walk Around Ponce**

## **Early Morning**

(1) Begin your half-day tour at Plaza Las Delicias, where you can admire the fountain and various statues, and explore the Museo Antiguo Parque de Bombas and Catedral de Nuestra Señora de la Guadalupe. Stroll around the plaza's perimeter to admire the 1847 townhall on the south side, and Romanesque 1899 Casa Armstrong Proventud on the west. Turn south along Calle Marina for the Casa de la Masacre de Ponce (see p86). This lovely colonial structure is now a museum honoring the 17 nationalists killed by police during the 1937 demonstration. Retrace your steps to Plaza Las Delicias and turn right onto Calle Cristina. Walk down a block to admire the imposing Neo-Classical Teatro La Perla (see p86), erected in 1941.

# Mid-Morning

One block further east. turn left onto Calle Salud. Ahead, on the southeast corner of Calle Isabel, and peruse the Museo de la Música Puertorriqueña (see p86). This museum is housed in an exquisite Art Nouveau building and displays fine exhibits tracing Puerto Rican music through the centuries. Walk west along Calle Isabel to the Museo de la História de Ponce (see p86), which features a scale model of the city among its historical exhibits. Back in the park, turn left for a gourmet lunch at the renowned Mark's at the Meliá (see p87). Don't forget to leave room for ice cream at

King's Cream (see p87).





Left La Cruz de Vigía Right Casa de la Masacre de Ponce

# Best of the Rest

# La Cruz de Vigía

This giant hilltop cross soars 98 ft (30 m) and has an observation tower offering fabulous views over Ponce. @ Map F5

• Calle El Vigía Final • Open 9:30am-5pm Tue-Thu. 9:30am-5:30pm Fri-Sun

#### Museo de la História de Ponce

The museum's exhibits trace the history of Ponce from the 17th century to the present day. Map F5 
 Calle Isabel 53 
 787 844 7071 • Open 9am-5pm Tue-Sun • Adm

### Casa de la Masacre de Ponce

Former headquarters of the Nationalist Party, this colonial structure was the site of a massacre by police in 1937 (see p84). 
Map F5 • Calle Marina & Calle Aurora • 787 844 9722 • Open 8am-4:30pm Wed-Sun

#### Teatro La Perla

This grandiose Neo-Classical theater (1941) features a balconv supported by Corinthian columns. Map F5 
 Calle Cristina & Calle Mayor

 787 843 4080 • Guided tours: 8amnoon & 1-4:30pm Mon-Fri • Adm

#### Museo de la Música Puertorriqueña

Browse through traditional Taino, Spanish, and African musical instruments displayed at this museum, which is housed in a pink building. @ Map F5 . Calle Salud, Ponce • 787 290 6617 • Open 8:30am-4:20pm Wed-Sun • Adm

# Guánica

US marines landed at this seaport during the Spanish-American war in 1898. A memorial recalls the event. @ Map D5

# Isla Caja de Muertos

This nature preserve protects endemic species and is popular for its beaches and great snorkeling conditions. 

Map G6

Island Ventures: 787 842 8546

### Reserva Nacional Bahía de Jobos

A kayak trail leads you through these mangrove forests, which teem with wildlife. @ Map J6

- Carretera 705 Km 2.3 787 853 4617
- Open 9am-4pm

# Museo Antigua Aduana

This former Customs House is now a museum dedicated to Samuel Morse, inventor of the Morse code. @ Map K6 • Calle Morse 65, Arroyo • 787 839 8096

Open 8:30am-4:30pm Wed-Sun

# Baños de Coamo

Many believe in the healing properties of these thermal mineral waters, and often bathe here. @ Map H5

 Carretera 546 Km 1. Coamo • 787 825 1150 • Open 10am-5pm • Adm





#### **Price Categories**

For a three-course meal for one with half a bottle of wine (or equivalent meal), taxes and extra charges

\$ under \$10 \$\$ \$10-\$20 \$\$\$ \$20-\$30 \$\$\$ \$30-\$40 \$\$\$\$\$ over \$40

Alexandra's fine interior

# Restaurants and Bars

La Cava Designed to resemble a 19th-century coffee plantation, La Cava has a changing nouvelle cuisine menu and a champagneand-cigar bar. @ Map F5 • Hilton Ponce, Av Caribe 1150 • 787 259 7676 • Open 6:30-10:30pm Mon-Sat • \$\$\$\$

La Terraza

This alfresco restaurant with lush gardens serves local and international fare and has a great lunch buffet. 
Map F5 • Hilton Ponce. Av Caribe 1150 • 787 259 7676 Open noon-3pm & 6:30-10:30pm • \$\$\$

Mark's at the Meliá

The French-Caribbean nouvelle cuisine at this acclaimed restaurant is divine. Owner Mark French was named "Chef of the Caribbean 2000." 

Map F5

- · Calle Cristina & Plaza Degetau, Ponce
- 787 284 6275 Open noon-3pm & 6-10:30pm Tue-Sat, noon-5pm Sun • \$\$\$\$

Alexandra

Creative dishes, such as grilled pork chops with pineapple chutney, are served in an oceanfront setting. 

Map D6 • Copamarina Beach Resort, Carretera 333 Km 6.5, Caña Gorda • 787 821 0505 • Open 6-10:30pm Sun-Thu, 6-11pm Fri-Sat • \$\$\$\$

El Ancla

Try the excellent seafood medley at El Ancla, which sits at the end of a pier overhanging the sea. 

Map F5 • Av Hostos 105, Ponce • 787 840 2450 • Open 11am-9:30pm Sun-Thu, 11am-11pm Fri-Sat • \$\$\$\$

Rincón Argentino

The cow-sign outside this restaurant gives the game away. This steakhouse in a restored colonial mansion specializes in meats a la parrillada (straight from the grill). 

Map F5 • Calle Salud 64. Ponce • 787 284 1762

Open 11:30am-midnight

El Sabor

This lunch counter in a hotel lobby gets packed with locals. Choose roast pork or crab meat served with rice, tostones (see p51), and beans, @ Map F5 • Fox Delicias Hotel, Calle Isabel 6963, Ponce • 787 290 5050 • Open noon-2pm • \$\$

Seaview Terrace

Enjoy Caribbean dishes served with flair at a candlelit table beneath the stars, @ Map L5 • Caribe Playa Beach Resort, Carretera 3 Km 112.1, Patillas • 787 839 6339 • Open 6-10:30am, noon-3pm & 6:30-9:30pm; dinner by reservation • \$\$\$\$\$

Costa Marina

This nautically themed restaurant stands on stilts over a mangrove lagoon and serves fresh seafood. 
Map H5 • Marina de Salinas, Carretera 701 Final, Salinas . 787 824 5973 • Open noon-9pm • \$\$\$\$

King's Cream

Try free samples of several tropical ice-cream flavors, such as coconut and guanábana (soursop), before deciding on one. 787 843 8520 • Open 9am-11:50pm • \$







Left A mountain retreat near Utuado Center Aibonito Right Drive through La Ruta Panorámica

# The Cordillera

"NCOMPASSING THE MOUNTAIN SPINE that runs the length of Puerto Rico, the Cordillera is accessed by a maze of winding roads that form the Ruta Panorámica. This well-signed route runs past historic plantation homes, lush forest preserves, and pretty lakes, and boasts fabulous views. Although the area's old-fashioned country way of life has given way to modernity, the pace here remains sleepy, enhancing the pleasure of a leisurely drive. The towns of Orocovis and Utuado are famous for their artisans, while Jayuya is a center of ancient Taino culture. Although accommodations are few. Hacienda Gripiñas, a historic coffee estate, makes a great base for hiking up Cerro Punta, the island's highest peak. To the west lies Maricao, a center of coffee-production renowned for its annual coffee festival.

## **Sights**

- 1 Reserva Forestal Carite
- 2 Aibonito
- Orocovis
- Barranguitas
- Hacienda Gripiñas **Bosque Estatal Toro**
- Negro 7 Utuado
- Cerro Punta
- 9 La Ruta Panorámica
- 10 Maricao





#### Reserva Forestal Carite

Combining primary and secondary forests, this preserve protects an important watershed in the Sierra de Cavey range. Feathery groves of bamboo and mist-shrouded dwarf forest here are festooned with mosses. This lush world entices with roadside picnic sites and 25 miles (40 km) of trails that are good for hikes and spotting around 50 species of birds, including the endangered endemic mountain hawk. Its proximity to San Juan draws crowds on weekends. Map K4 • Carretera 184 Km 27.5 • 787 747 4545 • Open 8am-5pm

#### Aibonito

At 2.400 ft (730 m) above sea level, this is the island's highest town. It is surrounded by alpine pastures - hence its nickname, "Switzerland of Puerto Rico" - and flower-growing is a major industry here. The Neo-Classical Iglesia San José (1897) graces the town's main square and features a gold-leafed wooden altar. The best time to visit is between late June and early July, during the flower festival, when Aibonito is ablaze with anthuriums, begonias, orchids, carnations, and roses. 

Map J4



Reserva Forestal Carite

Orocovis

This town is famous for its wood-carvers who produce santos (see p47). Visit the tiny Museo Orocoveño, which honors the craft of saint-carving and also exhibits Taíno artifacts. South of town, the Mirador Orocovis-Villalba is a lookout tower with stunning views of the coast. Map G4 • Museo Orocoveño: Carretera 155: 787 455 4217: by appointment

# Barranguitas

This pretty town is the birthplace of Luis Muñoz Rivera and his son Luis Muñoz Marín (see p31). The elder's home, Casa Muñoz Rivera, is now an interesting museum. The Baroque Iglesia San Antonio de Padua, standing over the town's plaza, has a noteworthy arched ceiling and fine stained-glass windows. Map H4 • Casa Muñoz Rivera: 787 857 0230; open 8:30am-4:20pm



Barranquitas' main plaza and Iglesia San Antonio de Padua



# •

#### Coffee

Puerto Rico's gourmet coffee, introduced to the region by Corsican immigrants in the early 1800s, is considered one of the best in the world. The cool, sunkissed mountains of the southwest boast well-drained, fertile soils – perfect conditions for coffee production. Puerto Rico produces and exports millions of pounds (kilos) of coffee beans.

# Hacienda Gripiñas

This former coffee estate. built in 1863, enjoys a magnificent setting at a 3,280-ft (1.000-m) elevation, at the base of Cerro Punta, Hikers will love this delightful base for exploring the mountains. The plantation home is now a parador (see p112) that offers guided hiking excursions, and coffee grown on the estate is served in the charming restaurant here. Evoking the atmosphere of yesteryear, this farm-hotel is worth a visit for a meal, even if you don't choose to stay (see p117).

### Bosque Estatal Toro Negro

This forest preserve protects over 10 sq miles (28 sq km) of rain-drenched cloudforest, whose waters feed tumultuous rivers and the sierra palms that line the roadside. Trails penetrate the forest from the Doña Juana Recreation Center, where you can pick up area maps. *Coquí* frogs abound, and the endangered Puerto Rican parrot is among the 30 or so bird species to be seen while hiking. Anglers with permits can fish for bass in the numerous lakes. © *Map F4* 

 Doña Juana Recreation Center: Carretera 143 Km 32.4; 787 999 2200; open 7:30am–4pm

#### Utuado

This peaceful town was an important 19th-century center for coffee production, which funded the building of the Neo-Classical Iglesia San Miguel Arcangel, completed in 1878, on the main square. Nearby Lago Caonillas, a serene lake, is a popular weekend escape for city folk seeking peace in the mountains. Reach it via the scenic Carretera 140. En route, stop off at the studiohome of artist couple Miguel and Olga Guzman. @ Map E3 . Studio of Miguel & Olga Guzman: Carretera 140 Km 17.7; 787 894 8765; by appointment

#### Cerro Punta

At 4,390 ft (1,338 m), this is the tallest peak on the island. It features a *mirador* (lookout tower) from which to enjoy spectacular 360-degree vistas. The steep and

narrow access road off Carretera 143 is daunting; park in the gravel lot at the base and hike the 656-ft (200-m) path to the top. The peak is studded with unsightly radio towers, but remains attractive thanks to an abundance of hibiscus bushes. Map Ed.





Hacienda Gripiñas





Mountain scenery near Utuado

La Ruta Panorámica A scenic route running across the island's mountainous interior, the Ruta Panorámica comprises dozens of roads spanning 166 miles (266 km) between the towns of Yabucoa and Mavaquez, Although convoluted, and with many iunctions, the route is wellmarked with brown "La Ruta" signs as it dips and rises and twirls through the spectacular landscape. Allow two days to cover the route end to end. You can enjoy simple meals and stock up on snacks at roadside colmados (see p112) along the way. ® Map B4-L5

#### Maricao

This pleasant town on the western flanks of the cordillera is nestled in the valley of the Río Maricao and surrounded by glossy coffee bushes that carpet the hillsides like green corduroy. Time your visit for mid-February and the annual Festival de la Cosecha del Café (coffee festival), when the town bursts into colorful life with folkloric dancing. Allow time for an intriguing side-trip to the local fish hatchery (Vivero de Peces Maricao), where fish are raised to stock the island's lakes. @ Map C4 • Maricao Fish Hatchery: Carretera 410 Km 1.7: 787 838 3710: open 8:30-11:30am & 1:30-3:30pm Thu-Sun

## Scenic Drive on La Ruta Panorámica

#### ( Day One

Begin at Yabucoa, in the southeast of the island. and head west along Carretera 182 to 181. From here, follow the "La Ruta" signs as you climb up into the Sierra de Cayey and through Reserva Forestal Carite, before dropping down to Cayey (see p92). Crossing the highway, turn left onto Carretera 1. The route ascends to Aibonito - explore the town center before continuing north to Barranquitas, with a diversion along Carretera 725 to Cañon de San Cristóbal (see p92) on the way. Explore the sites at Barranquitas, then head west along Carretera 143 to Bosque Estatal Toro Negro. Turn north onto Carretera 149 to see the Salto de Don Juan Cascade, which can be viewed from the road. A short distance further, turn left onto Carretera 144 for Hacienda Gripiñas and stay overnight.

# Day Two

Retrace your route to Carretera 143, stopping to visit the Museo Indígena Cemí outside Jayuya (see p92). Back on Carretera 143, head west to Cerro Punta. Hike the access path for good views, then continue along La Ruta to Adjuntas (see p92) - exit the town on Carretera 518. A web of well-signed, scenic roads leads to Reserva Forestal Maricao (see p92), where you can park at trailheads and hike. Descend on Carretera 120 to visit Maricao before ending your trip at Parador Hacienda Juanita, a charming old coffee estate (see p92).









Left Main plaza at Cayey Center Petroglyphs at Piedra Escrita Right Museo Indígena Cemí

# Best of the Rest

#### Cayey This town

This town, a center of tobacco production, is home to a campus of the University of Puerto Rico. The Museo de Arte Dr. Pío López Martínez on the campus displays works by local artists. © Map J4-K4

 Museo de Arte Dr. Pío López Martínez: 787 738 2161, ext 2209; open 8am— 4:30pm Mon–Fri, 11am–5pm Sat–Sun

# Cerro Maravilla

Topped by communications towers, this mountain has two stone crosses marking the site where two *independentistas* were murdered by police on July 25, 1978. 

Map F4 • Carretera 577, off Carretera 143

# Cañon de San Cristóbal

Although difficult to find (ask for directions), this canyon is the deepest gorge in Puerto Rico and features breathtaking cascades. Go on a guided hike. • Map H4

• Carretera 725 Km 5.1, Aibonito • San Cristóbal Hiking Tour: 787 857 2094

# Jayuya

This town hosts the Festival Indígena each November to celebrate ancient indigenous culture. The Museo Casa Canales regales the region's history.

Map F4 • Museo Casa Canales:
Carretera 144 Km 9.2; 787 828 4618; open 9:30am-4:30pm Mon-Fri; Adm

#### Orocovis

This lovely mountain town is known for its popular cultural festivals. 

Map G4

# Museo Indígena Cemí

Visit this museum to see Taíno exhibits, petroglyphs, and artifacts from local archaeological sites. 

Map F4 • Carretera 144 Km 9.3

787 828 1241 • Open 9am-4pm • Adm

#### Piedra Escrita

This huge rock beside the Río Saliente is engraved with pre-Columbian petroglyphs and can be viewed from a tower. 

Map F4

• Piedra Escrita, Carretera 144 Km 2.3

## **Adjuntas**

A town in the Valley of the Sleeping Giant, named for a nearby mountain formation, Adjuntas is famous for its citron, which is used in preserves. 

Map E4

# Reserva Forestal Maricao

Admire the beauty of this forest preserve from a hiking trail or from the four-story Torre de Piedra lookout tower on the main highway. 

Map C4 • Visitor Center: Carretera 120 Km 16.2 • Open 7am-2:30pm Mon-Fri, 8am-3:30pm Sat-Sun; Torre de Piedra: 8am-4pm

# Parador Hacienda Juanita

The most beautiful of the old haciendas in Puerto Rico welcomes day visitors. The estate still produces coffee (see p117).





#### **Price Categories**

For a three-course meal for one with half a bottle of wine (or equivalent meal), taxes, and extra charges. \$ under \$10 \$\$ \$10-\$20 \$\$\$ \$20-\$30 \$\$\$\$ \$30-\$40 \$\$\$\$ over \$40

Don Pedro at the historic Hacienda Gripiñas

# **10** Restaurants

Casa Bavaria
Visit this festive German beer garden for Teutonic fare, such as bratwurst and sauerkraut. It also serves local dishes and features live music on Saturday. 

• Carretera 155 Km 38.2, Morovis • 787 862 7818 • Open noon–8pm Sun–Thu, noon–10pm Fri–Sat • \$\$\$

# **Mofongo Criollo**

Enjoy local dishes in a rustic setting. The house special is mofongo (see p50) stuffed with seafood. 

Map H4 • Calle B 17, Barranquitas • 787 857 0480 • Open 11am-9pm • \$\$

#### Don Pedro

This plantation restaurant at Hacienda Gripiñas (see p117) has a romantic ambience. Stick to the Puerto Rican dishes and end your meal with the estate's coffee. 

Map F4 • Open 7-10am & 6-9pm • \$\$\$

# El Fogón de Abuela

The authentic Puerto Rican fare at this lakeside restaurant includes rabbit dishes, stews, and fricasseed chicken. 

• Carretera 612 final, Lago Dos Bocas, Utuado 
• 787 894 0470 
• Open noon7pm Fri, 11:30am-7:30pm Sat-Sun 
• \$\$\$

# Jungle Jane's

Enjoy hearty meals and lovely views over lush gardens from the terrace of this colorful restaurant, part of the Casa Grande Mountain Retreat (see p117). 

Map E3 • Open 8–11am & 6–9pm Mon–Fri, noon–5pm Sat–Sun • \$\$\$

# Aquarium

This modestly elegant restaurant specializes in seafood. It also serves a large selection of other Puerto Rican dishes.

Map E3 • Av Estéves 29, Utuado • 787 894 1500 • Open 11am-10pm • \$\$

# Lechonera el Mojito

Drop in at Guayate's largest lechonera (see p112) for some freshly roasted pork, served with all the trimmings. ® Map K4

- Carretera 184 Km 32.9, Guavate
- 787 738 8888 Open 8am-8pm \$\$

#### Casona de Juanita

In the Parador Hacienda
Juanita (see p117), this restaurant serves simple local dishes, such as cod with fresh vegetables, on a terrace surrounded by trees.

Map C4 • Open 8am-9pm Sun-Thu, 8am-10pm Fri-Sat • \$\$\$\$

#### El Dujo

You'll enjoy the *criolla* food prepared in a traditional manner here, but the highlights are the fanciful decor and good service.

Map F4 • Carretera 140 Km 7.8. Javava

• 787 828 1143 • Open noon-8:30pm Tue-Thu & Sun, noon-10pm Fri-Sat • \$\$\$\$\$

# Jajome Terrace

This airy eatery is surrounded by gardens, so enjoy fabulous views while you dine. The gourmet fare here includes delicious vegetarian dishes. ® Map K4

• Carretera 15 Km 18.6, Cayey • 787 738 4016 • Open 11am–6pm Thu, 11am–10pm Fri–Sat, 11am–9pm Sun • \$\$\$\$\$





Left Golf course at Four Points by Sheraton Palmas del Mar Resort Right Families at Playa Piñones

# **East Coast & Islands**

THE EASTERN SIDE OF THE ISLAND is dramatically different from the rest of Puerto Rico in several regards. It receives the brunt of the rainfall, feeding the lush rain forest of El Yunque, a tropical paradise that offers the island's best hiking. This is the domain, too, of high-end all-inclusive hotels, which are concentrated around Palmas del Mar in the south. The boating center of Fajardo is the gateway for excursions by ferry to the laid-back isles of Vieques and Culebra, which boast Puerto Rico's most sensational beaches and exausisite boutique hotels, and are fast evolvina

and exquisite boutique noteis, and are rast evolving as centers for nature-focused adventure trips.



Vieques' scenic shoreline

# **Sights**

- 1 Viegues
- 2 Culebra
- B El Yungue
- Playa Piñones
- 5 Río Grande
- 6 Luquillo
- 7 Reserva Natural La Cordillera
- 8 El Conquistador Resort
- Reserva Natural Las Cabezas de San Juan
- Palmas del Mar





A hiking trail at the lush El Yunque

Vieques

This idyllic island is fringed by fabulous beaches, the best of which became accessible to the public only in the early 2000s, after 50 years of use by the US navy. Parts of the island's wildlife refuge can be accessed by hiking and mountain-biking trails. In the island's only town, Isabel Segunda, locals on horseback outnumber cars, and there is a fort, lighthouse, and an art gallery. Try paddling a kayak at night at Bahía de Fosforescente for an experience you'll always remember. Better yet, take a nocturnal dip in the waters and watch yourself glow (see pp16-17).

# Culebra

Life on this lovely island, Viegues' smaller twin, revolves around the sleepy village of Dewey, US expatriates operate most businesses in town. many of which offer worldclass diving and snorkeling trips. The island's many white-sand beaches include Playa Flamenco (see p39), which is considered to be Puerto Rico's most beautiful. A quarter of Culebra is a wildlife refuge, and is good for spotting marine turtles and birds, and

manatees (see pp18-19).

Less than an hour's drive from San Juan, the El Yunque National Forest draws scores of city folk on weekends and holidays to hike wellmaintained trails that lead through sodden forests. The lowland

rain forest and upland

cloudforests teem

El Yunaue

with birds and riotously noisy coquís. A splendid visitors' center sets the scene for hikes along 36 miles (58 km) of trails, one of which ascends to El Yunque's highest point. Carry along some rain gear when hiking as clouds can form without warning and sudden deluges are common, notably in the afternoon (see pp14–15).

# Playa Piñones

Join the picnickers from San Juan at this popular beach on weekends, and dig into local favorites, such as *alcapurria* (see p51), served at the food shacks here. Traffic jams can be a nightmare, but the 7-mile- (11-km-) long Paseo Piñones Recreational Trail, running along the shore, grants access for pedestrians and cyclists. If you tire of sunning, trails lead into the wetlands inland of the beach. § Mao L2



A snorkeling trip off the coast of Culebra



# 9

# **Ousting the Navy**

During World War II, the US Navy began using Culebra and Vieques for target practice and amphibious assault training. On "red flag" days, locals were denied access to their own beaches. In the 1970s, they began "sit-ins" on the beach. Others even organized violent attacks on navy facilities. After being elected in 2000, Sila Calderón (the island's first female governor) campaigned for the navy's withdrawal, and in 2003, it finally withdrew.

## Río Grande

This beach resort was once a giant coconut and sugarcane plantation. Today it boasts magnificent golf courses and hotels lining lovely beaches. The river after which the resort is named winds through the nearby marshland and mangroves, which can be explored on boat trips. The town of Rio Grande comes alive with music and dance during the Carnaval Ciudad de El Yunque, held here each June. 

Map M2

# Luquillo

The beauty of this beachside town is enhanced by the brooding Sierra Luquillo mountains, which form a dramatic backdrop. The sand here melds into warm, reef-

protected waters that are great for snorkeling. Playa Luquillo has a section known as Mar Sin Barreras, which is equipped for handicapped visitors. Further east, wind-whipped Playa Azul and Playa La Selva are washed by breakers that are good for surfing. © Map N2 • Mar Sin Barreras: 787 889 4329; open 8:30am-5pm

### Reserva Natural La Cordillera

This group of coral cays, sprinkled across the Atlantic in a chain northeast of Fajardo, protects the nesting sites of seabirds and marine turtles. Dolphins are often seen on boat excursions from Fajardo, and the turquoise waters of the preserve are a snorkeler's delight. El Conquistador Resort has an exclusive lease on Isla Palominos, where watersports are offered for guests. 

\*\*Frin Go Breath Sajing and Sporteling\*\*

• Erin Go Bragh Sailing and Snorkeling Charters; 787 860 4401; www.egbc.net

# El Conquistador Resort

This fabulous hilltop resort in Fajardo overlooks Playa las Croabas and Vieques Sound, and with 910 rooms, is Puerto Rico's largest hotel. Every half an hour, water taxis depart the resort's marina for Isla Palominos, where



El Conquistador Resort's pool area



Reserva Natural Las Cabezas de San Juan

guests can enjoy watersports. The resort boasts a water theme park for guests only, but the hotel's casino and 18-hole golf course are open to the public (see p116).

#### Reserva Natural Las Cabezas de San Juan

This preserve, at the northeast tip of the island, protects lush mangroves and wildlife-rich lagoons. Manatees are seen in Laguna Grande, which glows with bioluminescence at night, and the many bird species found here include osprey, heron, and the Puerto Rican parrot. A trail leads to a lighthouse dating from 1882. © Map N2 • 787 722 5882

· Guided tours only · Adm

#### Palmas del Mar

This gated beachfront resort complex has a marina, shopping areas, tennis courts, an equestrian center, and two championship golf courses, all of which are open to the public. Accommodations at Four Points by Sheraton (see p116) are plush, and there are also rental villas and condominiums. Dive trips are offered from Marina de Palmas. © Map M5 • 787 852 8888 • www.palmasdelmar.com

# **Day Trip to Vieques**

#### Morning

 Start your day early and drive or take a taxi to Fajardo, arriving half an hour before the 9:30am ferry departure to Vieques (9am on Saturday and Sunday). Alternatively, you can fly to Viegues from San Juan with Vieques Air Link (see p105). In Isabel Segunda (see p16) turn left out of the ferry terminal and follow Calle Morropo uphill to the town's lighthouse and the Siddhia **Hutchinson Art Gallery** (see p17). Return to the waterfront and turn right onto Calle Benítez Guzman and head for Plaza Muñoz Rivera. Here, visit the Spanish-Renaissance style Parroquia Immaculada Concepción church, built in 1860, then continue up Calle Fuerte to Fort Conde Mirasol, housing the Vieques Art & History Museum (see p16), where you can learn about the island's past through interesting exhibits.

#### Afternoon

Return to the town center and pick up a pre-arranged scooter or Jeep rental. Head south to Esperanza (see p16) for a burger or pizza lunch at Bananas (see p99). Afterward, drive west, and on Carretera 200, turn left and follow the coast to Laguna Kiani (see p17). Take time to explore the mangrove boardwalk before continuing west to Green Beach (see p17). Spend the rest of your afternoon snorkeling or simply relax here. Drop in at the island's romantic Carambola (see p99) for a candlelit dinner before returning to Isabel Segunda to take the ferry

back to Fajardo.









Left Playa Vacia Talega Center A family hiking through El Yunque Right The ferry jetty at Vieques

# Best of the Rest

## Loíza Aldea

This coastal town began life as a slave settlement and remains a center for Afro-Caribbean culture. The Iglesia Espíritu Santo stands on the town plaza and is the oldest church in continuous use on the island. 

Map M2

# Carnival in Loíza Aldea

Loíza Aldea bursts into colorful life in late July for the weeklong Festival de Santiago Apóstol, a vibrant celebration of the island's African heritage.

# Bosque Estatal Piñones

This preserve protects a huge mangrove forest and has hiking trails. Kayaks can be rented to explore the lagoons. 

Map L2

• Piñones Ecotours: 787 253 0005

# Crab Festival, Maunabo

September each year, the town of Maunabo hosts a festival, with live music, street fairs, and stalls selling crab dishes. 

Map L5

# Kayaking

Opportunities for kayaking abound at Bahía de Fosforescente on Vieques (see p110), Bosque Estatal Piñones, and Reserva Natural La Cordillera (see p96).

#### Playa Vacia Talega

This beach has ancient sand dunes that were sculpted into fascinating formations by wind and surf and "cemented" in place over eons. 

Map L2

# Culebrita

Relax on Playa Tortuga or snorkel in the warm shallows, known as The Baths, at this tiny coral cay (see p19). 

Map R3

• Culebrita Adventure Eco-Tour: Ferry Dock, Culebra; 787 930 2111

## Sport Fishing

The north coast of Puerto Rico is a prime ground for catching marlin and other gamefish, and the shallows around Vieques and Culebra are good for bonefishing (see p110).

# Hiking

El Yunque National Forest (see pp14–15) has hiking trails that run through various rain forest habitats. For a contrast, hike the subtropical dry forests of Vieques Wildlife Refuge (see p16).

# Ferry Journey

The 1-hour journey between Fajardo and Vieques or Culebra is magnificently scenic, offering views of El Yunque and the islands of Vieques Sound.

Reserve your tickets in advance.

\*\*Ferry terminals: Fajardo: 787 863 3360; Vieques & Culebra: 787 801 0251





#### **Price Categories**

For a three-course meal for one with half a bottle of wine (or equivalent meal), taxes, and extra charges. \$ under \$10 \$\$ \$10-\$20 \$\$\$ \$20-\$30 \$\$\$\$ \$30-\$40 \$\$\$\$ over \$40

Colorful interior of Bananas

# **10** Restaurants

# Sandy's Seafood Restaurant & Steak House Despite its simple decor, this

steak house draws society figures with its seafood platters, shell-fish dishes, and paellas. © Map N2
• Calle Fernandez García 276, Luquillo •
787 889 5765 • Open 11am–11pm • \$\$\$\$

# Blossoms

This stylish oriental restaurant serves sushi and tasty teppanyaki dishes. 
Map N3
Av El Conquistador 1000, Fajardo 787
863 1000 • Open 6-11:30pm • \$\$\$\$\$

#### **Chez Daniel**

Visit this elegant restaurant (see p97) for its French-inspired dishes, including escargot. Leave room for the soufflé au Cointreau dessert. 

Map M4

Palmas del Mar, Humacao • 787 850
3838 • Open noon–3pm Fri–Sun, 6:30–10pm Wed–Mon • \$\$\$\$\$\$

## Bamboobei

A beachfront restaurant and lounge-bar serving seafood and Puerto Rican staples, Bamboobei gets busy on weekends when there's live music. 

• Carretera 187 Km 4.5, Piñones • 787 253 0948 • Open noon-11pm • \$\$\$

#### Bananas

A part of the Bananas Guesthouse, this lively beachfront restaurant and bar serves tasty burgers, salads, pizzas, steak, and seafood dishes, which can be enjoyed alfresco (see p113). © Open noon-9:30pm • \$\$\$\$

#### Chez Shack

This wooden hilltop haunt serves as a bohemian hangout, and on Wednesday nights, it buzzes with live reggae music. The menu includes barbecued ribs, baked crab, and fish fillets. 

Map P5 • Carretera 995 Km 1.8, Esperanza, Vieques • 787 741 2175

• Open 6-11pm Wed-Mon • \$\$\$\$

#### Carambola

This fine-dining restaurant exudes romance. Enjoy delicious gourmet Caribbean fusion cuisine by candlelight. 

Map P5 • Carretera 996 Km 4.3, Vieques • 787 741 3318 • Open 7–10am & 6–10pm • \$\$\$\$\$\$

#### bbh

Urbane travelers will love the chic white decor, healthy nouvelle dishes, and impressive wine selection at this restaurant.

Map P4 • Calle North Shore 1, Viegues

• 787 741 1128 • Open 8–10:30am & 6–10pm; bar from 4:30pm • \$\$\$\$\$

Bv reservation

## Brass Cactus

This friendly restaurant is favored for its burgers,
Tex-Mex dishes, and stiff drinks.

Map N2 • Carretera 3 Marginal,
Luquillo • 787 889 5735 • Open
11am-midnight • \$\$\$

# White Sands

Award-winning nouvelle cuisine is served at this alfresco restaurant on a wooden deck overlooking Fulladoza Bay. 

Map Q3 • Culebra • 787 742 3169 • \$\$\$





# **STREETSMART**

Planning Your Trip 102

General Information 103

Arriving in Puerto Rico

Getting Around 105

Sources of Information 106

Banking and Communications 107

Security and Health 108

> Things to Avoid 109

Tours and Special Interests 110

> Budget Tips 111

Eating and Accommodation Tips 112

> Places to Stay 113–117

# PUERTO RICO'S TOP 10







Left Visitors exploring Vieques Center A hat for sun protection Right Pharmacy

# Planning Your Trip

# Passports and Visas

All travelers must show a passport. Most European citizens, as well as Japanese and a few others need a non-refundable return ticket from outside the US to qualify for a 90-day visa. Travelers visiting under the Visa Waiver Program must register and pay a fee at https://esta.cbp.dhs.gov. Other nationalities must secure a visa, before traveling, from a US consulate or embassy.

#### Insurance

Get insurance for loss or theft of valuables as well as for medical purposes. Visitors intending to go scuba diving or spelunking must ensure that their policy covers these sports.

#### When To Go

The tourist season runs from December to April. This period is drier and cooler than the rest of the year, although January temperatures still average 77°F (26°C). Adventurous travelers may want to take advantage of low prices during the dangerous yet spectacular hurricane season (see p.103).

#### What To Take

Light cottons and breathable, drip-dry synthetics, along with mosquito repellent, sunscreen, and a hat, are recommended. Also carry along smart-casual clothes for dining and nightclubs,

swimwear, and a light jacket for winter nights or for visits to the mountains.

## How Long To Stay

Most visitors plan a holiday of a week to ten days, including time in San Juan, which takes three days to explore fully. Vieques and Rincón deserve two days each and Ponce, one day. Try to allow two weeks to take in the entire island, including its beaches and highlights from El Yunque to Arecibo.

#### Getting Married

At least two months' advance planning is required to wed in Puerto Rico. You will need to provide passports or identification cards. original notarized copies of birth certificates, and decrees of divorce or a spouse's death, if applicable. Blood tests and a medical examination by a Puerto Rican doctor are also required. Both parties must visit the Register Office to have documents authenticated and to obtain a marriage license, after which the marriage is official. Demographic Registry Office: 787 728 7980

#### Disabled Travelers

Modern hotels, restaurants, and public buildings have wheelchair access and special bathroom facilities. However, beyond San Juan, few sidewalks have wheelchair ramps; and obstacles such as potholes are bars to easy mobility. Luquillo Beach (see p96) has a wheel-chair ramp.

#### Traveling With Children

Puerto Ricans adore children. Most hotels allow children under 16 to stay with their parents for free; some may charge an extra-bed rate. Items such as baby food and diapers are easily available here. Children's car seats are not offered in rental cars.

#### Inoculations

Puerto Rico poses no serious health risks in terms of infectious diseases, except for dengue fever, which is transmitted by mosquitoes (see p 109). No proof of vaccinations is required for travelers, but it is advisable to have upto-date inoculations for Hepatitis A and B, tetanus, and typhoid.

# Further Reading

You'll gain a greater appreciation for Puerto Rico by reading about its fascinating history. Several books regale the struggle for independence and the ongoing effort to shape a post-colonial identity. When I was Puerto Rican by Esmeralda Santiago and Puerto Rico in the American Century by César Ayala are recommended.



Left Relaxing on the beach in December Right A local church

# General Information

Time Zone Puerto Rico is 1 hour ahead of US Eastern Standard Time (EST) and 4 hours behind Greenwich Mean Time (GMT), There is no Daylight Saving Time.

Electricity

The electricity supply works mainly on a 110volt system. Some outlets are 220 volts - these are usually marked. Plugs are the two-pin type, so visitors from Europe may need adaptors. Power cuts are frequent, but most tourist facilities are backed up by generators.

Opening Hours

Shops are usually open 9am-6pm Monday to Saturday; some are also open 11am-5pm on Sunday, Banks open 9am-3:30pm Monday to Friday and 10am-noon on Saturday. Museum hours vary - many are closed on Monday. Most offices and businesses open 8:30am-5:30pm Monday to Friday and close for lunch (noon-1pm).

**Public Holidays** Puerto Rico recog-

nizes all US federal holidavs in addition to its own commonwealthestablished ones. All public offices and many businesses stay closed.

Religion

Puerto Rico is predominantly a Catholic country, although the

church plays a limited role in daily life. Every town has a patron saint. and many Puerto Ricans venerate a preferred saint or saints. Adherents of santería (see p43) meld Catholic and African religious traditions. About 15 percent of Puerto Ricans are Protestant. Spiritualism is ingrained, especially among the lower-income classes.

Language

Spanish and English are both official languages. Spanish is spoken by everyone, and most people also speak and understand English.

Machismo

Machismo is mostly limited to flirtatious solicitations (often indiscrete or vulgar) to women, but can also include expressions of bravado or even aggression intended to demonstrate male pride.

Climate

Puerto Rico is warm all year round. The best weather occurs from December to April, while the rest of the vear is rainier and hotter. Hurricane season is from June to November.

**Embassies and** Consulates

Many countries maintain consulates in San Juan and can provide assistance to travelers with lost or stolen passports, legal issues, or other

emergencies. Canadian and UK consular affairs are handled by offices in Florida. ® Canadian Consulate: (305) 579 1600 UK Consulate: (305) 374 3500, askmiami@fco.gov.uk

Gavs and Lesbians

Gav and lesbian rights are protected by US federal law. The gay community is fairly overt in cosmopolitan San Juan and Boquerón, while the lesbian scene remains largely hidden. The rest of the island is conservative.

#### Public Holidays

Jan 1 (New Year's Day); Jan 6 (Epiphany); Jan 11 (Birthday of Eugenio María de Hostos); Jan 19 (Martin Luther King Day); Third Mon in Feb (President's Day); Mar 22 (Emancipation Day); Good Friday in Apr; Third Mon in Apr (José de Diego Day); Last Mon in May (Memorial Day); Jul 4 (US Independence Day); Third Mon in Jul (Luis Muñoz Rivera's Birthday); Jul 25 (Constitution Day): Jul 27 (José Celso Barbosa's Birthday); First Mon in Sep (Labor Day); Second Mon in Oct (Columbus Day); Nov 11 (Veterans' Day); Nov 19 (Discovery of Puerto Rico Day); Fourth Thu in Nov (Thanksgiving Day); Dec 25 (Christmas Day)







Left A white tourist taxi Right A cruise liner at San Juan

# Arriving in Puerto Rico

# By Air from Europe

Virgin Atlantic offers direct flights once a week between London Gatwick and San Juan. Iberia offers direct flights to Puerto Rico from Madrid. Several major international airlines fly from Europe to Miami and New York, where you can take a connecting flight to Puerto Rico.

#### By Air from North America

Several airlines, such as American Airlines, Delta, and Continental, offer direct flights to Puerto Rico from gateways throughout the US. Air Canada also offers direct services from Canada.

#### Airfares

Airfares vary widely, so compare quotes from Internet suppliers, airlines, and travel agents. Some wholesalers and charter-flight companies offer the best airfare and hotel packages.

#### Luis Muñoz Marín International Airport

San Juan's airport, which is the busiest in the Caribbean, is only a short taxi ride from the city's hotel strip. It has two terminals – the Main Terminal and the American Airlines Terminal – both of which together receive direct flights from more than 20 US cities. Luis Muñoz Marín International

Airport is the Caribbean's main hub for connecting flights to other islands.

• Map U2 • 787 791 1014

• www.san-juan-airport.com

#### Other Airports

Some international flights arrive at San Juan's Isla Grande Airport, close to Old San Juan, Condado, and the cruiseship port. This airport is mainly used for flights to Vieques (see pp16–17) and Culebra (see pp18–19). A few flights also arrive at airports in Aguadilla (see p78), Mayagüez (see p72), and Ponce (see p82). Sisla Grande Airport: Map U2

#### Touts

Hordes of touts often await arriving travelers outside baggage claim, and offer a variety of services such as money exchange, rental cars, and illegal taxis. It is always sensible to decline these offers. Visitors arriving on prebooked holiday packages are met by bona fide representatives.

# Changing Money at the Airport

Puerto Rico uses US dollars. If you arrive in possession of Canadian dollars or euros, the airport is a good place to change money. There are foreign exchange bureaus in the arrival halls at San Juan's airport, as well as an ATM, but this may be empty during high season.

#### Airport Taxis

White tourist taxis are available outside baggage claim at each terminal. They charge set rates according to zones - \$10 to Isla Verde: \$15 to Condado: and \$19 to Old San Juan. Several larger hotels offer shuttle-van service for guests. Journey time from the airport to Old San Juan is 30 to 45 minutes, depending on traffic. @ Puerto Rico Tourist Taxi • 787 969 3260

www.cabspr.com

#### Arriving by Sea

San Juan is the home port of more than 20 cruise ships run by popular cruise lines such as Royal Caribbean and Carnival that depart for cruises around the Caribbean. A large number of other Caribbean cruise ships include San Juan on their itineraries, and stay one or two nights in port. @ Royal Caribbean: www.rovalcaribbean.co.uk . Carnival: www.carnival.com

#### Ports of Entry

Official ports of entry for independent sailors are San Juan, Aguadilla, Fajardo, Mayagüez, and Ponce. All arriving vessels must be inspected, and each arriving individual must have a passport and have already completed the online ESTA application or have a valid visa where necessary (see p102).







Left A rental car Center A colorful bus in San Juan Right A Cape Air plane

# Getting Around

Internal Flights Cape Air offers regular connections between Luis Muñoz Marín International and Ponce, Viegues, and Mayagüez. Viegues Air Link flies from Isla Grande Airport to Viegues and Culebra, and Seaborne Airlines links San Juan and Viegues, @ Cape Air: 1800 352 0714 or 508 771 6944; www.capeair.com • Viegues Air Link: 1888 901 9247; www.vieauesairlink.com Seaborne Airlines: 877 772 1005 or 787 977 5044: www.seaborneairlines.com

#### Long-Distance Buses

Although large buses serve metropolitan San Juan, there is no scheduled long-distance service. Travel between island towns is by small públicos (see below). However, private operators like American Tours of Puerto Rico and Rico Sun Tours offer trips around the island in modern, air-conditioned buses with toilets and reclining seats. ® American Tours of Puerto Rico: 787 547 1819 • Rico Sun Tours: 787 722 2080: www.ricosuntours.com

**Públicos** 

Públicos, or gua-guas (buses), are privately operated minibuses that are the staple for travel throughout Puerto Rico. They usually depart from each town's main plaza and can be hailed anywhere along their

routes. Públicos make frequent stops and are a cheap way to travel locally.

#### City Public Transport

The Metropolitan Bus Authority runs a reliable bus service in San Juan: the brightly colored bus stops are clearly marked "parada" (bus stop) and fares are 75c. The rapidtransit Tren Urbano, which connects San Juan's business and Bavamón districts, operates from 5:30am to 11:30pm. There are free trollevs in Old San Juan and Isla Verde districts, and in downtown Ponce, Elsewhere, públicos provide bus services. & Metropolitan Bus Authority • 787 767 7979 • www.dtop.gov.pr/ ama/rutas.htm

Taxis

Taxis are easily available within San Juan and major cities. Fares within San Juan are zoned. Not all non-zoned taxi drivers use their meters, preferring to charge a set fare. Linéas (or colectivos) private taxis in which you share rides with other passengers operate in many towns.

Car Rental

Most major car rental companies have offices at the airport, in San Juan, and in larger cities. It is wise to reserve a car ahead of your arrival. Scooters can be rented on Viegues and Culebra.

Driving

Driving in Puerto Rico requires extreme caution. While the island has an extensive road system and good signage, many drivers disregard traffic regulations and towns can get congested. When trying to find a destination, be aware that the Km figure in an address is a distance marker.

Walking

Walking is the best way of exploring Old San Juan and Ponce's historic downtown, so remember to wear comfortable shoes. It is advisable to carry drinking water.

By Bicycle

The serene islands of Viegues and Culebra, and the Rincón area, are ideal for exploring by bicycle. You can rent one from Viegues Adventure Company. (See also p36.) Vieaues Adventure Company • 787 692 9162

By Boat

The Port Authority's ferries depart Fajardo for the islands of Viegues and Culebra several times daily, but there is no service between Viegues and Culebra. Car ferries also serve the two islands. Private boats can be chartered at marinas. @ Puerto Rican Port Authority . Faiardo: 800 981 2005 or 800 863 0852: Vieaues: 787 741 4761: Culebra: 787 741 3161





Left Store selling local publications Right International and local newspapers and magazines

# O Sources of Information

#### Tourist Offices Abroad

The Puerto Rico Tourism Company has offices in the US, Canada, UK, and Spain that provide brochures, maps, and general information on attractions, activities, and accommodations. For more detailed information, consult independent travel agencies and websites (see below). 

\*\*Puerto Rico Tourism Company: 800 866 7827 (US)

- (416) 368 2680 (Canada)
- www.seepuertorico.com

#### 2 Local Tourist Offices

There are local tourist offices scattered around the country, with the main Puerto Rico Tourism Company information bureau in San Juan. Specialist tour operators are also good sources for maps, brochures, and personalized travel advice. There are very few tourist information offices outside San Juan. Puerto Rico Tourism Company: Map V6; La Casita, Pier 1, Old San Juan: 721 2400 (San Juan) • 841 8044 (Ponce) • 823 5024 (Rincón) • 787 741 0800 (Viegues) • www. gotopuertorico.com

# Local Tour Operators

Found throughout the country, local tour operators are often the most reliable sources of information about

sightseeing and activities related to specific regions and destinations.

#### Websites

A huge amount of information about the country is available online. Google and other search engines are useful means of locating any specific information vou may need, such as weather conditions, the cost of flights, or the availability of sporting activities. Try logging on to www.seepuertorico. com, www.puertoricoday trips.com, and http:// welcome.topuertorico.org.

#### Maps

- There are several good maps of the country, the best published by International Travel Maps and Books. The best outlet for maps in San Juan is Cronopios.

  © International Travel Maps and Books: www.itmb.com
- and Books: www.itmb.com

   Cronopios: Map U6;

  Calle San Jose 255,

  San Juan: 787 724 1815

# English-Language Newspapers

The Puerto Rico Daily Sun is also available online (www.prdailysun.com). The weekly Qué Pasa Magazine has useful tourist information, and The Vieques Times is published monthly.

# Local Publications

Several daily Spanishlanguage newspapers compete, including *El*  Nuevo Día, Vocero, and Primera Hora. Several towns also publish their own local newspapers – most are available online.

#### Bookstores

Several bookstores in San Juan, such as La Tertulia and Borders, have a good range of guidebooks, maps, and other travel-related literature. Hotel gift stores are also good sources. © La Tertulia: Map V6; 305 Recinto Sur, Old San Juan; 787 724 8200 • Borders: Map T2; Av Franklin Delano Roosevelt 525, Hato Rey, San Juan; 787 777 0916

#### Guides

There are many well-informed and qualified guides available in Puerto Rico, although some individuals offering their services can be a nuisance. Ask your hotel concierge or local travel agencies for a recommended and reliable guide. Many taxi drivers also hire themselves out as guides.

#### Libraries

San Juan's Biblioteca Nacional has a vast array of books, maps, and documents, but they are mainly in Spanish. Most of the other towns also have libraries. So Biblioteca Nacional: Map W6 • Av Ponce de León 500, San Juan • 787 725 1060 • Open 8am-4:30pm





Left Local phone card Center A public phone booth Right Credit card

# **Observing and Communications**

The US Dollar
The US dollar (\$) is
the local currency, sometimes referred to as the
peso or dolar by locals.
The dollar is divided into
100 cents (centavos or
chavitos to locals), with
coins in denominations
of 1, 5, 10, 25, and 50
cents, and notes of 1, 2,
5, 10, 20, 50, and 100
dollars in circulation.

# Foreign Currencies

Some tourist entities may accept payment in Canadian dollars and Euros, although these are the exception. Major foreign currencies can be exchanged on the island at banks, casas de cambios (see below), and hotel reception desks.

#### Banks and ATMs

Puerto Rico has many US- and foreign-owned, as well as local, banks. Most will change foreign currencies at the official rate. Opening hours are typically 9am—3:30pm Monday to Friday. Major banks, such as Banco Popular, Banco de San Juan, and Citibank, operate ATMs that accept MasterCard and Visa.

#### Casas de Cambio

These currency exchange bureaus are relatively few. They offer more or less the same rate as banks, usually cash traveler's checks, and have longer hours than banks. The Thomas

Cook Foreign Exchange at Luis Muñoz Marín International Airport and the Caribbean Foreign Exchange in Old San Juan are reliable. © Thomas Cook Foreign Exchange: Map U2; Luis Muñoz Marín International Airport; 787 791 1960 • Caribbean Foreign Exchange: Map U6; Calle Tetuán 201B, Old San Juan; 787 722 8222

#### Credit Cards

Major credit cards are widely accepted in hotels, restaurants, and tourist-oriented stores, but not in colmados (see p112) and other out-of-the-way stores. Credit cards can be used for cash advances at banks, though you may be charged a commission. You can also use them at ATMs, so carry your personal identification number (PIN) before leaving for your trip.

#### Telephones

Puerto Rico has an efficient telephone system. Public phones are ubiquitous and prepaid phone cards are easily available. Calls from hotels can be expensive. To call the island from North America, dial 1, then 787 and the local number: from the UK, dial 00 for international access. followed by 01, then 787 and the local number. All phone numbers within Puerto Rico have a 3-digit area code, either 787 or 939. So dial all 10 digits for calls within the island.

### Cell Phones

AT&T Mobility and Claro (the wireless arm of the Puerto Rico Telephone Company) offer cellular services throughout the island. However, don't count on your cell phone working in some of the relatively remote locations.

### Post Offices

The US Postal Service extends to Puerto Rico, where US rates apply and service is speedy and efficient. Every town has a post office. Check with the reception staff of your hotel to see if they can forward your mail to the post office.

#### Internet

Many of the larger hotels provide a complimentary Internet service, while others charge a fee. An increasing number of hotels have a WiFi service. Internet cafés are widely available and charge reasonable rates.

# Television and Radio

Most hotels include cable TV in room rates, with international channels such as CNN and the BBC, along with local Spanish-language ones. Premium channels may be available on a payper-view basis. Qué Pasa TV, available in metro area hotels, broadcasts tourist information. Most radio stations are Spanish language.









Left Umbrella sun protection Center Beware of pickpockets Right Local police

# Security and Health

Temergencies
In an emergency,
dial 911 for fire, police,
or medical assistance.
Hotels can also arrange
for a doctor in an emergency. Major disasters,
such as hurricanes and

gency. Major disasters, such as hurricanes and floods, are handled by Puerto Rico Emergency Management Agency.

Health Services

Local health standards are comparable with those of the US mainland. There are doctors and hospitals in all cities. and clinics in smaller towns. Many large hotels have nurses on staff. Your hotel may also be able to recommend an Englishspeaking doctor. Invest in insurance for travel, as fees for medical services can be high. Most US health-insurance plans are accepted.

Pickpockets

Plenty of tourists get lulled into a false sense of security and are victims of pickpocketing or opportunistic snatchand-grab theft. Avoid wearing jewelry in public, keep wallets in a secure pouch, and keep your valuables in a hotel safe.

Personal Safety
The US State

Department issues no special travel advisories for Puerto Rico, where violent crime against tourists is extremely rare. However, muggings have occurred at night on San Juan's Condado and Isla Verde beaches. Stay alert when walking along the back streets of San Juan and the area around Old San Juan's cemetery and La Perla district. There is scant regard for traffic regulations, so be sure to drive carefully.

Harassment

Many visitors may experience some level of harassment in tourist areas, from touts offering services or selling trinkets. Rudeness rarely produces a satisfactory outcome – a firm "no" should suffice. Should you wish to lodge a formal complaint, call 1800 866 7827.

Police

Tourist police patrol Old San Juan, as well as Condado and Isla Verde. Every town has a local police station. Be aware that low-ranking offices may not have English-speaking staff.

Sunstroke

The tropical sun is intense, so make sure you use sunscreen with a high UV factor, plus a hat, sunglasses, and long-sleeved shirts. Avoid the midday sun. See a doctor if, after sun exposure, you feel nauseous, dizzy, or chilled.

Women Travelers

Women can receive a fair amount of unwanted attention from Puerto

Rican men. Usually it takes the form of harmless, though sometimes vulgar, comments. Avoid remote beaches and walking alone at night.

Prescription Medicines

It is always a good idea to bring along enough prescription medications to last the duration of your stay. Still, pharmacies are ubiquitous in Puerto Rico and there should be no problem getting refills should the need arise.

Water and Food Hygiene

Tap water is said to be safe to drink, but try to stick to bottled water. Food hygiene is generally good, but avoid food that has been in the sun or stood too long on a buffet counter.

#### Directory

Emergencies

Police: 787 343 2020Puerto Rico

Puerto Rico
 Emergency
 Management Agency:
 787 729 7637

Hospitals

• Ashford Presbyterian Community Hospital, San Juan: Map X1–X2; 787 721 2160

 Perea Hospital, Mayagüez: Map B4; 787 834 0101

Dr. Pila Hospital, Ponce: Map F5; 787 848 5600







Left A crowded beach Center Bottles of rum Right A warning sign at the beach

# 10 Things to Avoid

### Traffic Jams

Rush-hour traffic is notoriously bad in San Juan, which can get appallingly congested, as can almost every other town in Puerto Rico. Traffic iams are common at popular beach resorts. especially on weekends and public holidays. At these times, congestion is particularly bad when re-entering San Juan from the east.

### Taxi Scams

Tourist taxis in San Juan operate within zones with pre-fixed rates (see p105). Elsewhere on the island. including metropolitan San Juan, the taxis use meters. For longer iourneys and sightseeing, you will have to negotiate a fare with the driver before you set off. Most are honest, but there are a few who will attempt to bamboozle you out of large sums. Ask your hotel concierge for an appropriate fare.

#### Running Out of Cash

Banks in Puerto Rico are usually closed on weekends, and ATMs often run out of cash. The casas de cambio (see p107) are more flexible, but are relatively few in number. So make sure vou are carrying enough cash, especially on weekends or if you are going to the countryside or mountains.

#### Money-Changing Scams

Avoid people offering to exchange foreign currency for US dollars. There have been many incidences of tourists being robbed or short-changed by touts and unscrupulous money-changers.

#### Mosquitoes

Although mosquitoes in Puerto Rico do not carry malaria, they can transmit dengue fever a viral infection for which there is no vaccine. To avoid being bitten, use insect repellent containing DEET and wear lightcolored clothing. Longsleeved shirts and full-length pants also help, as can a ceiling fan above your bed.

#### Sand Fleas

Irritating and miniscule sand fleas, commonly called "nosee-ums", are a nuisance on beaches around dusk and sometimes at dawn. Their bites itch terribly. Insect repellents rarely work, but Avon Skin-so-Soft is effective, so take some along.

### **Crowded Beaches**

If it is a relaxing time you are after, then the popular beaches are best avoided on weekends and public holidays, when they become packed with families and tourists. This is especially true of beaches east of San Juan, which are

disgustingly littered after the crowds depart. Try to ao mid-week.

### **Rip Tides**

These dangerous, fast-moving undertows are common on beaches that receive high surf. They are difficult to detect and can change location. Always check with locals about tidal conditions before swimming. If caught in an undertow, swim parallel to the beach to escape.

#### Alcohol

Avoid consuming alcohol during the day as it can cause dehydration. If you do indulge, be sure to also drink plenty of water. Never drink if vou intend to drive: drink driving is a major problem in Puerto Rico and penalties are severe if you are caught.

### Drugs

Although Puerto Rico has less of a drugs culture than many Caribbean islands, drug dealers are present in some tourist resorts and nightclubs, and drug trafficking has contributed to an escalating crime wave. Corrupt Puerto Rican police have been implicated in trafficking, yet most police take a very harsh view of drug use. Buying and dealing drugs is both avoidable and dangerous - getting caught will do more than ruin your vacation.







Left Trolleys make sightseeing easier on hot days in San Juan Right Kayaking

# **IO** Tours and Special Interests

Tours of San Juan Although the best way to explore San Juan is on foot, free trolleys make sightseeing easier on hot days, although there is no narration. Also popular are Segway tours of the city, which run to 45 minutes or 2 hours and are narrated in English. Rent a Bicycle (see p36) runs fun bike tours. By night, a guided walking tour with Legends of Puerto Rico brings the past back to life. Segway Tours: www.segwaytourspr.com · Legends of Puerto Rico: www.leaendsofpr.com

Excursions to Viegues & Culebra

Day trips are a great way of sampling Vieques (see pp16–17) and Culebra (see pp18–19). East Island Excursions offers daily trips to Culebra aboard a high-speed catamaran, and nightly trips to Vieques to see the Bahía de Fosforescente. © East Island Excursions: www.eastwindcats.com

Day Trips and Activities

Puerto Rico is small enough to explore on day trips from San Juan, and many companies offer excursions. Erin Go Bragh offers snorkeling and sailing trips to the Palominos Islands, which lie to the northwest of Fajardo. Other trips include kayaking in Laguna Grande, and

hiking in El Yunque (see pp14–15). © Erin Go Bragh: www.egbc.net • Kayaking Puerto Rico: www. kayakingpuertorico.com

# Spanish-Language Schools

Visitors keen to learn Spanish have plenty of opportunity to do so in Puerto Rico. Several language schools offer programs in San Juan and elsewhere on the island. Spanish Abroad: www.spanishabroad.com/sanjuan.htm

Bird-Watching

Puerto Rico is an ideal bird-watching destination. Despite its small size, it is home to some 350 bird species, including 17 endemic species, and 25 species that are endemic to other Caribbean isles (see p37). Amazilia Tours • www. amaziliatours.com

Sport Fishing

The waters off Puerto Rico are world-renowned for superb marlin fishing. The Mona Passage is good for dorado, marlin, and tuna. Several charter boats offer sport-fishing trips (see p36). Parguera Fishing Charters: www.puertoricofishing charters.com • Wild Fly Charters, Vieques: www. wildflycharters.com

Surfing

Puerto Rico offers tremendous surfing yearround, although the best surfing season is October through mid-April. Rincôn is regarded one of the best surf spots in the world, with waves exceeding 30 ft (10 m) (see p36).

So Rincôn Surf & Board

www.surfandboard.com

Scuba Diving

Scuba diving off Puerto Rico is an exhilarating experience. Coral reefs stretch along almost 300 miles (500 km) of coastline. The north coast offers spectacular wall dives. Go through a diving company – you'll find several around the island (see p36).

www.pureadventure puertorico.com • Culebra: www.culebradivers.com

- Vieques: www.black
- beardsports.com
- Isla Desecheo: www.tainodivers.com

Whale-Watching

Humpback whales pass through the Mona Passage in winter. Whale-watching trips set out from Rincón, which has a tailor-made lookout area (see p55). ® Taino Divers: www.tainodivers.com

Gourmet Dining

The local culinary scene fuses traditional island ingredients with international cooking techniques, resulting in world-class dining. There are plenty of gourmet restaurants throughout the isle, and especially in San Juan (see pp48–9).







Left A street stall Center Públicos Right Local souvenirs

# 10 Budget Tips

Low-Season Travel You can save a good deal of money by visiting between June and mid-December, This is the hurricane season, so prices are lower for hotels and car rental, and sometimes for airfares.

Street Food

Food prepared at street stalls and beach grills, or in colmados (see p112), is usually an excellent bargain. Often a plate of barbecued chicken or pork served with rice, black beans, and plátanos will cost less than \$5. Some of the best street fare is at Playa Piñones (see p49). Make sure your meal has been freshly cooked and hasn't been sitting out in the sun for too long.

Haggling

Most street stalls and souvenir stores mark up prices beyond what may be reasonable for crafts, necklaces, and other souvenirs. Haggling over a fair price is an accepted way of doing business, and essential to getting a good bargain. Expect to negotiate a reduction of 10-20 percent of the asking price.

### Avoid Tourist Stores

Shops and souvenir stores in hotels and tourist-oriented malls are often overpriced. Unless the quality is exceptional, you're much better off

buying souvenirs at crafts markets. General items. such as toiletries, will be cheaper at neighborhood colmados (see p112).

Public Transport

Públicos and auaguas (see p105) are a fraction of the price of hiring a car or using taxis, and offer visitors the advantage of getting to mingle with locals. Although not as comfortable as taking your own transport, they are usually reliable and will get you to your destination very inexpensively.

Package Tours Package tours can offer tremendous value and are usually far less expensive than booking airfares, hotels, and perhaps car rental separately yourself. Unlike on escorted group tours, you travel independently on a package tour and can often choose from several all-inclusive options at different prices to suit your budget.

Phone Cards

Most hotels charge exorbitant rates for calls made from guest rooms. You can save a considerable amount of money by buying a prepaid phone card in various denominations for use in public phones and sometimes even in hotel rooms. These are available in shops, supermarkets, and drugstores.

All-Inclusives If you plan to spend most of your time at the beach and are not interested in dining around or exploring far and wide, consider checking into an all-inclusive resort hotel. These properties charge a single rate that includes vour accommodation. meals, entertainment, and use of the hotel's facilities. Exactly what is included can vary from hotel to hotel, so check the fine print before making your choice.

Happy Hours

Many bars and restaurants offer an earlyevening happy hour, usually between 6pm and 8pm, when cocktails and other drinks are sold at half price, sometimes accompanied by complimentary snacks. Also look for other specials, such as "Ladies Night," when women receive half-price drinks, two-forones, and even free admission to nightclubs.

Special Discounts

Surf the Internet for travel discounts. Many airlines and tour companies offer lastminute price reductions, but this may mean you have to leave at short notice. Some museums offer free or discounted entry on certain days. And look for promotional specials, frequently offered by newly opened shops, bars, and restaurants.







Left Fresh fruit and vegetables Right Lechoneras

# **ID** Eating and Accommodation Tips

# Colmados and Fondas

These brightly painted general stores scattered throughout the country sell pastries, sandwiches, and cheap meals – usually simple local dishes such as *fricase* (stew) or roast chicken with rice and beans. An interesting alternative is to savor a hearty, inexpensive lunch at a *fonda*, a simple workmen's café.

# Fresh Fruit and Vegetables

There is no shortage of delicious tropical fruit to be enjoyed in Puerto Rico, but be sure to peel or thoroughly wash the food items before eating. Salads and other raw preparations in higherend establishments are usually safe to eat, but should be avoided in colmados and fondas.

### Bills and Tipping

Most upscale restaurants include a 10–15 percent service charge in the bill. This may or may not find its way to the staff serving you, so feel free to leave an additional 10 percent if the service warrants it.

### Lechoneras

Puerto Ricans are fanatical about pork, their favorite dish, which is best enjoyed at a *lechonera* (an open-air roadside restaurant, where whole suckling pigs are spit-roasted).

Most of these restaurants are open Friday through Sunday and are popular among locals during public holidays.

#### Alcoholic Drinks

Most international brands are available in Puerto Rico, but local beers and liquors are as good as any. Try the refreshing lager-style Criolla, Medalla, Silver Key Light, and India beers. Rums are aged for three ('white" or carta Blanca), five ("golden" or dorado), and seven or more ("aged" or añejo) vears - the older the better. A tour of the Bacardi rum distillery (see p62) provides a primer.

#### All-Inclusives

These large resort hotels are ideal for vacationers who prefer all the hotel costs to be included in a single rate (see p111). Most of them offer buffet meals and a choice of one or more à la carte restaurants. They usually offer watersports and entertainment too, and can be a great way to enjoy a beach vacation at bargain rates.

#### Hotel Tax

All regular tourist hotels levy a 9 percent hotel tax, which you will find added to your bill. Paradores (see below) charge 7 percent, while resort hotels add an 11 percent tax on room rates.

# Accommodation Types

Accommodations in San Juan range from charming colonial hotels with period furnishings to international-style modern beach resorts and casino hotels. There are also a few cheap questhouses and apartments. Large allinclusives line much of the north coast. Up in the mountains, there are country inns and guesthouses offering cozy, albeit simple, lodgings. Viegues is known for its trendy boutique hotels.

#### Paradores

Paradores are familyowned and operated inns outside San Juan. They range from centuriesold haciendas to small properties in out-of-theway coastal villages. Although promoted for their intimacy, many are barely distinguishable from soulless motels, so if you plan on staying in one, try to check up on it before making reservations.

### Reservations

It is advisable to book at least your first few nights prior to your arrival. During high season (see p102), it is wise to reserve all your accommodations well in advance, as the island gets very crowded. You can usually travel around during low season without pre-booking.



#### **Price Categories**

For a standard double room per night (with breakfast if included), taxes and extra charges

\$ under \$50 \$\$ \$50-100 \$\$\$ \$100-150 \$\$\$\$ \$150-250 \$\$\$\$\$ over \$250

Hotel Meliá's reception

# Dudget Hotels

## Hotel Milano The non-smoking

rooms are comfortable in this renovated 19th-century warehouse in the heart of Old San Juan, close to the cruise dock. The openair rooftop restaurant offers waterfront views. Map V6 • Calle Fortaleza 307, Old San Juan • 787 729 9050 • www.hotel milanopr.com • \$

### Doubletree by Hilton San Juan

Handily close to the beach, this chain hotel comes with modern amenities and facilities. What it lacks in style it makes up for in cleanliness and bargain rates. Map X2 • Calle de Diego 105. Condado • 787 721 1200 • www.doubletree1. hilton.com • \$\$\$

### El Canario Inn

This informal Spanishstyle bed-and-breakfast is one block from Condado beach and is handy for nearby restaurants. Airconditioned rooms have cable TVs, telephones. and ceiling fans. Map W2 • Av Ashford 1317. Condado. San Juan • 787 722 3861 • www. canariohotels.com • \$\$\$

## Hotel El Sol

A modern, no-frills downtown high-rise, formerly in the parador system. El Sol caters mainly to business travelers but is perfectly positioned for exploring

the southwest. It has a swimming pool, friendly staff, and modest. spacious non-smoking rooms. @ Map B4 . Calle Santiago Riera Palmer 9, Mavaqüez • 787 834 0303 www.hotelelsol.com

### Lazy Parrot

This delightful and unpretentious mountain retreat has a swimming pool located on a hillside, colorful decor, and cozy rooms with balconies. You can dine on tasty fare at the open-air restaurant here. & Map A3 • Carretera 413 Km 4.1. Rincón • 787 823 5654

www.lazyparrot.com

#### Faiardo Inn

Popular as a budget alternative to the El Conquistador (see p116). this motel-style lodge sits atop a hill overlooking Fajardo. Its clean, spacious bedrooms have modest furnishings, and most have fine views. ® Map N3 • Parcela Beltrán 52. Faiardo • 787 860 6000 www.fajardoinn.com

#### Coquí Inn

Appealing to travelers who don't seek luxuries. this budget hotel adorned with murals is close to Isla Verde beach. Its airconditioned rooms have cable TV and free WiFi. Some of the rooms are equipped with kitchens. Map U2 • Calle Mar Mediterraneo, Isla Verde, San Juan • 787 726 4330 • www.coqui-inn.com • \$

#### Hotel Meliá

This family-run centenary Art Deco hotel, located in Parque Degetau in the historic heart of Ponce, is known for its gourmet restaurant (see p87). Rooms are clean and cozy, albeit inelegantly furnished. Period details add charm to the public areas. The hotel has a swimming pool. @ Map F5 . Calle Cristina & Plaza Degetau. Ponce • 787 842 0260 • www.hotelmeliapr.com • \$\$

#### Parador Guánica 1929

This historic hotel overlooking the Caribbean sea has modestly furnished rooms with satellite TVs and kitchenettes. The facilities include a swimming pool. basketball court, and children's pool. 
Map D5 Carretera 3116 Km 2.5, Guánica • 787 821 0099 www.tropicalinnspr.com/ guanica-1929.php • \$\$

#### Bananas Guesthouse

This charming, beachfront hotel has a popular open-air bar-restaurant (see p99). Its small but cozy rooms have ceiling fans, but lack TVs and phones. It makes for a perfect escape for the island's laid-back crowd. Map P5 • Calle Flambovan Esperanza. Viegues • 787 741 8700 www.bananasguesthouse. com • \$\$



Left Plush room at the Gallery Inn Right El San Juan Hotel & Casino

# San Juan Hotels

Hotel El Convento
Exuding 18th-century
charm, this former 17thcentury convent has
deluxe rooms, a superb
restaurant, and a splendid
location in the heart of
Old San Juan. The
romantic, individually
styled rooms have
elegant period furnishings. 
Map U6 • Calle del
Cristo 100, Old San Juan
• 787 723 9020 • www.
elconvento.com • \$\$\$\$\$\$

The Gallery Inn

Comprising three restored 18th-century town houses, this hotel offers elegance and luxury. Its rooms are adorned with antiques and whimsical trompe l'oeil walls. Enjoy splendid views over Old San Juan from the rooftop deck. © Map V5

- Calle Norzagaray 204, Old San Juan • 787 722 1808
- www.thegalleryinn.com
- \$\$\$\$\$

#### Hotel Miramar

This charming hotel is located in one of San Juan's oldest residential neighborhoods, not far from the Puerto Rico Convention Center. eateries, and shops. The in-house restaurant features local and international cuisine, and the beach is only a short walk away. Children under 12 stay for free. Map T1/T2 • Av Ponce de León 606. Miramar • 787 977 1000 • www.miramar hotelpr.com • \$\$

#### Sheraton Old San Juan Hotel & Casino

This high-rise has a faux-colonial exterior and very modern interiors. The stylish, non-smoking rooms are comfortable. It offers a choice of restaurants, plus a casino and rooftop pool. § Map V6 • Calle Brumbaugh 100, Old San Juan • 787 721 5100 • www.sheratonold saniuan.com • \$\$\$\$\$\$\$

# San Juan Marriott Resort & Casino

The Marriott is a highrise, full-service resort hotel. The pool has a waterslide, and the casino and restaurants draw wealthy locals. The rooms are well furnished and have flat-screen HDTV; some also have ocean views. © Map W2

- ocean views. 🕲 Map W2 • Av Ashford 1309, Condado • 787 722 7000
- www.marriott.com \$\$\$\$

#### Caribe Hilton

This historic hotel has a private beach and offers a choice of rooms, from studios to deluxe villas with kitchens, all state-of-the-art amenities. It also has a spa. @ Map T1 • Calle Los Rosales,

- Condado 787 721 0303
- www.hiltoncaribbean.com
- \$\$\$\$

#### El San Juan Hotel & Casino

San Juan's signature hotel is loaded with facilities, including nine restaurants, three swimming pools, and a casino. The rooms are styled in tropical colors. The opulent Palm Lobby is a great place for cocktails. 

Map U2 • Av Isla Verde 6063, Isla Verde • 787 791 1000 • www.elsanjuanhotel.com • \$\$\$\$\$\$

#### Ritz Carlton, San Juan Hotel, Spa, & Casino

The city's premier resort offers rooms with classical European styling. Its ritzy facilities include a casino, tennis courts, and spa. ® Map U2 • Av Los Gobernadores 6961, Isla Verde • 787 253 1700 • www.ritzcarlton.com

• \$\$\$\$\$

#### Radisson Ambassador Plaza Hotel

This hotel, a short stroll from the beach, is all nonsmoking. The rooms are eclectic, with influences ranging from Art Deco to imperial China. It also has a casino. 

\* Av Ashford 1369,

- Condado 787 721 7300
- www.radisson.com \$\$\$

#### Condado Plaza Hotel & Casino Fitness buffs will

appreciate this hotel's private beach, tennis courts, pool, and well-equipped gym. The suave rooms have minimalist furnishings. There is a 24-hour casino. © Map T1

- Av Ashford 999, Condado
- 787 721 1000 www. condadoplaza.com • \$\$\$



#### **Price Categories**

For a standard, double room per night (with breakfast if included), taxes and extra charges. \$ under \$50 \$\$ \$50-100 \$\$\$ \$100-150 \$\$\$\$ \$150-250 \$\$\$\$ over \$250

Restaurant at the Water & Beach Club

# **10** Boutique Hotels

# Numero Uno Guesthouse

This renovated 1940s home has rooms with cable TV, high-speed Internet, and cream and taupe decor. Some rooms have ocean views. Cocktails are served here, and the gournet restaurant is renowned. 

Map T1 • Calle Santa Ana 1, San Juan • 787 726 5010 • www.numero1guesthouse. com • \$\$\$\$

# The Water & Beach Club

A trendy hotel with a chic minimalist theme, where blue neon is ubiquitous and a waterfall against a gunmetal wall adds to the aqueous theme. Two gourmet restaurants and a hip bar draw urban sophisticates at night. 

Map U2 • Calle Tartak 2, Isla Verde • 787 265 6699 • www.waterbeachclub hotel.com • \$\$\$\$\$\$

#### El Prado Inn

The Andalusian-Moorish decor at this restored 1930s mansion extends to the garden patio, which has a plunge pool. Rooms have cool colonial-style tiles and Mediterranean furnishings. 

Map S1 • Calle Luchetti 1350, San Juan • 787 391 1976 • www. elpradoinn.net • \$\$\$

#### 4 Chateau Cervantes

A 16th-century facade hides this hotel's suave contemporary decor. All 12 suites have flat-panel TVs, free WiFi. The hotel's restaurant serves gourmet fare and has an extensive wine list. 
© Map V6 • Recinto Sur 329, Old San Juan • 787 724 7722 • www. cervantespr.com • \$\$\$\$\$\$\$

# Hotel Horned Dorset Primavera

Named for a breed of English sheep, this aristocratic haciendastyle hotel, which has its own beach, has suites decorated with plantation style antiques. The gourmet restaurant draws diners from as far as San Juan – a dress code applies in the evening (see p48). Map A3 • Carretera 429 Km 3. Rincón • 787 823 4030 • www.horneddorset. com • \$\$\$\$\$

#### 6 Hacienda Tamarindo

The owner, an interior designer, shows her skills in the 17 individually styled suites at this lovely hilltop hotel, which has a tamarind tree in the atrium lobby. There is a tropical theme throughout. 

Map P5 • Carretera 996 Km 4.5, Vieques • 787 741 0420 • www.hacienda tamarindo.com • \$\$\$\$\$\$\$

## Club Seabourne

This reclusive hillside property is surrounded by lush lawns dotted with fruit trees. Its rooms, cottages, and large villas sport colonial-style

furnishings. There is a swimming pool, plus free use of kayaks. 

Map Q3

- Fulladoza Bay, Culebra
  787 742 3169 www.
- 787 742 3169 www. clubseabourne.com • \$\$\$\$

#### Bahía Salinas Beach Resort & Spa

The sunlight-filled rooms with bay views here are done up with elegant antique reproductions and contemporary furniture. There is a gourmet restaurant as well as a full-service spa. 

Map B5 • Carretera 301 Km 11, Cabo Rojo • 787 254 1213 • http://www.bahiasalinas.com • \$\$\$\$\$\$

#### Hix Island House

The loft apartments in this zen-inspired hotel have bare concrete floors, hip furnishings, luxurious fabrics, and large windows that offer great views. There are private outdoor showers too. 

Map P5 • Carretera 995 Km 1.5, El Pilón, Vieques • 787 741 2302

• www.hixislandhouse.com

## • \$\$\$\$\$

#### 10 Inn on the Blue Horizon

The villas of this intimate hillside hotel exude romance and intentionally lack phones. The premises boast tennis courts, bicycles, and a renowned gourmet restaurant. 

Map P5 • Carretera 996 Km 4.2, Esperanza, Vieques • 787 741 3318 • www.innon thebluehorizon.com • \$\$\$\$





Left Four Points by Sheraton Palmas del Mar Resort Right Copamarina Beach Resort

# Deach Hotels

## Villas del Mar Hau

With its colorful wooden cabins under shade trees and edging up to the beach, this low-key resort is one of the nicest places near Playa de Jobos. The rooms have attractive furnishings. Activities available here include tennis, volleyball, and kayaking. 

\*\*Map C1\*\*

\*\*Carretera 466 Km 8.9, Isabela \*\*787 872 2045\*

\*\*hauhotelvillas.com \*\*\$\$\$\$

#### Río Mar Beach Resort & Spa

This 672-room high-rise sprawls across a former coconut plantation near the beach. Its luxurious rooms are furnished in contemporary tropicalisland fashion, with plush fabrics. Make the most of its superb watersports facilities, Oriental-themed spa, and 11 restaurants.

Map M2 • Bulevar Río Mar 6000, Río Grande
• 787 888 6000 • www.
wyndhamriomac.com • \$\$\$\$

#### Four Points by Sheraton Palmas del Mar Resort

The rooms of this elegant beachfront hotel, tucked within the sprawling, gated Palmas del Mar community (see p97), have classical European styling, but lack ocean views. There are tennis courts, two golf courses, and children's facilities.

Map M4 • Candelero Dr 170, Humacao • 787 850 6000 • www.starwoodhotels.com • \$\$\$\$\$\$\$

# Embassy Suites Dorado del Mar

This all-suite resort, which is popular with families, towers over a large pool complex. Most rooms have ocean views and are furnished in a Caribbean style. Some are self-catering condos. There is a championship golf course here too. 

Map J2 • Bulevar Dorado del Mar 201, Dorado • 787 796 6125 • embassysuites 1. hitton.com • \$\$\$\$

#### El Conquistador Resort

The facilities at this vast resort, which occupies a stunning cliff-top perch, include a casino, water park, spa, championship golf course, and over 20 restaurants, bars, and lounges. The rooms and villas offer cosmopolitan decor. 

Map N3 • Av Conquistador 1000, Fajardo \* 787 863 1000 • www. elconresort.com • \$\$\$\$\$

#### Copamarina Beach Resort

All the rooms at this hotel face a coral-tinged beach with canopied beds for lounging. Activities include parasailing and scuba diving. 

\*\*Map D6\*\*
Carretera 333 Km 6.5, Caña Gorda \*\* 787 821 0505 \*\* www.copamarina.com\*\*

\*\*\$\$\$

#### Caribe Playa Sea Beach Resort

This 1960s-era low-rise has a lovely shorefront setting, with hammocks

slung between palms, and offers good value. Studio rooms vary – a "Mamey" room has a king-size bed. The restaurant offers romantic candlelit dinners alfresco.

Map L5 • Carretera 3 Km 112.1, Patillas • 787 839 6339 • www.caribeplaya.com • \$\$\$\$

### W Retreat & Spa

aesthetic meets luxurious Spanish-style villa-living at this retreat. Rooms are a blaze of whites, and French doors open to ocean views. There is a deluxe spa too. © Map P5 • Carretera 200 Km 3.2, Vieques • 787 741 4100 • www.whotels. com/explore • \$\$\$\$\$

#### Hotel Parador Palmas de Lucía

Nestled between beach and mountain, this motel-style hotel offers airy rooms with balconies that overlook a courtyard pool. This is a good spot for beach volleyball.

Map M5 • Carretera Panorámica 901, Yabucoa • 787 893 4423 • www. palmasdelucia.com • \$\$\$

# Hilton Ponce Golf & Casino Resort

The ocean-view rooms here sport a lively tropical motif. Facilities include tennis courts, four restaurants, a casino, and a pool complex. 

Map F5 • Av Caribe 1150, Ponce • 787 259 7676 • www. hiltoncaribbean.com • \$\$\$\$



#### **Price Categories**

For a standard double room per night (with breakfast if included), taxes and extra charges

\$ under \$50 \$\$ \$50-100 \$\$\$ \$100-150 \$\$\$\$ \$150-250

\$\$\$\$\$ over \$250

Hacienda Gripiñas

# Rural Hotels

Ceiba Country Inn Surrounded by lush countryside, this mountainside bed-andbreakfast is a good option for bird-watchers. The El Yungue National Forest (see pp14-15) is a short drive away. The simply appointed but comfortable rooms have a tropical motif and offer ocean views. @ Map N3 Carretera 977 Km 1.2, Ceiba • 787 885 0471 • \$\$

### Hacienda Gripiñas

Historic charm pervades this 19th-century coffee estate in the shadow of Puerto Rico's highest peak. A rambling layout and wooden floors help add atmosphere to the simple rooms. This is a good base for hikes and horse-back riding. Map F4 • Carretera 527 Km 2.5, Jayuya • 787 828 1717 • www.hacienda gripinas.com • \$\$

### Parador Hacienda Juanita

This historic wooden plantation-turned-parador has a delightful mountain setting and continues to function as a coffee estate. The rooms are functional but cozy and include four-poster beds and ceiling fans. A rustic restaurant serves tasty meals on the premises and also has entertaining live folk music. @ Map C4 Carretera 105 Km 23.5. Maricao • 787 828 2550 www.haciendaiuanita.com

- · \$\$\$

### Casa Grande Mountain Retreat

Once a coffee plantation. this bargain-priced mountain resort is wrapped in forest and boasts fabulous mountains vistas. Simply furnished cabins on stilts rise over a lush tropical garden, making for a beautiful setting. A colorful restaurant serves hearty meals. There are good hiking trails nearby. Map E3 • Carretera 612 Km 0.4, Utuado • 787 894 3939 • www.hotelcasa grande.com • \$\$

### T.J. Ranch

Set on a coffee plantation amid dramatic limestone formations. this ranch has three comfortable cabins and makes a great base for hiking and bird-watching. It has a swimming pool, and serves meals in a thatched bohio (hut). Map E3 • Carretera 146. Arecibo • 787 880 1217 www.tiranch.com

### Parador Villas Sotomayor

Popular with Puerto Rican families, this countryside resort is surrounded by forested mountains and offers horseback riding, forest trails, and a swimming pool, Accommodations are in modern, wellequipped cabins. 

Map E4 • Carretera 123 Km 36.7. Adiuntas • 787 829 1717

 www.paradorvillas sotomayor.com • \$\$\$

### Casa Cubuy

A bird-watcher's delight, this simple mountain lodge on the south side of the El Yunque National Forest (see pp14-15) has sparsely furnished rooms that are airy and colorful and have balconies with good views. Breakfasts are included, and dinner is by reservation. 
Map M3

- Carretera 191, Río Blanco
- 787 874 6221 www. casacubuv.com • \$\$

#### **Parador Baños** de Coamo

This historic inn is known for its healing mineral pools. The ageing rooms are adequate, but the meals are satisfying and the leafy setting is peaceful. 
Map H5 Carretera 546 Km 1. Coamo • 787 825 2186 • \$\$

### Lago Vista Hotel

The 16 air-conditioned rooms overlooking Lake Guajataca have televisions, but the serenity and great hiking trails are the main lures here. There is also a swimming pool. ® Map C3 • Carretera 119 Km 22.1, San Sebastián • 787 280 5522 • \$\$

### Parador El Buen Café Hotel

This is a modern hotel with stylish interiors, a pool, and an excellent restaurant and popular café. 
Map D1 • Carretera 381 Km 84. Hatillo • 787 898 1000 • www.elbuen cafe.com • \$\$\$



## General Index

#### Α

accommodations all-inclusives 111, 112 beach hotels 116 boutique hotels 115 budget hotels 113 paradores 112 reservations 112 rural hotels 117 San Juan hotels 114 taxes 112 Adjuntas 91, 92 Agua al Cuello 79 Aquada 73 Aguadilla 78 Aguaviva 65 Aibonito 89, 91 airports 104 Aiili Móiili 48. 65 alcapurrias 51 alcohol 109, 112 Alexandra 87 all-inclusives 111, 112 almeias casinos 51 almoiábanas 51 Al's Mar Azul 49 El Ancla 87 Angel Ramos Foundation Visitor Center 33, 67 Anthony, Marc 34 Aguarium 93 arañita 51 Arecibo 67, 69 Arecibo Lighthouse and Historical Park 44, 70 Arecibo Observatory 67, 69 arroz con gandules 51 ATMs 107 Avenida Ashford 12, 47

#### В

bacalaritos 51
Bacardi Rum Distillery 62
Bahía de Fosforescente,
La Parguera 76, 77, 78
Bahía de Fosforescente,
Vieques 17, 95, 110
Bahia Salinas Beach
Resort & Spa 115

Balneario Cerro Gordo 70 Bamboobei 99 Bananas 97, 99 Bananas Guesthouse 113 banking 107 Baños de Coamo 86 Barrachina's 63 Barranguitas 89, 91 bars see restaurants and bars Barú 48, 65 batatas 51 bateves 22 bats 17, 21, 55, 69 bbh 99 beaches Balneario Cerro Gordo 70 Blue Beach 17, 38 Cabo Rojo 75 Condado 12, 59 Gilligan's Island 85 Green Beach 17, 38, 97 Luquillo 96 Playa Barrero 39 Plava Brava 19 Plava Carlos Rosario 19 Plava Crash Boat 70 Playa Dorado 39 Playa El Combate 39, 77. 78 Playa Flamenco 18, 39 Playa Guajataca 69 Playa Isla Verde 38, 62 Playa de Jobos 38, 68 Playa Ocean Park 13, 38 Playa Piñones 39, 95 Playa Soldado 19 Playa Vacia Talega 98 Punta Boringuen 70 Río Grande 96 swimming conditions 109 beach hotels 116 beach shacks 49 Benitez, Wilfred 31 bird-watching 37, 77, 78, 89, 110

bistec encebollado 50 Blossoms 99 Blue Beach 17, 38 boas 55 bonefishing 19 bookstores 106 Boquerón 78 Boquerón Bird Refuge 76 Bosque Estatal Cambalache 37, 69 Bosque Estatal de Boquerón 78 Bosque Estatal de Guajataca 37, 68, 69 Bosque Estatal de Guánica 37, 83 Bosque Estatal Piñones 98 Bosque Estatal Toro Negro 37, 90 boutique hotels 115 Bóveda 63 Brass Cactus 99 breadfruit 53 budget hotels 113 budget tips 111 El Buen Café 71 buses 105

#### С

Cabo Rojo 75 Caja de Muertos 86 Calle del Cristo 47, 61 Calle Fortaleza 46 Calypso Café and Bar 49 El Canario Inn 113 Cañon de San Cristóbal 91.92 car rental 105 Carambola 49, 97, 99 Caribbean National Forest see El Yunaue Caribe Hilton 114 Caribe Playa Sea Beach Resort 116 Carli Cafe Concierto 49 Carnaval Ponceño 43 Casa Acosta y Forés 25

Casa Bavaria 93 Casa Blanca 8, 61 Casa Cubuy 117 Casa de la Masacre de Ponce 85, 86 Casa Grande Mountain Retreat 117 Casa Juan Ortíz Perichi 25 Casa Lola Rodríguez de Tió 25, 75 Casa Morales 25, 75 Casals Festival 42 Casals, Pablo 32, 34, 62 casas de cambio 107 Casona de Juanita 93 FI Castillo 79 Castillo de San Cristóbal 8, **10-11**, 44, 59 Catedral de Nuestra Señora de la Guadalupe 83.85 Catedral de San Juan Baútista 9, 61, 62 Cayey 91, 92 Cayo Luis Peña 19 Ceiba Country Inn 17 ceibas 53 cell phones 107 cemí 22 Central Aquirre 85 Centro Ceremonial Indígena de Tibes 22-3. 33, 83 Cerro El Toro 14-15 Cerro Maravilla 92 Cerro Punta 37, 90-91 Chaparritas 75, 79 Chateau Cervantes 115 Chez Daniel 99 Chez Shack 99 children attractions 44-5 traveling with 102 Club Brava 64 Club Jibarito 63

Club Seabourne 115

Cocina Creativa 71

coconut palms 52 colmados 49, 111, 112

Colón, Santos 34 Columbus, Christopher 30, 43, 73, 78 communications 107 Condado 12-13, 59 Condado Plaza Hotel & Casino 114 consulates 103 El Conquistador Resort 96, 116 El Convento 62 Copamarina Beach Resort 116 coquí 15, 54, 83 Coquí Inn 113 Coquí Water Park 45 The Cordillera 88-93 restaurants 93 Costa Marina 87 Crab Festival 98 credit cards 107 crime 108 cruise ports 104 Culebra 7, 18-19, 37, 39, 45, 95, 98-9 Culebra National Wildlife Refuge 19, 37 Culebrita 19, 98 currency 107 custard apple 53 cycling 36, 105 de Hostos.

Eugenio María 31
Dewey 18, 95
Día de los Santos
Inocentes 70
Dinghy Dock 18
disabled travelers 102
dolphins 54, 76
Don Pedro 93
Dorado 67
Doubletree by Hilton
San Juan 113
Dr. Juan A. Rivera Zoo
45, 74
driving 105

drugs 109

El Dujo 93

East Coast & Islands 94–9
restaurants 99
electricity 103
El Yunque 14–15, 95
El Yunque Trail 15, 37
embassies 103
Embassy Suites Dorado
del Mar 116
Emerald Isles 63
emergencies 108
epiphytes 53
Esperanza 16, 97
Eugenio María de Hostos
Day 43

F Faiardo 97, 98 Fajardo Inn 113 Feliciano, José 34 ferries 104-5 festivals 42-3 Fiesta de Reves 42 fiestas patronales 42 El Fogón de Abuela 93 fondas 112 foreign exchange 104, 107 forests and preserves Boauerón Bird Refuae Bosque Estatal Cambalache 37, 69 Bosque Estatal de Boauerón 78 Bosque Estatal de Guajataca 37, 68, 69 Bosque Estatal de Guánica 37, 83 Bosque Estatal Piñones 98 Bosque Estatal Toro Negro 37, 90 Caja de Muertos 86 Culebra National Wildlife Refuge 19, 37 Isla Mona 75, 77 Reserva Forestal Carite 89.91 Reserva Forestal Maricao 91, 92



forests and preserves (cont.) Reserva Nacional Bahía de Jobos 86 Reserva Natural La Cordillera 96 Reserva Natural Laguna Tortuguero 70 Reserva Natural Las Cabezas de San Juan 97 Viegues Wildlife Refuge 17. 95 El Yunque 6, 14-15, 34, 54, 95, 98, 102, 110 Fort Conde Mirasol 16 Fortaleza San Felipe del Morro 8, 60-61 Four Points by Sheraton Palmas del Mar Resort 116

The Gallery Inn 114 gay and lesbian travelers 103 Gilligan's Island 85 golf 36, 67 Green Beach 17, 38, 97 auanábana 53, 87 Guánica 86 guava 53 quayaberas 47, 63 aumbo-limbos 53

Hacienda Buena Vista 84 Hacienda Fl Jibarito 78 Hacienda Esperanza 70 Hacienda Gripiñas 90-91, Hacienda Tamarindo 115 Happy Belly's 71 happy hours 111 health 108 innoculations 102 medicines 108 hiking 37, 77, 89, 92, 98,

Hilton Ponce Golf & Casino Resort 116 historical sites Castillo de San Cristóbal 8, 10-11, 44, 59 Centro Ceremonial Indígena de Tibes 22-3, 33.83 Fortaleza San Felipe del Morro 8, 60-61 Jácana 33 La Cueva del Indio 33. Parque Ceremonial Indígena Caguana 33. Parque de las Cavernas del Río Camuv 20-21. 44, 67, 69 history 30-31 Hix Island House 115 Horned Dorset Primavera 48. 74. 79. 115 hospitals 108 Hotel El Convento 114 Hotel El Sol 113 Hotel Meliá 113 Hotel Milano 113 Hotel Miramar 114 Hotel Parador Palmas de Lucía 116 humpback whales see whales Hvatt Hacienda del Mar

39.67

Iglesia de San Germán de Auxerre 25, 75 Iglesia Porta Coeli 24, 75 innoculations 102 Inn on the Blue Horizon Instituto de Cultura Puertorriqueña 9, 32-3, 61.62 insurance 102 Internet 107

Isabel Segunda 16, 97 Isabela 70 Isla Desecheo 70 Isla Grande Airport 104 Isla Magueves 78 Isla Mona 75, 77 Isla Verde 12, 38, 62 Plava Isla Verde 38, 62 Isla Verde Mall 47

Jácana 33 iacarandas 52 Jaiome Terrace 93 Jayuya 91, 92 jet-skiing 77 ioaaina 77 Juliá, Raúl 31 Jungle Jane's 93

#### Κ

karst country 68-9 kayaking 12, 77, 86, 98, 110 King's Cream 85, 87 kite-surfina 12 Krash Klub 64

La Calle 46, 63

La Casita 79 La Cava 87 La Coca Waterfall 14 La Cueva del Indio. Las Piedras 33 La Cueva del Indio, North Coast 70 FLL adrillo 71 La Fonda del Jibarito 48 La Mina Trail 15 La Parquera 76-7, 78 La Terraza 49, 87 La Ventana al Mar 13 La Cueva del Indio 33 Lago Vista Hotel 117 Laguna del Condado 13 Laguna Kiani 17, 97 language 103, 110 Lares 69

110

Las Brasas 79 Las Cascadas 79 Las Salinas 77 Lazy Parrot 113 leatherback turtles see turtles lechón a la barra 50 see also lechoneras Lechonera el Mojito 93 lechoneras 49, 93, 112 Lemongrass 65 libraries 106 Linen House 63 local customs 43, 103 Loíza Aldea 98 Loíza Carnival 42 Lopez, Jennifer 31, 34 Luis A. Ferré Performing Arts Center 64 Luis A. Ferré Science Park 45 Luis Muñoz Marín International Airport 104 Luis Muñoz Marín Park 44 Lupi's 64 Luquillo 96

### M

mamey 53

63

El Malecón 71 manatees 17, 19, 54, 76, 97 mango 53 mangroves 52, 55, 78, 83, 86, 97, 98 maps 106 María's 49 Maricao 91 Marín, Luis Muñoz 31 marine turtles see turtles Mark's at the Meliá 48. 85.87 marriage laws 102 Martin, Ricky 35 Maxwell 35 medicines 108 Mercado de Río Piedras

Mike's Steak House 75. Moca 46, 74 mofongo 50 Mofongo Criollo 93 mogotes 66, 69 El Molino del Quijote 79 mona iguanas 55, 75, 76 mondonao 50 mosquitoes 109 mundillo lace 46-7, 63, 74 Museo Antiqua Aduana 86 Museo Antiquo Parque de Bombas 84, 85 Museo Castillo Serallé 84 Museo de Arte de Ponce **26-7**. 32. 83 Museo de Arte de Puerto Rico 32, 60 Museo de la História de Ponce 33, 85, 86 Museo de la Música Puertorriqueña 85, 86 Museo de las Américas 32, 33 Museo de San Juan 32 Museo del Niño 44 Museo Indígena Cemí 33, 91.92 Museo Pablo Casals 32. 61, 62 museums 32-3 Museo Antigua Aduana 86 Museo Antiquo Parque de Bombas 84-5 Museo Castillo Serallé Museo de Arte de Ponce 26-7, 32, 83 Museo de Arte de Puerto Rico 32, 60 Museo de la História de Ponce 33, 85, 86 Museo de la Música Puertorriqueña 85, 86 Museo de las Américas 32-3 Museo de San Juan 32

museums (cont.) Museo del Niño 44 Museo Indígena Cemí 33, 91, 92 Museo Pablo Casals 32, 61, 62

#### N

nature trails 37 newspapers 106 Numero Uno Guesthouse 115 North Coast 66–71

restaurants and bars 71

#### 0

Ocean Front Bar & Grill 71 Ocean Park 13 Olas v Arenas 71 Old San Juan 6-7, 8-9, 24, 46-7, 59, 61, 104, 108 Olé 63 Olio 49, 64 orchids 53 Orlando, Tony 35 Orocovis 47, 89, 92 outdoor activities bird-watching 37, 77, 78, 89, 110 bonefishing 19 cycling 36, 105 golfing 36 hiking 37, 77, 89, 92, 98, 110 jogging 77 kayaking 12, 77, 86, 98, 110 kite-surfing 12 parasailing 12, 37 sailing 110 scuba diving 17, 36, 77, snorkeling 77, 110 spelunking 37 sport fishing 36, 98, 110 surfing 36, 77, 110 swimming 36, 77



whale-watching 74, 76, 110 wildlife-viewing 76 windsurfing 12 Palio 65 Palm Court 64 Palmas del Mar 97 Pamela's Caribbean Cuisine 65 Pampas 79 papas rellenas 51 papaya 53 Parador Baños de Coamo 117 Parador El Buen Café Hotel 117 Parador Guánica 1929 113 Parador Hacienda Juanita 92, 117 Parador Villas Sotomayor 117 paradores 112 parasailing 12, 37 Parque Ceremonial Indígena Caguana 33, 68-9 Parque de las Cavernas del Río Camuv 20-21. 44. 67. 69 Parque de las Palomas 9. 62 Parrot Club 64-5 Paseo de la Princesa 9. 59.61 Paseo Piñones Recreational Trail 37 passion fruit 53 pastels 51 El Patio de Sam 49, 64 personal safety 108-9 petroglyphs 7, 22, 33, 70, 83, 92 phone cards 107, 111 Piedra Escrita 92 Pikayo 65 piñon 50

outdoor activities (cont.)

walking 105

Plava Barrero 39 Plava Brava 19 Plava Carlos Rosario 19 Playa Carlos Rosario Trail 37 Plava Crash Boat 70 Playa Dorado 39 Plava El Combate 39, 77. 78 Plava Flamenco 18, 39, 45 Playa Guajataca 69 Plava de Jobos 38, 68 Playa Ocean Park 38 Plava Piñones 39, 95 Plava Soldado 19 Playa Vacia Talega 98 Plaza Colón, Mayagüez 73 Plaza de Armas 9, 62 Plaza de San José 9, 61 Plaza del Inmigrante 9, 60-61 Plaza del Mercado de Santurce 46, 49, 63 Plaza Francisco Mariano Quiñones 25, 75 Plaza de Las Américas 46 Plaza Santo Domingo 24, Plazuela de la Rogativa 60-61 poinsettias 52 police 108 Pollo Chano 71 Ponce 83, 84-5, 87 ponce anoles 54 Ponce de León 25, 30, 61 Porta Coeli Religious Art Museum 24, 33 ports of entry 104 post offices 107 El Prado Inn 115 public holidays 42-3, 103 públicos 105 Puente, Tito 34 Puerta de Terra 62 Puerto Rican animals 54-5 Puerto Rican beauty queens 35

Puerto Rican birds 55 Puerto Rican flowers 53 Puerto Rican food 50-51 Puerto Rican musicians 34-5 Puerto Rican parrots 15, 55, 97 Puerto Rican trees 52-3 Puerto Rican Arts & Crafts 46 Puerto Rico Discovery Day 43 Puerto Rico Heineken Jazz Festival 42 Punta Boringuen 70 R Radisson Ambassador Plaza Hotel 114 religion 43, 103 Reserva Forestal Carite 89 91 Reserva Forestal Maricao 91.92 Reserva Nacional Bahía de Johos 86 Reserva Natural La Cordillera 96 Reserva Natural Laguna Tortuguero 70 Reserva Natural Las

Cabezas de San Juan 97

Restaurant Histórico El

Puente Blanco 71

restaurants and bars

The Cordillera 93

North Coast 71

San Juan 64-5

South Coast 87

West Coast 79

Rincón Argentino 87

Río Mar Beach Resort

Ritz Carlton, San Juan

Rivera, Geraldo 31

Hotel, Spa, & Casino

Rincón 73 77

Río Grande 96

& Spa 116

114

Fast Coast & Islands 99

48-9

Rivera, Luis Muñoz 31 Rodríguez, Juan 'Chi Chi' 31 Rodríguez, Tito 35 royal palms 52 Rumba 64 rural hotels 117 La Ruta Panorámica 91

Sabana Grande 78 El Sabor 87 sailing 110 Salitre 71 salmorejo 50 San Germán 24-5, 73 San Juan 58-65 accommodations 112. 114 nightlife 64 places to shop 63 restaurants 65 tours 110 FI San Juan Hotel & Casino 114 San Juan Marriott Resort & Casino 114 San Sebastián 78 San Sebastian Street Festival 42 Sandy's Seafood Restaurant & Steak House 99 santos 24, 33, 47, 63 sapo conchos 54 scuba diving 17, 36, 77, 110 Seaview Terrace 87 Segway Tour 60, 110 serenata de bacalao 51 setas 51 Sheraton Old San Juan Hotel & Casino 114 shopping bargains 111 haggling 111

opening hours 103

Siddhia Hutchinson Art

San Juan 63

Gallery 17, 97

tipping 112

sierra palms 52 Smits, Jimmy 31 snorkeling 77, 110 sorrullitos 51 South Coast 82-7 restaurants 87 souvenirs 47 Spanish-language schools 110 spelunking 37 Spicy Caribbee 63 sport fishing 36, 98, 110 street food 111 surfing 36, 77, 110 swimming 36, 77

T.J. Ranch 117

tamarind 53

49

Taíno 6, 15, 20-21, 22-3,

30, 33, 44, 53, 68-9, 88

Tamboo Beside the Pointe

Tangerine at The Water Club 48, 65 tarantulas 21 taxis 104-5, 109 Teatro La Perla 85, 86 telephone 107 tembleque 51 Time Out Family Amusement Center 45 time zone 103 tostones 51, 87 tour guides 106 tour operators 106 tourist offices 106 tourist season 102, 111 see also weather tours and excursions 110-11 traffic conditions 109 transport airlines 104-5 buses 105 car rental 105 cycling 105 ferries 98, 104-5 públicos 105 taxis 104-5, 109

transport (cont.) trolleys 105, 110 walking 105 Trois Cents Onze 65 trollevs 105, 110 Tropical Agricultural Research Station 76 turtles 18-9, 54, 75, 76, 83

#### U

Utuado 90

Ventana al Jazz 42 Viegues 7, 16-17, 36, 38-9 94-5, 97, 98, 102, 110 Viegues Art & History Museum 16, 33, 97 Vieques Wildlife Refuge Villas del Mar Hau 116 visas 102

W Retreat & Spa 116

#### w

walking 105 The Wall 84 water 108 The Water & Beach Club watersports 12, 37, 96 weather 103 websites 106 West Coast 72-9 outdoor activities 77 restaurants 79 wildlife-viewing 76 Wet Bar 49, 64 whales 55, 74, 76 whale-watching 74. 76. 110 White Sands 99 wildlife-viewing 14, 76 windsurfing 12 women travelers 108

y Giralt, Ramón Power 31



# Acknowledgments

#### The Author

Christopher P. Baker is an award-winning travel writer and photographer specializing in the Caribbean and Central America. His feature articles have appeared in more than 200 publications worldwide. His many books include the literary travelog *Mi Moto Fidel: Motorcycling Through Castro's Cuba.* 

### Photographer

Linda Whitwam

#### Maps

Martin Darlison, Encompass Graphics Ltd

#### Fact Checker

Hans-Ulrich Dillman, Textosdam

FOR DORLING KINDERSLEY

#### **Publisher**

Douglas Amrine

#### List Manager

Christine Stroyan

#### **Design Manager**

Sunita Gahir

### **Senior Editor**

Sadie Smith

### **Project Editor**

Alexandra Farrell

### **Art Editor**

Nicola Erdpresser

#### Senior Cartographic Editor

Casper Morris

## **DTP Designer**

Jason Little

#### **Production Controller**

Rebecca Short

#### Revisions

Carla Lopez de Azua, Carly Madden, Sands Publishing Solutions, Susana Smith

#### **Picture Credits**

t-top, tl-top left; tlc-top left centre; tc-top centre; tr-top right; cla-centre left above; ca-centre above; cra-centre right above; cl-centre left; c-centre; cr-centre right; clb-centre left below; cb-centre below; crb-centre right below; bl-bottom left, b-bottom; bc-bottom centre; bcl-bottom centre left; br-bottom right; d-detail.

The Publisher would like to thank the following individuals, companies and picture libraries for their kind permissions to reproduce their photographs:

4CORNERS IMAGES: SIME/ Gunter Grafenhain 1c.

ALAMY: Content Mine International 35tl; Chris A. Crumley 85tl; Mark Downey 7bl; Robert Fried 20cb, 22bc; Gastromedia 50tr; Nick Hanna 21tl; kpzfoto 52c; Y. Levy 50bl; John Maciiwinen 17tl; Donald Nausbaum 42tl; Nicholas Pitt 43cl; Redcarpetrpress 34br; Kevin Schafer 15cb; Visual & Written SL 54bl, 55cl.

THE BRIDGEMAN ART LIBRARY: © The Maas Gallery, London *Flaming June* c. 1895 oil on canvas Fredric Leighton 27tc.

CORBIS: Tony Aruzza 30bl; Atlantide Phototravel/Massimo Borchi 4-5; Bettmann 30t; Macduff Everton 26bc; Stephen Frink 19cr; Stephie Maze 42tr; Neal Preston 34tl; Charles E. Rotkin 42bl

EL SAN JUAN HOTEL & CASINO: 114 tr.

CELSO A HERNANDEZ: 70tl.

COLLECTION MUSEO DE ARTE DE PONCE. THE LUIS A. FERRÉ FOUNDATION INC., Ponce Puerto Rico: John Betancourt 26-27c, *The Glass Blowers* 1883 oil on panel (40.6 x 50.8 cm) Charles Frederick Ulrich 26cla; *Portrait of Claude Lorrain* 19th century Bronze (49.8 x 19.7 x 21.6 cm) Auguste Rodin 27cb; Doubting Thomas ca. 1620 oil on canvas (112.1 x 89.5 cm) Bernardo Strozzi 27cr.

PHOTOLIBRARY: Creatas Creatas 18-19c; Reinhard Dirscherl 76tr; Du Boisberranger Jean 40-41; J Kevin Foltz 100-101; Kim Karpeles 56-57; Ken Welsh 12-13c, 80-81.

Photos of PUERTO RICO.COM: 21bc, 75bl.

Courtesy of SAN JUAN WATER & BEACH CLUB HOTEL: 65tl.

VISAGE MEDIA SERVICES: Getty Images 31tl; Erich Auerbach/Stringer Collection 34tr.

Pull-Out Map – All images © DK Images and Rough Guides.

All other images are © Dorling Kindersley. For further information see www.dkimages.com

## Special Editions of DK Travel Guides

DK Travel Guides can be purchased in bulk quantities at discounted prices for use in promotions or as premiums. We are also able to offer special editions and personalized jackets, corporate imprints, and excerpts from all of our books, tailored specifically to meet your own needs.

To find out more, please contact: (in the United States) **SpecialSales@ dk.com** 

(in the UK) **TravelSpecialSales@uk. dk.com**(in Canada) DK Special Sales at

general@tourmaline.ca (in Australia) business.development@ pearson.com.au



# Phrase Book

#### In an Emergency

Help! iSocorro Stop! iParel Call a doctor! il lame a un médico! Call an ambulance! iLlame a una

Call the police!

policía! Call the fire il lama a los department! bomberos! Where is the nearest telephone? teléfono más

Where is the hospital más nearest hospital? próximo?

ambulancia! oonah ahm-hoolahn-thee-ah iLlame a la vah-meh ah lah poh-lee-thee-ah yah-meh ah lohs bohm-**beh**-rohs ¿Dónde está el dohn-deh ehs-tah ehl teh-leh-fohpróximo? noh mahs

soh-**koh**-roh

vah-meh ah oon

meh-dee-koh

yah-meh ah

pah-reh

prohx-ee-moh ¿Dónde está el dohn-deh ehs-tah ehl ohs-pee-tahl mahs prohx-eemoh

dohn-deh

#### Communication Essentials

Nο Nο Por favor pohr fah-vohr Please grah-thee-ahs Thank you Gracias Excuse me Perdone pehr-doh-neh Hello Hola oh-lah Goodbye Adiós ah-dee-**ohs** Goodnight Buenas noches bweh-nahs noh chehs La mañana Morning lah mah nyah-nah La tarde Afternoon lah tahr-deh Evening La tarde lah tahr-deh ah-yehr Yesterday Ayer Today Hov Tomorrow Mañana mah-**nya**-nah Here Aauí ah-kee There ΛIIi ah-yee What? ¿Qué? keh When? ¿Cuándo? kwahn-doh Why? ¿Por qué? pohr-**keh** 

¿Dánda?

#### Useful Phrases

Where?

How are you? ¿Cómo está koh-moh ehs-tah usted? oos-tehd Very well, Muy bien, mwee bee-ehn thank you gracias grah-thee-ahs Pleased to Encantado de ehn-kahn-tah-doh meet vou conocerle deh koh-nohthehr-leh Hasta pronto. ahs-tah prohn-toh See you soon Where is/are ...? Dánda dohn-deh ehsestá/están ...? tah/ehs-tahn kwahn-tohs How far is it to ...? Cuántos metros/ meh-trohs/keekilómetros Ioh-meh-trohs eye deh ahhav de aquí a ...? kaa sh Which ¿Por dónde pohr dohn-deh way to ...? seh bah ah se va a ...? ċHabla Do you speak ah.blah English? inglés? een-glehs I don't understand No comprendo noh kohmprehn-doh I'm sorry Lo siento loh see-ehn-toh

#### **Useful Words**

grande big small pequeño caliente hot hactanto enough abierto open closed cerrado izguierda left right derecha cerca near far leios arriba HD abajo down cold frío good bueno bad malo early temprano tarde late toilet lavabos. servicios

grahn-deh peh-keh-nvoh kah-lee-**ehn**-the hahe **take** the ah-bee-ehr-toh thehr-rah-doh eeth-key-ehr-dah deh-reh-chah thehr-kah lab bobs ah-ree-bah ah-bah-hoh free-oh bweh-noh mah-loh tehm-prah-noh tahr-deh lah-vah-bohs sehr

-bee-thee-ohs

kwahn-toh

### Shopping

does this cost? kwehs-tah ehscuesta esto? Do you have? ¿Tienen? tee-veh-nehn kahr-oh expensive caro hah-**rah**-toh cheap barato

¿Cuánto

#### Sightseeing

art gallery el museo ehl moo-seh-oh deh ahr-the de arte cathedral la catedral lah kah-teh-drahl church la iglesia lah ee-gleh-seeah lah bah-**see**la basílica lee-kah ehl hahr-**deen** garden el iardín library la biblioteca lah hee-blee-ohteh-kah el museo ehl moo-seh-oh museum

la oficina de tourist lah oh-fee-theeturismo nah deh tooinformation office rees-moh town hall el ayuntamiento ehl ah-yoon-tahmee-**ehn**-toh closed for cerrado por thehr-rah-doh

holidav vacaciones pohr bah-kahcee-**oh**-nehs la estación de lah ehs-tah-eehue etation autobuses ohn deh owtoh-

hon-sehs railway station la estación lah ehs-tah-theede trenes ohn deh trehnehs

#### Staying in a Hotel

Do you have ¿Tienen una habitación a vacant libre? room? double habitación

doble con cama de matrimonio

la llave

tee-eh-nehn oonah ah-bee-tahthee-ohn leebreh ah-bee-tah-thee-

ohn doh-bleh kohn **kah**-mah deh mah-treemoh-nee-oh lah **yah**-veh

room

bed

with double

Phrase Book

roh-sah-doh

toh

bee-noh teen-

red wine

meh-nehs-trah vegetable stew

N	u	m	b	e	rs

el vino tinto

la menestra

lah **kwehn**-tah

pohr fah-vohr

ree-ah-no/na

lah kahr-tah

dee-ah

bee-nohs

oo-nah koo-

chah-rah

yoo-noh

thoh

haked

still/

garlic

sugar

meat

onion

heer

pork

lamb

egg cured ham

sherry

chocolate

red sausage

rice

sparkling

ehl deh-sah-

meh-noo dehl

lah kahr-tah deh

oon koo-chee-yoh

oon teh-neh-dohr

lah koh-mee-dah/

ehl ahl-mwehr-

lah **theh**-nah

plah-toh

ehl kah-feh

ehl pree-mehr

soy beh-heh-tah-

kah-mah-**reh**-rah

kah-mah-reh-roh

cero	tileii-loll
uno	oo-noh
dos	dohs
tres	trehs
cuatro	kwa-troh
cinco	theen-koh
seis	says
siete	see-eh-the
ocho	oh-choh
nueve	nweh-veh
diez	dee- <b>ehth</b>
once	ohn-theh
doce	doh-theh
veinte	beh-een-the
veintiuno	beh-een-tee-oo-
	noh
veintidós	beh-een-tee-dohs
treinta	treh-een-tah
cuarenta	kwah- <b>rehn</b> -tah
cien	thee-ehn
ciento uno	thee-ehn-toh oo-
	noh
doscientos	dohs-thee-ehn-
	uno dos tres cuatro cinco seis siete ocho nueve diez once doce veinte veintiuno veintidós treinta cuarenta cien ciento uno

Time one minute

un minuto oon mee-nootoh one hour una hora oo-na oh-rah half an hour media hora meh-dee-a oh-Monday

lunes martes miércoles jueves viernes

loo-nehs mahr-tehs mee-ehr-koh-lehs hoo-weh-vehs bee-ehr-nehs sábado sah-bah-doh domingo doh-meen-goh

tohs

**Eating Out** The hill

La cuenta please por favor I am a Soy vegetariano/a vegetarian waitress/ camarera/ camarero waiter la carta menu fixed-price menú del día wine list la carta de vinos

knife un cuchillo fork un tenedor una cuchara spoon breakfast el desavuno

la comida/ lunch el almuerzo dinner la cena el segundo main course plato coffee el café

rare poco hecho poh-koh eh-choh medium medio hecho meh-dee-oh eh-choh well done muy hecho mwee eh-choh

Menu Decoder ahl **ohr**-noh al horno asado

ah-sah-doh roast el aceite ah-thee-eh-teh oil las aceitunas ah-theh-toonahs el agua mineral ah-gwa mineral water

mee-neh-rahl sin gas/con gas seen gas/ kohn gas el ajo ah-hoh

el arroz ahr-rohth el azúcar ah-thoo-kahr la carne kahr-neh la cebolla theh-boh-yah thehr-**beh**-thah la cerveza el cerdo therh-doh el chocolate choh-koh-lahteh el chorizo choh-ree-thoh

el fiambre fee-ahm-breh cold meat frito free-toh fried la fruta froo-tah fruit los frutos secos froo-tohs nuts seh-kohs las gambas gahm-bahs prawns ice cream

kohr-**deh**-roh

el cordero

el helado eh-lah-doh el huevo oo-**eh**-voh el jamón serrano hah-mohn sehr-rah-noh el jerez heh-rehz

lahn-**gohs**-tah la langosta lobster la leche leh-cheh el limón lee-mohn lemon la limonada lee-moh-**nah**lemonade

la mantequilla mahn-teh-kee- butter yah la manzana mahn-thah-nah apple los mariscos mah-rees-kohs seafood

> Note: In Puerto Rican the "s" and "d" at the end of words is often not pronounced. So, muchas gracias (thank you) is "mucha gracia".

Tuesday

Wednesday

Thursday

Saturday

Sunday

Friday



### X

Puerto Rico: Sele		d Town Inde
Aceitunas	C2 E4	La Guancha
Adjuntas	E4	La Parguera
Aguada	B2	La Playa
Aguadilla	B2	Lajas
Aguas Buenas	K3	Lamboglia
Aibonito	H4	Lares
Añasco	B3 E2	Las Marías
Arecibo		Las Piedras
Arroyo Bajadero	K6 E2	Levittown Loíza Aldea
Bajandas	M4	Los Llanos
Barceloneta	F2	Luquillo
Barranquitas	H4	Luyando
Bartolo	M2	Manatí
Bayamón	K2	Maricao
Blue Beach	Q5	Martorell
Boquerón	B5	Maunabo
Buena Vistas	M4	Mayagüez
Cabo Rojo	B5	Moca
Caguas	L3	Morovis
Campanilla	J2	Mucarabones
Camuy	D1	Naguabo
Candelaria	J2	Naranjito
Canovanas	L2	Olimpo
Carolina Castañer	L2 D4	Orocovis
Castañer	J4	Palmas del Mar Palmer
Cayey Ceiba	N3	Palomas
Central Aguirre	J6	Pastos
Ciales	G3	Patillas
Cidra	J4	Peñuelas
Coamo	H5	Piedra Gorda
Coco	J5	Playa Barrero
Comunas	M5	Playa Crash Boat
Condado	K2	Playa de Guayanes
Corcovado	E2	Playa de Naguabo
	НЗ	Playa Flamenco
Coto Laurel	F5	Playa Guajataca
Coto Norte	G2	Playa la Selva
Culebra	R3	Playa Los Tubos
Daguao	N4	Playa Lucia
Dewey	Q3 H2	Playa Montones Playa Piñones
Dorado El Combate	B5	Playa Pillones
El Mango	M3	Playa Soldado Playa Vacía Talega
El Negro	M5	Ponce
El Ojo	G5	Puerta del Rey
Esperanza	P5	Punta Santiago
Fajardo	N3	Quebradillas
Florida	F2	Rafael Hernández
Green Beach	N4	Ramos
Guánica	D5	Rincón
Guavate	J4	Río Blanco
Guayabal	G5	Río Grande
Guayama	K2	Río Piedras
Guayanilla	E5	Rosa Sánchez
Guaynabo	J6	Sabana Grande
Gurabo	L3	Sabana Seca
Hatillo	D1	Salinas
Hato Arriba	C2 K2	San Germán
Hato Rey	K2	San Isidro
Hormigueros	B4 M4	San Juan
Humacao Imbéry	F2	San Lorenzo San Sebastián
Indios	F5	Santa Domingo
Isabel Segunda	P4	Santa Isabel
Isabela	C1	Santurce
Isla Caia de Muertos	C1 F6	Stella
Isla Caja de Muertos Isla Desecheo	A4	Suárez
Isla Magüeyes	C6	Toa Alta
Isla Mona	A4	Trujillo Alto
Isla Verde	K2	Utuado
Jauca	H6	Vázquez
Javuva	F4	Vega Alta
Jobos	J6	Vega Baja
Joyuda	B4	Vieques
Juana Díaz	G5	Villalba
Juncal	D3 L3	Yabucoa Yauco
Juncos	L3	Yauco

# San Juan: Selected

F6 C5	Street Index					
85515334422567286715542354755545554555455545557555555555555	Antonia Quiñones, Plaza Armas, Plaza Ashford, Avenida Bajada Matadera, Calle Baldorioty de Castro, Avenida Bajada Matadera, Calle Baldorioty de Castro, Avenida Ballajá, Plaza de Beneficencia, Clale Beneficencia, Plaza de la Campo del Morro, Calle Candina, Avenida Caribe, Calle Cervantes, Avenida Caribe, Calle Comdado, Avenida Constitucion, Avenida de la Covadonga, Calle Cristo, Calle del Cruz, Calle Dársena, Plaza de la Delcasse, Avenida El Negro, Plaza Estrella, Calle Hostos, Plaza del Inmigrante, Plaza del Isabel II, Calle Hostos, Plaza del Isabel II, Calle Losa Monjas, Calle Luchetti, Calle Luchetti, Calle Luchetti, Calle Lusa, Calle Lusa, Calle Luna, Calle Martiomo, Calle Martiomo, Calle Martiomo, Calle Martiomo, Calle Morro, Calle Morro, Calle Morro, Calle Morro, Calle Dorce de León, Avenida Pincesa, Paseo del Muñoz Rivera, Avenida Pincesa, Paseo del Morro, Calle Parque, Calle Gel Morro, Calle Parque, Calle Gel Parque, Calle Gel Porone de León, Avenida Pincesa, Paseo de la Quinto Centenario, Plaza del Rafael Cordero, Calle Recinto Sur, Calle San José, Plaza San Sabastian, Calle San José, Plaza San Sabastian, Calle San José, Calle San José, Calle San José, Calle San José, Calle San Sabastian, Calle Tanca, Calle Tanca, Calle Tanca, Calle Tanca, Calle San José, Calle San Sabastian, Calle Tanca,	\(\text{W2}\) \(\text{W2}\) \(\text{W2}\) \(\text{W2}\) \(\text{W3}\) \(\text{W2}\) \(\text{W6}\) \(\text{W2}\) \(\text{W6}\) \(\text{W2}\) \(\text{W6}\) \(\text{W2}\) \(\text{W2}\) \(\text{W2}\) \(\text{V2}\) \(				